

# Hazardous Materials

### Introduction

Baker conducted a Phase I Environmental Screening and records review to identify permitted and nonregulated hazardous waste sites in the vicinity of the Project limit, including: a commercially prepared database of state and federal lists of sites with potential hazardous materials concerns, review of historic topographic maps and aerial photographs, and interviews with knowledgeable local environmental and/or fire department individuals. Hazardous waste sites were identified and evaluated based on current, historic, and adjacent land use.

Potential environmental concerns included: underground storage tanks (USTs), leaking USTs (LUSTs), transformers, asbestos containing materials (ACM), landfills, drums, on-site trash dumping, surface staining, stressed vegetation, oil sheens, odors, and on-site uses (commercial, industrial, agricultural) that could release hazardous materials into the soil and/or groundwater. Known and potential hazardous waste sites in the Study Area and proximity to Alternatives 1 and 5 were estimated, and recommendations for sampling and analysis of constituents of concern were included (as appropriate).

Hazardous waste sites are regulated by the Resource Conservation and Recovery Act (RCRA) and the Comprehensive Environmental Response Compensation and Liability Act (CERCLA). The locations of permitted and non-regulated hazardous waste sites have been identified. Known or potential hazardous waste sites are identified and located on a map showing their relationship to the Jefferson Road (WV601) Corridor Improvement Project Alternatives (Figure 1).

Government databases used for identification of potential sites include, but were not limited to, the following:

- 1. **CERCLIS** (Comprehensive Environmental Response, Compensation and Liability Information System)—The USEPA CERCLA listing tracks sites that have come to the USEPA's attention as having potential for releasing hazardous substances into the environment. CERCLIS listings contain sites listed on the National Priorities List (NPL) as well as sites that have been proposed for possible inclusion.
- 2. **NPL** (National Priority List)—USEPA's NPL is a subset of the CERCLIS database. The NPL list includes sites designated under the Superfund Program.
- 3. **NFRAP** (USEPA Comprehensive Environmental Response, Compensation, and Liability Information System Archived Sites—No Further Remedial Action Planned)—Sites listed in this database are those for which, to the best of the USEPA's knowledge, assessment has been completed and no further remedial action is planned. These sites are considered no longer eligible for inclusion on the NPL.
- 4. **RCRIS** (USEPA Resource Conservation and Recovery Information System)—This database lists facilities that generate, transport, treat, store, and/or dispose of hazardous

### Hazardous Waste



waste materials and are required to provide information concerning their activities to state environmental agencies. RCRIS sites are divided into three categories: LQG (Large Quantity Generators), SQG (Small Quantity Generators), and TSD (Treatment, Storage or Disposal Facilities).

- 5. **CORRACTS** (USEPA RCRA Corrective Action Sites)—The USEPA CORRACTS database identifies hazardous waste handlers undertaking corrective action as directed by USEPA under RCRA.
- 6. **ERNS** (USEPA Emergency Response Notification System)—The USEPA ERNS serves to store information on releases of oil and hazardous substances into the environment. The USEPA National Response Center (NRC) is the origin of the data included in ERNS listings.
- 7. **State Sites** The West Virginia Department of Environmental Protection (WV DEP) list of all hazardous waste inventory sites as maintained by the Division of Water and Waste Management (DWWM).
- 8. **SWF/LF** (WV DEP Solid Waste Landfill List)—The WV DEP database listing of landfills and transfer stations as maintained by DWWM Landfill Section.
- 9. **UST** The WV DEP database listing of all registered Underground Storage Tanks (USTs) as maintained by the DWWM UST Section.
- 10. **LUST** The WV DEP database listing of all Leaking Underground Storage Tanks (LUSTs) as maintained by the DWWM LUST Section.
- 11. **COAL ASH** Coal Combustion Residues Surface Impoundments List as maintained by the WV DEP Division of Mining and Reclamation.

The EDR Report also lists a number of "orphan" sites that could not be analyzed due to missing or incorrect location information. Based on further review, it was found that the majority of these sites are not located within specified ASTM search distances from the Study Area.

### Potential Hazardous Waste Sites

Basic information regarding locations and types of hazardous waste sites were gathered within appropriate ASTM search distances from the Study Area boundary; forty-four sites were identified in the EDR report (attached). Given the narrow focus of the Alternatives under consideration, most of these sites were either outside of the Study Area and/or were unlikely to affect the Project.

Those sites within the Study Area are shown on Exhibit 4.5.1 and are listed on Table 1 including an individual site map ID number, name, address of each site (circa 2015), data sources (e.g., state and federal databases under which the sites are listed), and notes regarding the nature of the potential hazardous waste source(s), and distances from existing and proposed right-of-way (ROW).



In addition, two (2) sites of regional significance but outside of the Study Area have been included: the National Youth Science Foundation and the West Virginia Regional Technology Park that were both part of the extensive former Union Carbide facility that was located to the northeast of the Project.

There are thirteen (13) Hazardous Waste sites located within the Study Area and two (2) sites of concern outside of the Study Area: two (2) sites are located along WV 119 and include #1 Leisure World warehouse and #2 Mazzella Quarries; eight (8) sites are located along Jefferson Road and include #4 BP/7-Eleven, #5 City of South Charleston/Public Works Department, #6 Hertz Equipment Rental / former Rent-O-Let Inc., #7 former H & O Construction, #8 David Sai; Auto Sales / former Waco Scaffolding and Equipment, #11 West Virginia State Police – Headquarters / South Charleston Detachment, #12 former Superior Laundry and Dry Cleaning, and #13 a potential gas well/equipment building, and two (2) sites located along the Kanawha Turnpike: #9 Capital Mini Storage / former Sports Car Works #10 West Virginia State Police - Procurement Division. The last site (#3) is the access to Union Carbide Corp. Holz Coal Ash Impoundment to the northeast of the (3b) Jefferson Road / WV 119 intersection.



# **Table 1: Potential Hazardous Waste Sites**

Jefferson Road (WV601) Corridor Improvement Project Study Area					Dis	istance from:			
Map ID#	Facility Name	Facility ID(s)	Database	Facility Type	Street Address	Potential Hazardous Waste	Exist- ing ROW	Alt 1 ROW	Alt 5 ROW
Potential Hazardous Waste Sites within the Study Area									
1	Leisure World warehouse	Field Observation	Not applicable	Commercial	1636 Oakhurst Dr	Potential former garage (petroleum and solvents)	>500 ft	>500 ft	>500 ft
2	Mazzella Quarries Inc.	US MINES 1011243619	US mines ID 4600031	Mines: non- coal mining	KANAWHA (County), WV	Mine residues, petroleum (ASTs, drums, cylinders, fuel, used oil, and heavy equipment), solvents (garage)	>900 ft	>900 ft	>900 ft
3 a&b	Access to Union Carbide Corp. (3a) Holz Coal Ash Impoundment (3b)	WV COAL ASH S ]110324547	WV COAL ASH	Coal Ash Pond (Jefferson Rd access)	KANAWHA (County), WV	Coal ash, runoff/leachate	>1000 ft.	>1000 ft	>1000 ft
4	BP Gas Station and 7-Eleven #35929 Convenience Store	RCRA-CESQG: 1010339498 WV LUST/UST U003997029	RCRA- CESQG: WVLUST/ UST	Service Station	1111 Jefferson Rd Plaza	Petroleum (USTs, fuel dispensers); soil contamination	Inside/ adjacent	Inside/ adjacent	Inside/ adjacent
5	City of South Charleston and Public Works Department	RCRA-CESQG 1000840515 FINDS WVD98880067 8 LUST - Facility ID: 2-002240	RCRA- CESQG; FINDS LUST - Facility ID: 2-002240	Dept. of Works, Fire Dept., City of South Charleston offices	1101-03 Jefferson Rd	Petroleum (USTs, fuel dispensers, drums, cylinders, fuel, used oil, and heavy equipment), solvents (garage), and impacted groundwater.	Inside/ adjacent	Inside/ adjacent	Inside/ adjacent
6	Hertz Equipment Rental / former Rent-O-Let Inc.	RCRA NonGen / NLR: Non- Generator	RCRA NonGen / NLR: Non- Generator	Equipment Rental	1000 Kramer St / 7 Kramer St	Petroleum (ASTs, drums, cylinders, fuel, and heavy equipment), solvents (garage), staining in adjacent runoff	Adjacent	Adjacent	Adjacent
7	former H & O Construction	Not Applicable	Not Applicable	Construction	802 Jefferson Rd	Potential heavy equipment / construction debris (via aerial photos)	Inside	Inside	Inside
8	David Saul Auto Sales / former Waco Equipment/Scaf folding	NLR 1004802057	UST, RCRA NonGen / NLR and FINDS	Automotive dealer / former construction	940 Jefferson Rd	Petroleum (former UST, totes, used oil) solvents (garage)	Adjacent	Inside	Inside
9	Capital Mini Storage / former Sports Car Works	RCRA-CESQG: FINDS WVD98878297 5	RCRA- CESQG:	Auto Repair	WNW 4200 A Kanawha Turnpike	Petroleum (used oil) and solvents (garage)	> 800 ft	>200 ft	>800 ft



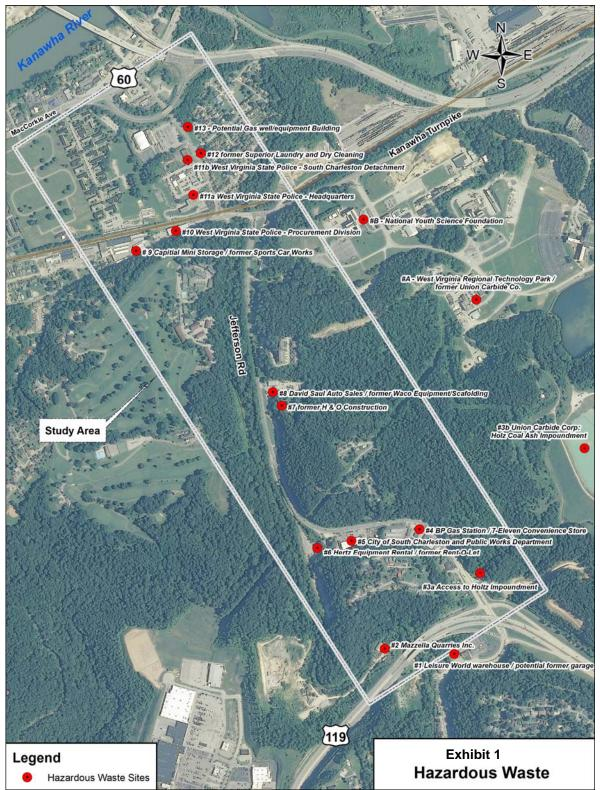
## Hazardous Waste

Jefferson Road (WV601) Corridor Improvement Project Study Area					Dis	stance from:			
Map ID#	Facility Name	Facility ID(s)	Database	Facility Type	Street Address	Potential Hazardous Waste	Exist- ing ROW	Alt 1 ROW	Alt 5 ROW
10	West Virginia State Police / Procurement Division	U003760804	UST	Government/ Police	4124 Kanawha Tpke	Former USTs	>300 ft	Adjacent	>300 ft
11 a&b	West Virginia State Police Headquarters (11a) / South Charleston Detachment (11b)	UST U003760798, NonGen / NLR 1000460374 WVD98877675 3	UST, RCRA NonGen / NLR, WVD	Government/ Police	711 Jefferson Rd N/A	Petroleum (former USTs, AST, used oil, and heavy equipment), solvents (garage)	Adjacent	Adjacent	Adjacent
12	former Superior Laundry and Dry Cleaning	Not Applicable	Not Applicable	Commercial	702 1/2 Jefferson Rd.	Solvents (1963 City Directory listing)	Adjacent	Inside	Inside
13	Potential Gas well/Equipment Building	Field Observation	Not Applicable	Utility	Northwest corner of intersection of Park Rd and Liberty St	Potential gas well/meter/equipment shed	Adjacent	Inside	Inside
		P	roperties of	Concern Ad	jacent to the	e Study Area			
A	West Virginia Regional Technology Park / former Union Carbide Co.	WVD98055482 8, 1015737416, and numerous historic listings, historic aerial photographs	RCRA-TSDF, CERC-NFRA, RCRA SQG, NY Manifest	Commercial / former industrial	35 <sup>th</sup> Street and 3 <sup>rd</sup> Avenue	Coal Ash Impoundments (runoff/leachate) various chemical usage, petroleum, solvents, and metals.	>1.000 ft	>1.000 ft	>1.000 ft
В	National Youth Science Foundation	RCRA-CESQG 1014962547	RCRA- CESQG	Environmenta I Laboratory	1740 Union Carbide Dr	Part of former Union Carbide facility, storage totes, NPDES discharge points	>800 ft	> 800 ft	>500 ft



### Hazardous Waste

Exhibit 1: Potential Hazardous Waste Sites within the Jefferson Road (WV601) Corridor Improvement Project Area





### Screening of Potential Hazardous Waste Sites

Of the forty-four sites identified in the EDR report (attached), most were excluded from further evaluation based upon their distance from the Project alternatives, and nature of their listing. The remaining thirteen (13) potential hazardous wastes sites within the Study Area and two (2) properties of concern adjacent to the Study Area were ranked based upon the potential to encounter hazardous material during Project implementation:

- Low Risk: A site is classified as posing a Low Risk if, based on available information, there is no reason to believe that the site had any involvement with regulated substances of significant quantity in current or former land uses.
- **Moderate Risk**: After a review of available information, a site is classified as posing Moderate Risk when there is a potential for soil or water contamination or other environmental hazard; however, the hazard was not verified by testing. The site could also have: a long history of industrial or commercial use; a Comprehensive Environmental Response, Compensation and Liability Information System (CERCLIS) evaluation; or a LUST incident may be present on or adjoining the site.
- **High Risk**: A High Risk is based on the presence of potentially hazardous compounds, as detected by testing or the presence of: an active LUST; a history of numerous and/or significant spills reported on the subject property; or high risk land uses to include: unregulated municipal or private dumps and landfills, waste segregation sites, waste piles, treatment plants, photo/printing/paint/plating/battery shops, automotive bone yards, metals and paper processing plants, mining/agricultural/medical supply facilities, service stations, and dry cleaning and other cleaning operations.

Based upon an evaluation of the materials and sources of concern on these sites and their distances from the Alternative limits, six (6) sites had a "Low to Moderate" or "Moderate" potential to encounter hazardous material, and two (2) sites had a "High" potential to encounter hazardous material.

In addition, based upon their potential to impact the Project design or implementation, one (1) site was determined to warrant a "worker caution – potential for additional health and safety measures," two (2) sites had a "design caution – potential for additional utility coordination requirements," and three (3) Project-wide "bid/specifications item/caution – potential for additional line-items" were identified.

Table 2 presents these conclusions.



Map ID#	Facility Name	Street Address	Potential Hazardous Waste			Distance from Alternative	Hazardous Potential
D	roperties of Concern	in the Study	Area – Jefferson Rd		1 ROW (ft)		st Virginia
3 a&b	Access to Union Carbide Corp. (3a) Holz Coal Ash Impoundment (3b)	Kanawha (County), WV	Coal ash, runoff/leachate	>1000 ft.	>1000 ft.	>1000 ft.	Worker Caution
4	BP Gas Station and 7- Eleven #35929 Convenience Store	1111 Jefferson Rd Plaza, South Charleston	Petroleum (USTs, fuel dispensers); soil contamination	Inside/ adjacent	Inside/ adjacent	Inside/ adjacent	High
5	City of South Charleston and Public Works Department	1101-03 Jefferson Rd., South Charleston	Petroleum (USTs, fuel dispensers, drums, cylinders, fuel, used oil, and heavy equipment), solvents (garage), and impacted groundwater.	Inside/ adjacent	Inside/ adjacent	Inside/ adjacent	High
6	Hertz Equipment Rental / former Rent- O-Let Inc.	1000 Kramer St. (7 Kramer St.), South Charleston /	Petroleum (ASTs, drums, cylinders, fuel, and heavy equipment), solvents (garage), staining in adjacent runoff	Adjacent	Adjacent	Adjacent	Low to Moderate
7	former H & O Construction	802 Jefferson Rd.	Potential heavy equipment / construction debris (via aerial photos)	Inside	Inside	Inside	Moderate
8	David Saul Auto Sales / former Waco Equipment/Scaffolding	South	Petroleum (former UST, totes, used oil) solvents (garage)	Adjacent	Inside	Inside	Moderate
10	West Virginia State Police - Procurement Division	4124 Kanawha Tpke South Charleston, WV 25309	Former USTs	>300	Adjacent	>300	Low to Moderate
11 a&b	West Virginia State Police Headquarters (11a) / South Charleston Detachment (11b)	711 Jefferson Rd N/A South Charleston, WV	Petroleum (former USTs, AST, used oil, and heavy equipment), solvents (garage)	Adjacent	Adjacent	Adjacent	Moderate
12	former Superior Laundry and Dry Cleaning	702 1/2 Jefferson Rd.	Solvents (1963 City Directory listing)	Adjacent	Inside	Inside	Moderate



Т	Table 2: Hazardous Waste Sites – Properties of Concern						
Map ID#	Facility Name	Street Address	Potential Hazardous Waste		from Alternative	Distance from Alternative 5 ROW (ft)	Hazardous Potential
13	Potential Gas well/Equipment Building	Northwest corner of intersection of Park Rd. and Liberty St.	Potential gas well/meter/equipment shed	Adjacent	Inside	Inside	Design Caution
#A & B	Potential Gas well/Equipment Building	Northwest corner of intersection of Park Rd. and Liberty St.	Potential gas well/meter/equipment shed	Adjacent	Inside	Inside	Design Caution
Project-Wide		Pole- mounted transformers	PCBs	Adjacent and inside	Adjacent and inside	Adjacent and inside	Bid/ Specifications Item/Caution
Project-Wide		Building demolition	Asbestos and/or, lead paint containing building materials	Adjacent and inside	Adjacent and inside	Adjacent and inside	Bid/ Specifications Item/Caution
Project-Wilde		Building demolition	Unknown UST locations	Adjacent and inside	Adjacent and inside	Adjacent and inside	Bid/ Specifications Item/Caution

### Conclusions

Prior to ROW acquisition, the risks associated with construction in any of these sites should be reevaluated as part of a complete Phase I Environmental Site Assessment (Phase I ESA; via ASTM E-1527-13) for properties within the ROW. For sites with a High potential to encounter hazardous waste and/or sites identified during Phase I ESAs, subsequent sampling as part of Phase II ESAs may be applicable.

Following completion of Phase I and/or Phase II ESAs, the final design may be modified to avoid the contaminated material by either adjusting the proposed construction work to avoid the contaminated areas (when practical), or to manage and/or dispose of contaminated materials in accordance with the applicable federal and state regulations.

The Project may require the demolition of a number of buildings. There is a possibility that these structures might include asbestos-containing materials (ACM), heating oil tanks, and/or lead based paint. Surveys of all buildings to be demolished would be conducted in accordance with local, state and federal regulations prior to demolition. This evaluation makes no conclusions regarding the current potential for ACM, lead-based paint, heating oil tanks, or radon in the individual property structures.

### WVDOT Jefferson Road Study

WVDOT Jefferson Road Study Charleston, WV 25303

Inquiry Number: 4252288.1s April 02, 2015

# The EDR Radius Map<sup>™</sup> Report with GeoCheck®



6 Armstrong Road, 4th floor Shelton, CT 06484 Toll Free: 800.352.0050 www.edrnet.com

### TABLE OF CONTENTS

### SECTION

### PAGE

Executive Summary	ES1
Overview Map	2
Detail Map	3
Map Findings Summary	4
Map Findings	7
Orphan Summary	111
Government Records Searched/Data Currency Tracking	GR-1

### **GEOCHECK ADDENDUM**

Physical Setting Source Addendum	A-1
Physical Setting Source Summary	A-2
Physical Setting SSURGO Soil Map	A-5
Physical Setting Source Map	A-16
Physical Setting Source Map Findings	A-18
Physical Setting Source Records Searched	PSGR-1

*Thank you for your business.* Please contact EDR at 1-800-352-0050 with any questions or comments.

#### **Disclaimer - Copyright and Trademark Notice**

This Report contains certain information obtained from a variety of public and other sources reasonably available to Environmental Data Resources, Inc. It cannot be concluded from this Report that coverage information for the target and surrounding properties does not exist from other sources. NO WARRANTY EXPRESSED OR IMPLIED, IS MADE WHATSOEVER IN CONNECTION WITH THIS REPORT. ENVIRONMENTAL DATA RESOURCES, INC. SPECIFICALLY DISCLAIMS THE MAKING OF ANY SUCH WARRANTIES, INCLUDING WITHOUT LIMITATION, MERCHANTABILITY OR FITNESS FOR A PARTICULAR USE OR PURPOSE. ALL RISK IS ASSUMED BY THE USER. IN NO EVENT SHALL ENVIRONMENTAL DATA RESOURCES, INC. BE LIABLE TO ANYONE, WHETHER ARISING OUT OF ERRORS OR OMISSIONS, NEGLIGENCE, ACCIDENT OR ANY OTHER CAUSE, FOR ANY LOSS OF DAMAGE, INCLUDING, WITHOUT LIMITATION, SPECIAL, INCIDENTAL, CONSEQUENTIAL, OR EXEMPLARY DAMAGES. ANY LIABILITY ON THE PART OF ENVIRONMENTAL DATA RESOURCES, INC. IS STRICTLY LIMITED TO A REFUND OF THE AMOUNT PAID FOR THIS REPORT. Purchaser accepts this Report "AS IS". Any analyses, estimates, ratings, environmental risk levels or risk codes provided in this Report are provided for illustrative purposes only, and are not intended to provide, nor should they be interpreted as providing any facts regarding, or prediction or forecast of, any environmental risk for any property. Only a Phase I Environmental St Assessment performed by an environmental professional can provide information regarding the environmental risk for any property. Additionally, the information provided in this Report is not to be construed as legal advice.

Copyright 2015 by Environmental Data Resources, Inc. All rights reserved. Reproduction in any media or format, in whole or in part, of any report or map of Environmental Data Resources, Inc., or its affiliates, is prohibited without prior written permission.

EDR and its logos (including Sanborn and Sanborn Map) are trademarks of Environmental Data Resources, Inc. or its affiliates. All other trademarks used herein are the property of their respective owners.

A search of available environmental records was conducted by Environmental Data Resources, Inc (EDR). The report was designed to assist parties seeking to meet the search requirements of EPA's Standards and Practices for All Appropriate Inquiries (40 CFR Part 312), the ASTM Standard Practice for Environmental Site Assessments (E 1527-13) or custom requirements developed for the evaluation of environmental risk associated with a parcel of real estate.

### TARGET PROPERTY INFORMATION

### ADDRESS

WVDOT JEFFERSON ROAD STUDY KANAWHA County, WV 25303

### COORDINATES

Latitude (North):	38.3496000 - 38° 20' 58.56"
Longitude (West):	81.7109000 - 81° 42' 39.24"
Universal Tranverse Mercator:	Zone 17
UTM X (Meters):	437880.4
UTM Y (Meters):	4244637.5
Elevation:	674 ft. above sea level

#### USGS TOPOGRAPHIC MAP ASSOCIATED WITH TARGET PROPERTY

Target Property Map:	38081-C6 CHARLESTON WEST, WV
Most Recent Revision:	1996

### **AERIAL PHOTOGRAPHY IN THIS REPORT**

Portions of Photo from: Source: 20110812, 20110714 USDA

#### TARGET PROPERTY SEARCH RESULTS

The target property was not listed in any of the databases searched by EDR.

### DATABASES WITH NO MAPPED SITES

No mapped sites were found in EDR's search of available ("reasonably ascertainable ") government records either on the target property or within the search radius around the target property for the following databases:

#### STANDARD ENVIRONMENTAL RECORDS

### Federal NPL site list

NPL..... National Priority List

Proposed NPL\_\_\_\_\_ Proposed National Priority List Sites NPL LIENS\_\_\_\_\_ Federal Superfund Liens

### Federal Delisted NPL site list

Delisted NPL..... National Priority List Deletions

### Federal CERCLIS list

### Federal RCRA generators list

RCRA-LQG\_\_\_\_\_RCRA - Large Quantity Generators RCRA-SQG\_\_\_\_\_RCRA - Small Quantity Generators

### Federal institutional controls / engineering controls registries

US ENG CONTROLS	Engineering Controls Sites List
	Sites with Institutional Controls
LUCIS	Land Use Control Information System

### Federal ERNS list

ERNS..... Emergency Response Notification System

### State- and tribal - equivalent CERCLIS

WV SHWS\_\_\_\_\_\_ This state does not maintain a SHWS list. See the Federal CERCLIS list and Federal NPL list.

### State and tribal landfill and/or solid waste disposal site lists

WV SWF/LF.....List of M.S.W. Landfills/Transfer Station Listing WV LCP.....Landfill Closure Program

### State and tribal leaking storage tank lists

INDIAN LUST..... Leaking Underground Storage Tanks on Indian Land

### State and tribal registered storage tank lists

INDIAN UST...... Underground Storage Tanks on Indian Land FEMA UST...... Underground Storage Tank Listing

### State and tribal voluntary cleanup sites

INDIAN VCP..... Voluntary Cleanup Priority Listing

### State and tribal Brownfields sites

WV BROWNFIELDS..... Brownfields Sites Listing

### ADDITIONAL ENVIRONMENTAL RECORDS

### Local Brownfield lists

US BROWNFIELDS\_\_\_\_\_ A Listing of Brownfields Sites

### Local Lists of Landfill / Solid Waste Disposal Sites

DEBRIS REGION 9	Torres Martinez Reservation Illegal Dump Site Locations
ODI	Open Dump Inventory
INDIAN ODI	Report on the Status of Open Dumps on Indian Lands

### Local Lists of Hazardous waste / Contaminated Sites

US CDL	Clandestine Drug Labs
WV CDL	
	National Clandestine Laboratory Register

### Local Land Records

LIENS 2\_\_\_\_\_ CERCLA Lien Information

### Records of Emergency Release Reports

HMIRS\_\_\_\_\_ Hazardous Materials Information Reporting System WV SPILLS\_\_\_\_\_ Spills Listing

### Other Ascertainable Records

DOT OPS	Incident and Accident Data
	Department of Defense Sites
FUDS	Formerly Used Defense Sites
CONSENT	Superfund (CERCLA) Consent Decrees
ROD	
UMTRA	Uranium Mill Tailings Sites
TRIS	. Toxic Chemical Release Inventory System
	Toxic Substances Control Act
FTTS	FIFRA/ TSCA Tracking System - FIFRA (Federal Insecticide, Fungicide, & Rodenticide
	Act)/TSCA (Toxic Substances Control Act)
	- FIFRA/TSCA Tracking System Administrative Case Listing
SSTS	Section 7 Tracking Systems
ICIS	Integrated Compliance Information System
PADS	PCB Activity Database System
	Material Licensing Tracking System
RADINFO	Radiation Information Database
RMP	. Risk Management Plans
WV UIC	Underground Injection Wells
	Listing of Drycleaner Locations
WV NPDES	Wastewater Discharge Permits Listing
WV AIRS	Permitted Facility and Emissions Listing
INDIAN RESERV	
SCRD DRYCLEANERS	. State Coalition for Remediation of Drycleaners Listing
PCB TRANSFORMER	PCB Transformer Registration Database
	Coal Combustion Residues Surface Impoundments List
	Aerometric Information Retrieval System Facility Subsystem
	Financial Assurance Information
EPA WATCH LIST	
COAL ASH DOE	. Steam-Electric Plant Operation Data
PRP	Potentially Responsible Parties
LEAD SMELTERS	Lead Smelter Sites

### EDR HIGH RISK HISTORICAL RECORDS

### **EDR Exclusive Records**

EDR MGP..... EDR Proprietary Manufactured Gas Plants

### EDR RECOVERED GOVERNMENT ARCHIVES

### **Exclusive Recovered Govt. Archives**

WV RGA LUST...... Recovered Government Archive Leaking Underground Storage Tank WV RGA LF..... Recovered Government Archive Solid Waste Facilities List

### SURROUNDING SITES: SEARCH RESULTS

Surrounding sites were identified in the following databases.

Elevations have been determined from the USGS Digital Elevation Model and should be evaluated on a relative (not an absolute) basis. Relative elevation information between sites of close proximity should be field verified. Sites with an elevation equal to or higher than the target property have been differentiated below from sites with an elevation lower than the target property.

Page numbers and map identification numbers refer to the EDR Radius Map report where detailed data on individual sites can be reviewed.

Sites listed in *bold italics* are in multiple databases.

Unmappable (orphan) sites are not considered in the foregoing analysis.

### STANDARD ENVIRONMENTAL RECORDS

### Federal CERCLIS NFRAP site List

CERC-NFRAP: Archived sites are sites that have been removed and archived from the inventory of CERCLIS sites. Archived status indicates that, to the best of EPA's knowledge, assessment at a site has been completed and that EPA has determined no further steps will be taken to list this site on the National Priorities List (NPL), unless information indicates this decision was not appropriate or other considerations require a recommendation for listing at a later time. This decision does not necessarily mean that there is no hazard associated with a given site; it only means that, based upon available information, the location is not judged to be a potential NPL site.

A review of the CERC-NFRAP list, as provided by EDR, and dated 10/25/2013 has revealed that there is 1 CERC-NFRAP site within approximately 0.5 miles of the target property.

Lower Elevation	Address	Direction / Distance	Map ID	Page
FMC CORP - HYDROGEN PEROXIDE D	3200 MACCORKLE AVE	NNE 1/4 - 1/2 (0.442 mi.)	H43	93

### Federal RCRA CORRACTS facilities list

CORRACTS: CORRACTS is a list of handlers with RCRA Corrective Action Activity. This report shows which nationally-defined corrective action core events have occurred for every handler that has had corrective action activity.

A review of the CORRACTS list, as provided by EDR, and dated 12/09/2014 has revealed that there is 1 CORRACTS site within approximately 1 mile of the target property.

Lower Elevation	Address	Direction / Distance	Map ID	Page
FMC CORP - HYDROGEN PEROXIDE D	3200 MACCORKLE AVE	NNE 1/4 - 1/2 (0.442 mi.)	H43	93

### Federal RCRA non-CORRACTS TSD facilities list

RCRA-TSDF: RCRAInfo is EPA's comprehensive information system, providing access to data supporting the Resource Conservation and Recovery Act (RCRA) of 1976 and the Hazardous and Solid Waste Amendments (HSWA) of 1984. The database includes selective information on sites which generate, transport, store, treat and/or dispose of hazardous waste as defined by the Resource Conservation and Recovery Act (RCRA). Transporters are individuals or entities that move hazardous waste from the generator offsite to a facility that can recycle, treat, store, or dispose of the waste. TSDFs treat, store, or dispose of the waste.

A review of the RCRA-TSDF list, as provided by EDR, and dated 12/09/2014 has revealed that there is 1 RCRA-TSDF site within approximately 0.5 miles of the target property.

Lower Elevation	Address	Direction / Distance	Map ID	Page
FMC CORP - HYDROGEN PEROXIDE D	3200 MACCORKLE AVE	NNE 1/4 - 1/2 (0.442 mi.)	H43	93

### Federal RCRA generators list

RCRA-CESQG: RCRAInfo is EPA's comprehensive information system, providing access to data supporting the Resource Conservation and Recovery Act (RCRA) of 1976 and the Hazardous and Solid Waste Amendments (HSWA) of 1984. The database includes selective information on sites which generate, transport, store, treat and/or dispose of hazardous waste as defined by the Resource Conservation and Recovery Act (RCRA). Conditionally exempt small quantity generators (CESQGs) generate less than 100 kg of hazardous waste, or less than 1 kg of acutely hazardous waste per month.

A review of the RCRA-CESQG list, as provided by EDR, and dated 12/09/2014 has revealed that there are 5 RCRA-CESQG sites within approximately 0.25 miles of the target property.

Lower Elevation	Address	Direction / Distance	Map ID	Page
7-ELEVEN #35932	4050 WASHINGTON STREET,	0 - 1/8 (0.000 mi.)	A2	17
7-ELEVEN #35929	1111 JEFFERSON RD	0 - 1/8 (0.000 mi.)	D9	27
SOUTH CHARLESTON, CITY OF	1101 JEFFERSON RD	0 - 1/8 (0.000 mi.)	D14	44
SPORTS CAR WORKS	4200 A KANAWHA TURNPIKE	E WNW 1/8 - 1/4 (0.151 mi.)	F24	63
GREATER CHARLESTON DIALYSIS	24 MACCORKLE AVE SW	NNW 1/8 - 1/4 (0.209 mi.)	G32	73

### State and tribal leaking storage tank lists

WV LUST: The Leaking Underground Storage Tank Incident Reports contain an inventory of reported leaking underground storage tank incidents. The data come from the Department of Commerce, Labor & Environmental Resources' Leaking Underground Storage Tanks database.

A review of the WV LUST list, as provided by EDR, and dated 02/24/2015 has revealed that there are 6 WV LUST sites within approximately 0.5 miles of the target property.

Lower Elevation	Address	Direction / Distance	Map ID	Page
7-ELEVEN 35932	4050 WASHINGTON ST W	0 - 1/8 (0.000 mi.)	A1	7
PUBLIC WORKS STREET DEPARTMENT	1101-03 JEFFERSON RD	0 - 1/8 (0.000 mi.)	D10	29
7-ELEVEN 35929	1111 JEFFERSON RD PLAZA	0 - 1/8 (0.000 mi.)	12	30
UNKNOWN - TO BE GO-MART	630 MACCORKLE AVE	NNW 0 - 1/8 (0.003 mi.)	15	48
JOE RUBIN & SONS	4234 KANAWHA TPKE SW	NW 1/8 - 1/4 (0.131 mi.)	22	61
CAMC-MEMORIAL DIVISION	3200 MACCORKLE AVE S E	NNE 1/4 - 1/2 (0.442 mi.)	H41	84

### State and tribal registered storage tank lists

WV UST: The Underground Storage Tank database contains registered USTs. USTs are regulated under Subtitle I of the Resource Conservation and Recovery Act (RCRA). The data come from the Department of Commerce, Labor & Environmental Resources.

A review of the WV UST list, as provided by EDR, and dated 02/12/2015 has revealed that there are 10 WV UST sites within approximately 0.25 miles of the target property.

Lower Elevation	Address	Direction / Distance	Map ID	Page
7-ELEVEN 35932	4050 WASHINGTON ST W	0 - 1/8 (0.000 mi.)	A1	7
WACO EQUIPMENT CO	940 JEFFERSON RD	0 - 1/8 (0.000 mi.)	B3	18
PROCUREMENT DIV - STATE POLICE	4124 KANAWHA TPKE	0 - 1/8 (0.000 mi.)	C6	23
CO B HEADQUARTERS SO CHAS ST P	711 JEFFERSON RD	0 - 1/8 (0.000 mi.)	A8	27
7-ELEVEN 35929	1111 JEFFERSON RD PLAZA	0 - 1/8 (0.000 mi.)	12	30
UNKNOWN - TO BE GO-MART	630 MACCORKLE AVE	NNW 0 - 1/8 (0.003 mi.)	15	48
JOE RUBIN & SONS	4234 KANAWHA TPKE SW	NW 1/8 - 1/4 (0.131 mi.)	22	61
SOUTH CHARLESTON BUS TERMINAL	KANAWHA TPK & SPRING HI	WNW 1/8 - 1/4 (0.169 mi.)	F29	70
SA STATION 5222	4TH AVE & MACCORKLE AVE	NNW 1/8 - 1/4 (0.170 mi.)	G31	72
DOCTORS HOSPITAL	30 MACCORKLE AVE SW	NNW 1/8 - 1/4 (0.221 mi.)	G37	76

### State and tribal institutional control / engineering control registries

WV INST CONTROL: Sites that have institutional controls in place.

A review of the WV INST CONTROL list, as provided by EDR, and dated 02/01/2015 has revealed that there is 1 WV INST CONTROL site within approximately 0.5 miles of the target property.

Lower Elevation	Address	Direction / Distance	Map ID	Page
B&C EXXON #2-6327 - CHARLESTON	1514 OAKHURST RD.	SSE 1/4 - 1/2 (0.276 mi.)	39	78

### State and tribal voluntary cleanup sites

WV VCP: Sites involved in the Voluntary Remediation Program.

A review of the WV VCP list, as provided by EDR, and dated 02/01/2015 has revealed that there are 3 WV VCP sites within approximately 0.5 miles of the target property.

Lower Elevation	Address	Direction / Distance	Map ID	Page
CHEVRON ONE STOP 113 (#163517) <b>B&amp;C EXXON #2-6327 - CHARLESTON</b>	4132 MACCORKLE AVE. SW 1514 OAKHURST RD.	NW 0 - 1/8 (0.059 mi.) <b>SSE 1/4 - 1/2 (0.276 mi.)</b>	E19 <b>39</b>	51 <b>78</b>
FMC - PEROXIDE PLANT	3200 MACCORKLE AVE.	NNE 1/4 - 1/2 (0.442 mi.)	H42	90

### ADDITIONAL ENVIRONMENTAL RECORDS

#### Other Ascertainable Records

RCRA NonGen / NLR: RCRAInfo is EPA's comprehensive information system, providing access to data supporting the Resource Conservation and Recovery Act (RCRA) of 1976 and the Hazardous and Solid Waste Amendments (HSWA) of 1984. The database includes selective information on sites which generate, transport, store, treat and/or dispose of hazardous waste as defined by the Resource Conservation and Recovery Act (RCRA). Non-Generators do not presently generate hazardous waste.

A review of the RCRA NonGen / NLR list, as provided by EDR, and dated 12/09/2014 has revealed that there are 11 RCRA NonGen / NLR sites within approximately 0.25 miles of the target property.

Equal/Higher Elevation	Address	Direction / Distance	Map ID	Page
ALS ENVIRONMENTAL	1740 UNION CARBIDE DR	NNE 0 - 1/8 (0.118 mi.)	21	60
Lower Elevation	Address	Direction / Distance	Map ID	Page
WACO SCAFFOLDING AND EQUIPMENT	940 JEFFERSON RD	0 - 1/8 (0.000 mi.)	B4	19
MAACO AUTO PAINT	4126 KANAWHA TPK	0 - 1/8 (0.000 mi.)	C5	21
WEST VIRGINIA STATE POLICE	711 JEFFERSON RD	0 - 1/8 (0.000 mi.)	A7	23
HERTZ EQUIPMENT RENTAL	1000 KRAMER ST	0 - 1/8 (0.000 mi.)	D11	29
RENT-O-LET INC	7 KRAMER RD	0 - 1/8 (0.000 mi.)	D13	43
AAMCO TRANSMISSION	4102 MACCORKLE AVE	NW 0 - 1/8 (0.056 mi.)	E16	49
MILLER, RAY OF WV	4234 KANAWHA TURNPIKE	WNW 1/8 - 1/4 (0.165 mi.)	F26	67
RUAN LEASING CO	4236 KANAWHA TURNPIKE	WNW 1/8 - 1/4 (0.166 mi.)	F27	68
SO CHARLESTON SCHOOL BUS GARAG	KANAWHA TLPE & SPRING H	WNW 1/8 - 1/4 (0.170 mi.)	F30	70
TAYLORS AUTO SERVICE	27 MACCORKLE AVE	NNW 1/8 - 1/4 (0.215 mi.)	G34	75

US MINES: Mines Master Index File. The source of this database is the Dept. of Labor, Mine Safety and Health Administration.

A review of the US MINES list, as provided by EDR, and dated 12/30/2014 has revealed that there is 1 US MINES site within approximately 0.25 miles of the target property.

Lower Elevation	Address	Direction / Distance	Map ID	Page
MAZZELLA QUARRIES INC		SSE 0 - 1/8 (0.065 mi.)	20	54

### NJ MANIFEST: Hazardous waste manifest information.

A review of the NJ MANIFEST list, as provided by EDR, has revealed that there is 1 NJ MANIFEST site within approximately 0.25 miles of the target property.

Lower Elevation	Address	Direction / Distance	Map ID	Page
WEST VIRGINIA STATE POLICE	711 JEFFERSON RD	0 - 1/8 (0.000 mi.)	A7	23

### WV COAL ASH: A listing of coal ash landfill site locations.

A review of the WV COAL ASH list, as provided by EDR, and dated 04/07/2011 has revealed that there are 4 WV COAL ASH sites within approximately 0.5 miles of the target property.

Equal/Higher Elevation	Address	Direction / Distance	Map ID	Page
HOLZ DAM		ESE 1/8 - 1/4 (0.213 mi.)	33	74
WARD IMPOUNDMENT (UPPER) DAM		ENE 1/4 - 1/2 (0.409 mi.)	40	83
NORTHERN DIKE DAM		ENE 1/4 - 1/2 (0.467 mi.)	44	110
Lower Elevation	Address	Direction / Distance	Map ID	Page
FMC RETENTION DAM		N 1/8 - 1/4 (0.162 mi.)	25	66

### EDR HIGH RISK HISTORICAL RECORDS

### **EDR Exclusive Records**

EDR US Hist Auto Stat: EDR has searched selected national collections of business directories and has collected listings of potential gas station/filling station/service station sites that were available to EDR researchers. EDR's review was limited to those categories of sources that might, in EDR's opinion, include gas station/filling station/service station establishments. The categories reviewed included, but were not limited to gas, gas station, gasoline station, filling station, auto, automobile repair, auto service station, service station, etc. This database falls within a category of information EDR classifies as "High Risk Historical Records", or HRHR. EDR's HRHR effort presents unique and sometimes proprietary data about past sites and operations that typically create environmental concerns, but may not show up in current government records searches.

A review of the EDR US Hist Auto Stat list, as provided by EDR, has revealed that there are 6 EDR US Hist Auto Stat sites within approximately 0.25 miles of the target property.

Lower Elevation	Address	Direction / Distance	Map ID	Page
Not reported	4102 MACCORKLE AVE SW	NW 0 - 1/8 (0.056 mi.)	E17	50
Not reported	4132 MACCORKLE AVE SW	NW 0 - 1/8 (0.059 mi.)	E18	51
Not reported	4200 KANAWHA TPKE	WNW 1/8 - 1/4 (0.148 mi.)	F23	63
Not reported	4236 KANAWHA TPKE	WNW 1/8 - 1/4 (0.166 mi.)	F28	69
Not reported	27 MACCORKLE AVE SW	NNW 1/8 - 1/4 (0.215 mi.)	G35	76
Not reported	4501 MACCORKLE AVE SW	WNW 1/8 - 1/4 (0.220 mi.)	36	76

EDR US Hist Cleaners: EDR has searched selected national collections of business directories and has collected listings of potential dry cleaner sites that were available to EDR researchers. EDR's review was limited to those categories of sources that might, in EDR's opinion, include dry cleaning establishments. The categories reviewed included, but were not limited to dry cleaners, cleaners, laundry, laundromat, cleaning/laundry, wash & dry etc. This database falls within a category of information EDR classifies as "High Risk Historical Records", or HRHR. EDR's HRHR effort presents unique and sometimes proprietary data about past sites and operations that typically create environmental concerns, but may not show up in current government records searches.

A review of the EDR US Hist Cleaners list, as provided by EDR, has revealed that there is 1 EDR US Hist Cleaners site within approximately 0.25 miles of the target property.

Lower Elevation	Address	Direction / Distance	Map ID	Page
Not reported	43 MACCORKLE AVE SW	N 1/8 - 1/4 (0.249 mi.)	38	77

Due to poor or inadequate address information, the following sites were not mapped. Count: 26 records.

#### Site Name

**REFUSE COLLECTION (LANDFILL)** 

UNION CARBIDE CORPORATION

UNION CARBIDE CORP HOLZ IMPOUNDMEN

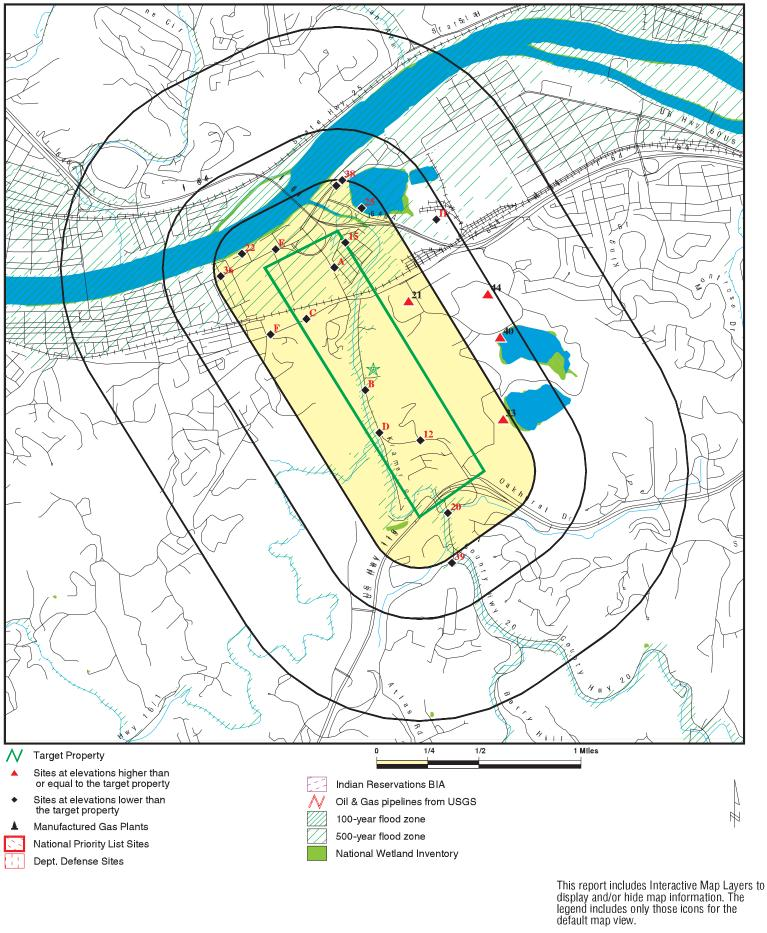
NATIONAL LINEN SERVICE WVHDF - MAIER MARATHON TERMINAL - CHARLESTON FMC - SPRING HILL UNION CARBIDE - GREENBELT SOUTH CHARLESTON WASTE TRTMT WKS SOUTH CHARLESTON MUN LANDFILL WVDOH BRIDGE SITE-36TH STREET-KAN.

MINK SHOALS DRUG LAB DUMP CHARLESTON POLICE DEPARTMENT-DRUG MDENT-DRUG BUST KANAWHA COUNTY SHERIFF DEPARTMENT-KANAWHA COUNTY SHERIFF DEPARTMENT-MDENT-DRUG BUST MDENT

FORMER CHANDLER CAR WASH PAINT SHOP CHARLESTON WATERPROOFING PUMP STATION - WILLOW COURT ON JEF CHARLESTON LANDFILL Database(s)

WV LUST, WV UST, WV Financial Assurance RCRA-TSDF, CERC-NFRAP, RCRA-SQG, NY MANIFEST RCRA-TSDF, CORRACTS, RCRA NonGen / NLR, ICIS, FINDS WV DRYCLEANERS WV VCP WV VCP WV INST CONTROL, WV VCP WV VCP CERC-NFRAP **CERC-NFRAP** WV CDL WV LUST, WV UST WV LUST, WV UST WV LUST, WV UST WV SPILLS ODI

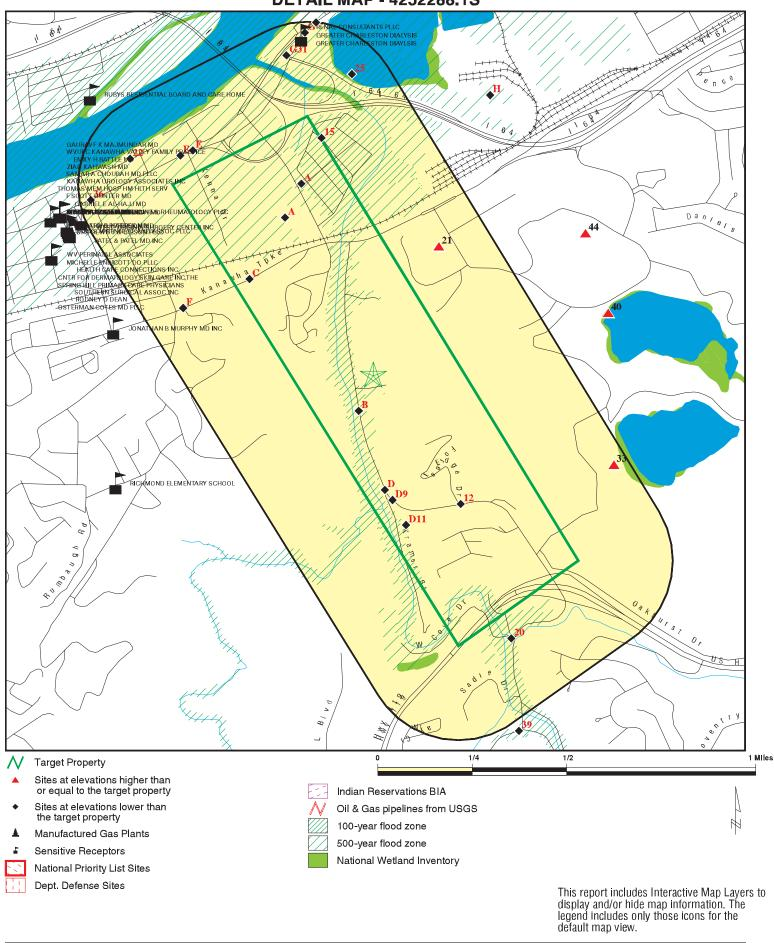
**OVERVIEW MAP - 4252288.1S** 



SITE NAME: WVDOT Jefferson Road Study ADDRESS: WVDOT Jefferson Road Study Charleston WV 25303 LAT/LONG: 38.3496 / 81.7109 CLIENT: Michael Baker Jr, Inc. CONTACT: Rick Spitaler INQUIRY #: 4252288.1s DATE: April 02, 2015 9:42 am

Copyright © 2015 EDR, Inc. © 2010 Tele Atlas Rel. 07/2009.

**DETAIL MAP - 4252288.1S** 



SITE NAME:	WVDOT Jefferson Road Study
ADDRESS:	WVDOT Jefferson Road Study
	Charleston WV 25303
.AT/LONG:	38.3496 / 81.7109

CLIENT:Michael Baker Jr, Inc.CONTACT:Rick SpitalerINQUIRY #:4252288.1sDATE:April 02, 2015

Copyright © 2015 EDR, Inc. © 2010 Tele Atlas Rel. 07/2009.

### **MAP FINDINGS SUMMARY**

Database	Search Distance (Miles)	Target Property	< 1/8	1/8 - 1/4	1/4 - 1/2	1/2 - 1	> 1	Total Plotted
STANDARD ENVIRONMEN	TAL RECORDS							
Federal NPL site list								
NPL Proposed NPL NPL LIENS	1.000 1.000 TP		0 0 NR	0 0 NR	0 0 NR	0 0 NR	NR NR NR	0 0 0
Federal Delisted NPL si	te list							
Delisted NPL	1.000		0	0	0	0	NR	0
Federal CERCLIS list								
CERCLIS FEDERAL FACILITY	0.500 0.500		0 0	0 0	0 0	NR NR	NR NR	0 0
Federal CERCLIS NFRA	P site List							
CERC-NFRAP	0.500		0	0	1	NR	NR	1
Federal RCRA CORRAC	TS facilities lis	st						
CORRACTS	1.000		0	0	1	0	NR	1
Federal RCRA non-COR	RACTS TSD fa	cilities list						
RCRA-TSDF	0.500		0	0	1	NR	NR	1
Federal RCRA generato	rs list							
RCRA-LQG RCRA-SQG RCRA-CESQG	0.250 0.250 0.250		0 0 3	0 0 2	NR NR NR	NR NR NR	NR NR NR	0 0 5
Federal institutional cor engineering controls re								
US ENG CONTROLS US INST CONTROL LUCIS	0.500 0.500 0.500		0 0 0	0 0 0	0 0 0	NR NR NR	NR NR NR	0 0 0
Federal ERNS list								
ERNS	TP		NR	NR	NR	NR	NR	0
State- and tribal - equiva	alent CERCLIS							
WV SHWS	N/A		N/A	N/A	N/A	N/A	N/A	N/A
State and tribal landfill and/or solid waste disposal site lists								
WV SWF/LF WV LCP	0.500 0.500		0 0	0 0	0 0	NR NR	NR NR	0 0
State and tribal leaking	storage tank lis	sts						
WV LUST INDIAN LUST	0.500 0.500		4 0	1 0	1 0	NR NR	NR NR	6 0
State and tribal register	ed storage tanl	k lists						
WV UST	0.250		6	4	NR	NR	NR	10

### **MAP FINDINGS SUMMARY**

Database	Search Distance (Miles)	Target Property	< 1/8	1/8 - 1/4	1/4 - 1/2	1/2 - 1	> 1	Total Plotted
INDIAN UST FEMA UST	0.250 0.250		0 0	0 0	NR NR	NR NR	NR NR	0 0
State and tribal institution control / engineering co		5						
WV INST CONTROL	0.500		0	0	1	NR	NR	1
State and tribal voluntar	ry cleanup site	s						
WV VCP INDIAN VCP	0.500 0.500		1 0	0 0	2 0	NR NR	NR NR	3 0
State and tribal Brownfi	elds sites							
WV BROWNFIELDS	0.500		0	0	0	NR	NR	0
ADDITIONAL ENVIRONME	NTAL RECORDS							
Local Brownfield lists	0 500		0	0	0			0
US BROWNFIELDS	0.500		0	0	0	NR	NR	0
Waste Disposal Sites	50110							
DEBRIS REGION 9	0.500		0	0	0	NR	NR	0
ODI INDIAN ODI	0.500 0.500		0 0	0 0	0 0	NR NR	NR NR	0 0
Local Lists of Hazardou Contaminated Sites	Local Lists of Hazardous waste /							
US CDL	TP		NR	NR	NR	NR	NR	0
WV CDL US HIST CDL	TP TP		NR NR	NR NR	NR NR	NR NR	NR NR	0 0
Local Land Records								
LIENS 2	TP		NR	NR	NR	NR	NR	0
Records of Emergency	Release Repor	ts						
HMIRS WV SPILLS	TP TP		NR NR	NR NR	NR NR	NR NR	NR NR	0 0
Other Ascertainable Red			INIT			INIT	INIT	0
RCRA NonGen / NLR	0.250		7	4	NR	NR	NR	11
DOT OPS	TP		NR	NR	NR	NR	NR	0
DOD FUDS	1.000 1.000		0 0	0 0	0 0	0 0	NR NR	0 0
CONSENT	1.000		0	0	0	0	NR	0
ROD UMTRA	1.000 0.500		0 0	0 0	0 0	0 NR	NR NR	0 0
US MINES	0.250		1	0	NR	NR	NR	1
TRIS TSCA	TP TP		NR NR	NR NR	NR NR	NR NR	NR NR	0 0
FTTS	TP		NR	NR	NR	NR	NR	0

### **MAP FINDINGS SUMMARY**

Database	Search Distance (Miles)	Target Property	< 1/8	1/8 - 1/4	1/4 - 1/2	1/2 - 1	> 1	Total Plotted
HIST FTTS	TP		NR	NR	NR	NR	NR	0
SSTS	TP		NR	NR	NR	NR	NR	Ō
ICIS	TP		NR	NR	NR	NR	NR	Ō
PADS	TP		NR	NR	NR	NR	NR	Õ
MLTS	TP		NR	NR	NR	NR	NR	õ
RADINFO	TP		NR	NR	NR	NR	NR	Ő
FINDS	TP		NR	NR	NR	NR	NR	0 0
RAATS	TP		NR	NR	NR	NR	NR	0
RMP	TP		NR	NR	NR	NR	NR	0
WVUIC	TP		NR	NR	NR	NR	NR	0
NY MANIFEST	0.250		0	0	NR	NR	NR	0
NJ MANIFEST	0.250		1	0	NR	NR	NR	1
WV DRYCLEANERS	0.250		0	0	NR	NR	NR	0
WV NPDES	0.230 TP		NR	NR	NR	NR	NR	0
WV AIRS	TP		NR	NR	NR	NR	NR	0
INDIAN RESERV	1.000		0	0	0	0	NR	0
SCRD DRYCLEANERS	0.500		0	0	0	NR	NR	0
WV Financial Assurance	TP		NR	NR	NR	NR	NR	0
WV COAL ASH	0.500		0	2	2	NR	NR	4
PCB TRANSFORMER	0.300 TP		NR	NR	NR	NR	NR	4
COAL ASH EPA	0.500		0	0	0	NR	NR	0
US AIRS	0.500 TP		NR	NR	NR	NR	NR	0
US FIN ASSUR	TP		NR	NR	NR	NR	NR	0
EPA WATCH LIST	TP		NR	NR	NR	NR	NR	0
COAL ASH DOE	TP		NR	NR	NR	NR	NR	0
2020 COR ACTION	0.250		0	0	NR	NR	NR	0
PRP	0.250 TP		NR	NR	NR	NR	NR	0
	TP		NR			NR	NR	
LEAD SMELTERS	IP		NR	NR	NR	NR	INK	0
EDR HIGH RISK HISTORICA	L RECORDS							
EDR Exclusive Records								
EDR MGP	1.000		0	0	0	0	NR	0
EDR US Hist Auto Stat	0.250		2	4	NR	NR	NR	6
EDR US Hist Cleaners	0.250		0	1	NR	NR	NR	1
EDR RECOVERED GOVERN	EDR RECOVERED GOVERNMENT ARCHIVES							
Exclusive Recovered Govt. Archives								
WV RGA LUST	TP		NR	NR	NR	NR	NR	0
WV RGA LF	TP		NR	NR	NR	NR	NR	0

### NOTES:

TP = Target Property

NR = Not Requested at this Search Distance

Sites may be listed in more than one database

N/A = This State does not maintain a SHWS list. See the Federal CERCLIS list.

Database(s) EF

EDR ID Number EPA ID Number

A1 < 1/8	7-ELEVEN 35932 4050 WASHINGTON ST W CHARLESTON, WV 25313	WV LUST U WV UST WV Financial Assurance	001032196 N/A
1 ft.			
	Site 1 of 4 in cluster A		
Relative: Lower	,	2-007976 01-010	
Actual: 595 ft.	Project Manager: Confirmed Release Date: Cleanup Initiated Date: Cleanup Complete Date:	Groundwater but no known drinking water contamination Long, Dave 01/22/2001 01/22/2001 10/07/2002 2-007976	
	UST: Facility ID: Owner: Owner Address: Owner Address 2: Owner City,St,Zip: Owner Telephone:	2007976 7-ELEVEN INC ATTN: GASOLINE ACCOUNTING PO BOX 711 DALLAS, TX 75221 0711 972-828-1100	
	Tank ID: <b>Tank Status:</b> Tank Substance: Tank Capacity: Date Last Used: Date Closed: Closure Status: Tank Material: Piping Material: Overfill Installed:	1 <b>Currently in Use</b> Diesel 4000 Not reported Not reported Not listed CP-Galvanic Flexible Plastic - Single Walled Yes	
	Installed Spill Protection: Cathodic Protection Method Compartment: Latitude: Longitude:	Yes	
	Tank ID: <b>Tank Status:</b> Tank Substance: Tank Capacity: Date Last Used: Date Closed: Closure Status: Tank Material: Piping Material: Overfill Installed: Installed Spill Protection: Cathodic Protection Method Compartment: Latitude: Longitude:	2 <b>Currently in Use</b> Kerosene 4000 Not reported Not reported Not listed CP-Galvanic Flexible Plastic - Single Walled Yes Yes 2 X 8 38.375776999999999 81.71027700000005	
	Tank ID:	3	

Database(s)

EDR ID Number **EPA ID Number** 

#### 7-ELEVEN 35932 (Continued)

#### **Currently in Use Tank Status:** Gasoline Tank Substance: Tank Capacity: 8000 Date Last Used: Not reported Not reported Date Closed: **Closure Status:** Not listed Tank Material: **CP-Galvanic** Piping Material: Fiberglass Reinforced Plastic Overfill Installed: Yes Installed Spill Protection: Yes Cathodic Protection Method: Yes Compartment: Ν 38.375776999999999 Longitude: 81.71027700000005

#### Tank ID: Tank Status: Tank Substanc

Latitude:

Tank ID:	4
Tank Status:	Currently in Use
Tank Substance:	Gasoline
Tank Capacity:	4000
Date Last Used:	Not reported
Date Closed:	Not reported
Closure Status:	Not listed
Tank Material:	CP-Galvanic
Piping Material:	Flexible Plastic - Single Walled
Overfill Installed:	Yes
Installed Spill Protection:	Yes
Cathodic Protection Method:	Yes
Compartment:	Ν
Latitude:	38.375776999999999
Longitude:	81.710277000000005

### WV Financial Assurance:

v i manolar / locaranoo.	
Policy:	USC 3511205-08
ld #:	2-007976
Owner Name:	7-ELEVEN INC
Owner Address:	ATTN: GASOLINE ACCOUNTING
Owner Address:	PO BOX 711
Owner City:	DALLAS
Owner State:	ТХ
Owner Zip:	75221
Owner Phone:	972-828-1100
Tank Id #:	1
Tank Capacity:	4000
Begin Date:	10/01/2008
End Date:	10/01/2009
Cancel Date:	Not reported
Policy Name:	ZURICH INSURANCE COMPANY
Tank Material:	CP-Galvanic
Tank Option:	None
Pipe Material:	Flexible Plastic
Pipe Option:	Double-Walled
Policy:	001235401
ld #:	2-007976
Owner Name:	7-ELEVEN INC
Owner Address:	ATTN: GASOLINE ACCOUNTING

Database(s)

EDR ID Number EPA ID Number

#### 7-ELEVEN 35932 (Continued)

Owner Address: PO BOX 711 DALLAS Owner City: Owner State: ТΧ Owner Zip: 75221 Owner Phone: 972-828-1100 Tank Id #: 4 Tank Capacity: 4000 Begin Date: 12/18/2012 End Date: 12/18/2013 Cancel Date: Not reported **IRONSHORE SPECIALTY INSURANCE CO** Policy Name: Tank Material: CP-Galvanic Tank Option: None Pipe Material: Flexible Plastic Pipe Option: Double-Walled Policy: USC 3511205-08 2-007976 ld #: Owner Name: 7-ELEVEN INC ATTN: GASOLINE ACCOUNTING Owner Address: Owner Address: PO BOX 711 Owner City: DALLAS Owner State: ΤХ Owner Zip: 75221 Owner Phone: 972-828-1100 Tank Id #: 3 Tank Capacity: 8000 Begin Date: 10/01/2008 10/01/2009 End Date: Cancel Date: Not reported Policy Name: ZURICH INSURANCE COMPANY Tank Material: **CP-Galvanic** Tank Option: None Pipe Material: **Fiberglass Reinforced Plastic** Pipe Option: None Policy: USC 3511205-08 ld #: 2-007976 Owner Name: 7-ELEVEN INC Owner Address: ATTN: GASOLINE ACCOUNTING Owner Address: PO BOX 711 Owner City: DALLAS Owner State: ТΧ Owner Zip: 75221 Owner Phone: 972-828-1100 Tank Id #: 4 Tank Capacity: 4000 10/01/2008 Begin Date: 10/01/2009 End Date: Cancel Date: Not reported ZURICH INSURANCE COMPANY Policy Name: Tank Material: **CP-Galvanic** Tank Option: None Flexible Plastic Pipe Material: Pipe Option: **Double-Walled** 

Policy:

USC 3511205-09

Database(s)

EDR ID Number EPA ID Number

U001032196

#### 7-ELEVEN 35932 (Continued) Id #: 2-007976 Owner Name: 7-ELEVEN INC Owner Address: ATTN: GASOLINE ACCOUNTING Owner Address: PO BOX 711 Owner City: DALLAS Owner State: ТΧ Owner Zip: 75221 Owner Phone: 972-828-1100 Tank Id #: 1 Tank Capacity: 4000 10/01/2009 Begin Date: End Date: 10/01/2010 Cancel Date: Not reported Policy Name: ZURICH INSURANCE COMPANY Tank Material: **CP-Galvanic** Tank Option: None Pipe Material: Flexible Plastic Double-Walled Pipe Option: Policy: USC 3511205-09 ld #: 2-007976 Owner Name: 7-ELEVEN INC Owner Address: ATTN: GASOLINE ACCOUNTING Owner Address: PO BOX 711 Owner City: DALLAS Owner State: ТΧ Owner Zip: 75221 Owner Phone: 972-828-1100 Tank Id #: 2 Tank Capacity: 4000 Begin Date: 10/01/2009 End Date: 10/01/2010 Cancel Date: Not reported ZURICH INSURANCE COMPANY Policy Name: CP-Galvanic Tank Material: Tank Option: None Pipe Material: Flexible Plastic Pipe Option: **Double-Walled** USC 3511205-09 Policy: ld #: 2-007976

Owner Name: Owner Address: Owner Address: Owner City: Owner State: Owner Zip: Owner Phone: Tank Id #: Tank Capacity: Begin Date: End Date: Cancel Date: Policy Name: Tank Material: Tank Option: Pipe Material:

7-ELEVEN INC ATTN: GASOLINE ACCOUNTING PO BOX 711 DALLAS ТΧ 75221 972-828-1100 3 8000 10/01/2009 10/01/2010 Not reported ZURICH INSURANCE COMPANY **CP-Galvanic** None **Fiberglass Reinforced Plastic** 

Database(s)

EDR ID Number EPA ID Number

### 7-ELEVEN 35932 (Continued)

Pipe Option:	None
Policy: Id #: Owner Name: Owner Address: Owner Address: Owner City: Owner State: Owner Zip: Owner Phone: Tank Id #: Tank Capacity: Begin Date: End Date: Cancel Date: Policy Name: Tank Material: Tank Option: Pipe Material: Pipe Option:	USC 3511205-09 2-007976 7-ELEVEN INC ATTN: GASOLINE ACCOUNTING PO BOX 711 DALLAS TX 75221 972-828-1100 4 4000 10/01/2009 10/01/2009 10/01/2010 Not reported ZURICH INSURANCE COMPANY CP-Galvanic None Flexible Plastic Double-Walled
Policy: Id #: Owner Name: Owner Address: Owner Address: Owner City: Owner State: Owner Zip: Owner Phone: Tank Id #: Tank Capacity: Begin Date: End Date: Cancel Date: Policy Name: Tank Material: Tank Option: Pipe Material: Pipe Option:	G23879670 002 2-007976 7-ELEVEN INC ATTN: GASOLINE ACCOUNTING PO BOX 711 DALLAS TX 75221 972-828-1100 1 4000 10/01/2011 10/01/2011 10/01/2012 Not reported ILLINOIS UNION INSURANCE COMPANY CP-Galvanic None Flexible Plastic Double-Walled
Policy: Id #: Owner Name: Owner Address: Owner Address: Owner City: Owner City: Owner State: Owner Zip: Owner Phone: Tank Id #: Tank Capacity: Begin Date: End Date: Cancel Date: Policy Name:	G23879670 002 2-007976 7-ELEVEN INC ATTN: GASOLINE ACCOUNTING PO BOX 711 DALLAS TX 75221 972-828-1100 2 4000 10/01/2011 10/01/2012 Not reported ILLINOIS UNION INSURANCE COMPANY

Database(s)

EDR ID Number EPA ID Number

#### 7-ELEVEN 35932 (Continued)

Tank Material: CP-Galvanic Tank Option: None Pipe Material: Flexible Plastic Pipe Option: Double-Walled Policy: G23879670 002 ld #: 2-007976 Owner Name: 7-ELEVEN INC Owner Address: ATTN: GASOLINE ACCOUNTING Owner Address: PO BOX 711 Owner City: DALLAS Owner State: ТΧ Owner Zip: 75221 Owner Phone: 972-828-1100 Tank Id #: 3 Tank Capacity: 8000 Begin Date: 10/01/2011 End Date: 10/01/2012 Cancel Date: Not reported ILLINOIS UNION INSURANCE COMPANY Policy Name: Tank Material: **CP-Galvanic** Tank Option: None Pipe Material: **Fiberglass Reinforced Plastic** Pipe Option: None Policy: G23879670 002 ld #: 2-007976 Owner Name: 7-ELEVEN INC ATTN: GASOLINE ACCOUNTING Owner Address: Owner Address: PO BOX 711 Owner City: DALLAS **Owner State:** ТΧ Owner Zip: 75221 Owner Phone: 972-828-1100 Tank Id #: 4 Tank Capacity: 4000 Begin Date: 10/01/2011 End Date: 10/01/2012 Cancel Date: Not reported ILLINOIS UNION INSURANCE COMPANY Policy Name: Tank Material: **CP-Galvanic** Tank Option: None Pipe Material: Flexible Plastic Pipe Option: Double-Walled Policy: 12345 ld #: 2-007976 Owner Name: 7-ELEVEN INC ATTN: GASOLINE ACCOUNTING Owner Address: Owner Address: PO BOX 711 Owner City: DALLAS Owner State: ТΧ Owner Zip: 75221 Owner Phone: 972-828-1100 Tank Id #: 1 Tank Capacity: 4000 Begin Date: 03/22/1994

Database(s)

EDR ID Number EPA ID Number

### 7-ELEVEN 35932 (Continued)

EVEN 35932 (Continued)			
End Date:	10/01/2000		
Cancel Date:	Not reported		
Policy Name:	STATE INSURANCE FUND		
Tank Material:	CP-Galvanic		
Tank Option:	None		
Pipe Material:	Flexible Plastic		
Pipe Option:	Double-Walled		
Policy:	12345		
Id #:	2-007976		
Owner Name:	7-ELEVEN INC		
Owner Address:	ATTN: GASOLINE ACCOUNTING		
Owner Address:	PO BOX 711		
Owner City:	DALLAS		
Owner State:	TX		
Owner Zip:	75221		
Owner Phone:	972-828-1100		
Tank Id #:	2		
Tank Capacity:	4000		
Begin Date:	03/22/1994		
End Date:	10/01/2000		
Cancel Date:	Not reported		
Policy Name:	STATE INSURANCE FUND		
Tank Material:	CP-Galvanic		
Tank Option:	None		
Pipe Material:	Flexible Plastic		
Pipe Option:	Double-Walled		
Policy:	12345		
Id #:	2-007976		
Owner Name:	7-ELEVEN INC		
Owner Address:	ATTN: GASOLINE ACCOUNTING		
Owner Address:	PO BOX 711		
Owner City:	DALLAS		
Owner State:	TX		
Owner Zip:	75221		
Owner Phone:	972-828-1100		
Tank Id #:	3		
Tank Capacity:	8000		
Begin Date:	03/22/1994		
End Date:	10/01/2000		
Cancel Date:	Not reported		
Policy Name:	STATE INSURANCE FUND		
Tank Material:	CP-Galvanic		
Tank Option:	None		
Pipe Material:	Fiberglass Reinforced Plastic		
Pipe Option:	None		
Policy: Id #: Owner Name: Owner Address: Owner Address: Owner City: Owner City: Owner State: Owner Zip: Owner Phone:	12345 2-007976 7-ELEVEN INC ATTN: GASOLINE ACCOUNTING PO BOX 711 DALLAS TX 75221 972-828-1100		

Database(s)

EDR ID Number EPA ID Number

### 7-ELEVEN 35932 (Continued)

Tank Id #:	4
Tank Capacity:	4000
Begin Date:	03/22/1994
End Date:	10/01/2000
Cancel Date:	Not reported
Policy Name:	STATE INSURANCE FUND
Tank Material:	CP-Galvanic
Tank Option:	None
Pipe Material:	Flexible Plastic
Pipe Option:	Double-Walled
Policy: Id #: Owner Name: Owner Address: Owner Address: Owner City: Owner State: Owner Zip: Owner Phone: Tank Id #: Tank Capacity: Begin Date: End Date: Cancel Date: Policy Name: Tank Material: Tank Option: Pipe Material: Pipe Option:	G23879670 001 2-007976 7-ELEVEN INC ATTN: GASOLINE ACCOUNTING PO BOX 711 DALLAS TX 75221 972-828-1100 1 4000 10/01/2010 10/01/2010 10/01/2011 Not reported ILLINOIS UNION INSURANCE COMPANY CP-Galvanic None Flexible Plastic Double-Walled
Policy:	G23879670 001
Id #:	2-007976
Owner Name:	7-ELEVEN INC
Owner Address:	ATTN: GASOLINE ACCOUNTING
Owner Address:	PO BOX 711
Owner City:	DALLAS
Owner State:	TX
Owner Zip:	75221
Owner Phone:	972-828-1100
Tank Id #:	2
Tank Capacity:	4000
Begin Date:	10/01/2010
End Date:	10/01/2010
End Date:	10/01/2011
Cancel Date:	Not reported
Policy Name:	ILLINOIS UNION INSURANCE COMPANY
Tank Material:	CP-Galvanic
Tank Option:	None
Pipe Material:	Flexible Plastic
Pipe Option:	Double-Walled
Policy:	G23879670 001
Id #:	2-007976
Owner Name:	7-ELEVEN INC
Owner Address:	ATTN: GASOLINE ACCOUNTING
Owner Address:	PO BOX 711
Owner City:	DALLAS

Database(s)

EDR ID Number EPA ID Number

### 7-ELEVEN 35932 (Continued)

Owner State:	TX
Owner Zip:	75221
Owner Phone:	972-828-1100
Tank Id #:	3
Tank Capacity:	8000
Begin Date:	10/01/2010
End Date:	10/01/2011
Cancel Date:	Not reported
Policy Name:	ILLINOIS UNION INSURANCE COMPANY
Tank Material:	CP-Galvanic
Tank Material:	None
Pipe Material:	Fiberglass Reinforced Plastic
Pipe Option:	None
Policy: Id #: Owner Name: Owner Address: Owner Address: Owner City: Owner State: Owner Zip: Owner Phone: Tank Id #: Tank Capacity: Begin Date: End Date: Cancel Date: Policy Name: Tank Material: Tank Option: Pipe Material: Pipe Option:	G23879670 001 2-007976 7-ELEVEN INC ATTN: GASOLINE ACCOUNTING PO BOX 711 DALLAS TX 75221 972-828-1100 4 4000 10/01/2010 10/01/2010 10/01/2011 Not reported ILLINOIS UNION INSURANCE COMPANY CP-Galvanic None Flexible Plastic Double-Walled
Policy: Id #: Owner Name: Owner Address: Owner Address: Owner City: Owner State: Owner Zip: Owner Phone: Tank Id #: Tank Capacity: Begin Date: End Date: Cancel Date: Policy Name: Tank Material: Tank Option: Pipe Material: Pipe Option:	001235401 2-007976 7-ELEVEN INC ATTN: GASOLINE ACCOUNTING PO BOX 711 DALLAS TX 75221 972-828-1100 1 4000 12/18/2012 12/18/2012 12/18/2013 Not reported IRONSHORE SPECIALTY INSURANCE CO CP-Galvanic None Flexible Plastic Double-Walled
Policy:	001235401
Id #:	2-007976
Owner Name:	7-ELEVEN INC

Database(s)

EDR ID Number EPA ID Number

#### 7-ELEVEN 35932 (Continued)

Owner Address: ATTN: GASOLINE ACCOUNTING Owner Address: PO BOX 711 Owner City: DALLAS Owner State: ТΧ Owner Zip: 75221 Owner Phone: 972-828-1100 Tank Id #: 2 4000 Tank Capacity: Begin Date: 12/18/2012 End Date: 12/18/2013 Cancel Date: Not reported **IRONSHORE SPECIALTY INSURANCE CO** Policy Name: Tank Material: **CP-Galvanic** Tank Option: None Pipe Material: Flexible Plastic Pipe Option: Double-Walled Policy: 001235401 ld #: 2-007976 Owner Name: 7-ELEVEN INC Owner Address: ATTN: GASOLINE ACCOUNTING Owner Address: PO BOX 711 Owner City: DALLAS Owner State: ТΧ 75221 Owner Zip: Owner Phone: 972-828-1100 Tank Id #: 3 Tank Capacity: 8000 Begin Date: 12/18/2012 12/18/2013 End Date: Cancel Date: Not reported Policy Name: **IRONSHORE SPECIALTY INSURANCE CO** Tank Material: **CP-Galvanic** Tank Option: None Pipe Material: Fiberglass Reinforced Plastic Pipe Option: None Policy: USC 3511205-08 ld #: 2-007976 Owner Name: 7-ELEVEN INC ATTN: GASOLINE ACCOUNTING Owner Address: Owner Address: PO BOX 711 Owner City: DALLAS Owner State: ТΧ Owner Zip: 75221 Owner Phone: 972-828-1100 Tank Id #: 2 Tank Capacity: 4000 Begin Date: 10/01/2008 End Date: 10/01/2009 Cancel Date: Not reported ZURICH INSURANCE COMPANY Policy Name: **CP-Galvanic** Tank Material: Tank Option: None Flexible Plastic Pipe Material: Pipe Option: Double-Walled

Database(s)

EDR ID Number EPA ID Number

A2 < 1/8 1 ft.	7-ELEVEN #35932 4050 WASHINGTON STREET, WE CHARLESTON, WV 25313	RCRA-CESQG	1008375769 WVR000510131
1 10.	Site 2 of 4 in cluster A		
Relative: Lower Actual: 595 ft.	Site 2 of 4 in cluster A RCRA-CESQG: Date form received by agency Facility name: Facility address: EPA ID: Mailing address: Contact: Contact country: Contact country: Contact telephone: Contact email: EPA Region: Land type: Classification: Description:	r:01/08/2013 7-ELEVEN #35932 4050 WASHINGTON STREET, WEST CHARLESTON, WV 25313 WVR000510131 PO BOX 711 ATTN: GASOLINE COMPLIANCE DALLAS, TX 75221 SUZANNE P SCHWEIKART PO BOX 711 ATTN: GASOLINE COMPLIANCE DALLAS, TX 75221 US 757-201-0823 SUZANNE.SCHWEIKART@7-11.COM 03 Private Conditionally Exempt Small Quantity Generator Handler: generates 100 kg or less of hazardous waste per calendar month, and accumulates 1000 kg or less of hazardous waste per calendar month, and accumulates 1000 kg or less of hazardous waste per calendar month, and accumulates at any time: 1 kg or less of acutely hazardous waste; or 100 kg or less of any residue or contaminated soil, waste or other debris resulting from the cleanup of a spill, into or on any land or water, of acutely hazardous waste; or generates 100 kg or less of any residue or contaminated soil, waste or other debris resulting from the cleanup of a spill, into or on any land or water, of acutely hazardous waste; or 100 kg or less of any residue or other debris resulting from the cleanup of a spill, into or on any land or water, of acutely hazardous waste during any calendar month, and accumulates at any time: 1 kg or less of acutely hazardous waste; or 100 kg or less of any residue or contaminated soil, waste or other debris resulting from the cleanup of a spill, into or on any land or water, of acutely	
	Owner/Operator Summary: Owner/operator name: Owner/operator address: Owner/operator country: Owner/operator telephone: Legal status: Owner/Operator Type: Owner/Op start date: Owner/Op end date: Owner/operator name: Owner/operator address: Owner/operator country: Owner/operator telephone: Legal status: Owner/Operator Type: Owner/Op start date: Owner/Op start date: Owner/Op start date:	RANDY MEADOR 4113 HELENA DR CHARLESTON, WV 25313 US 304-395-1743 Private Owner 06/29/1999 Not reported SUZANNE PARKER SCHWEIKART Not reported TX US Not reported Private Operator 08/28/2012 Not reported	

Database(s)

EDR ID Number EPA ID Number

#### 7-ELEVEN #35932 (Continued) 1008375769 Handler Activities Summary: U.S. importer of hazardous waste: No Mixed waste (haz. and radioactive): No Recycler of hazardous waste: No Transporter of hazardous waste: No Treater, storer or disposer of HW: No Underground injection activity: No On-site burner exemption: No Furnace exemption: No Used oil fuel burner: No Used oil processor: No User oil refiner: No Used oil fuel marketer to burner: No Used oil Specification marketer: No Used oil transfer facility: No Used oil transporter: No Historical Generators: Date form received by agency: 11/08/2010 Site name: PRIMA MARKETING LLC STORE #5522 Classification: Conditionally Exempt Small Quantity Generator Date form received by agency: 09/29/2009 PRIMA MARKETING LLC STORE #5522 Site name: Classification: Conditionally Exempt Small Quantity Generator Date form received by agency: 09/10/2007 Site name: PRIMA MARKETING LLC STORE # 5522 Conditionally Exempt Small Quantity Generator Classification: Date form received by agency: 09/10/2006 PRIMA MARKETING LLC STORE # 5522 Site name: Classification: Conditionally Exempt Small Quantity Generator Date form received by agency: 05/23/2005 PRIMA MARKETING LLC STORE # 5522 Site name: Classification: Conditionally Exempt Small Quantity Generator Violation Status: No violations found **Evaluation Action Summary:** Evaluation date: 07/09/2008 Evaluation: FOCUSED COMPLIANCE INSPECTION Not reported Area of violation: Date achieved compliance: Not reported Evaluation lead agency: State WACO EQUIPMENT CO WV UST U003760856 N/A

### 940 JEFFERSON RD < 1/8 SOUTH CHARLESTON, WV 25309

### 1 ft.

**B**3

#### Site 1 of 2 in cluster B

Relative: Lower	UST: Facility ID:	2002598
Lowei	Owner:	WACO EQUIPMENT CO
Actual: 583 ft.	Owner Address:	940 JEFFERSON RD

**B4** 

< 1/8

1 ft.

MAP FINDINGS

Database(s)

EDR ID Number **EPA ID Number** 

U003760856

### WACO EQUIPMENT CO (Continued)

Owner Address 2:

Owner City,St,Zip: Owner Telephone: Not reported SOUTH CHARLESTON, WV 25309 NA (304) 744-4791

Tank ID: 1 Tank Status: Permanently Out of Service Tank Substance: Gasoline Tank Capacity: 6000 Date Last Used: 06/28/1990 Date Closed: 06/28/1990 Closure Status: Tank removed from ground Asphalt Coated or Bare Steel Tank Material: Piping Material: **Unprotected Steel Overfill Installed:** No Installed Spill Protection: No Cathodic Protection Method: No Compartment: Ν Latitude: Not reported Longitude: Not reported

WACO SCAFFOLDING AND EQUIPMENT RCRA NonGen / NLR 1004802057 940 JEFFERSON RD FINDS WVD092271998 CHARLESTON, WV 25309 Site 2 of 2 in cluster B RCRA NonGen / NLR: **Relative:** Date form received by agency: 01/05/2007 Lower WACO SCAFFOLDING AND EQUIPMENT Facility name: Actual: Facility address: 940 JEFFERSON RD 583 ft. CHARLESTON, WV 25309 EPA ID: WVD092271998 Contact: GREG NUNN 940 JEFFERSON RD Contact address: CHARLESTON, WV 25309 Contact country: US Contact telephone: 304-744-4791 Contact email: Not reported EPA Region: 03 Land type: Private Classification: Non-Generator Description: Handler: Non-Generators do not presently generate hazardous waste Owner/Operator Summary: Owner/operator name: OPERNAME Owner/operator address: OPERSTREET OPERCITY, AK 99999 Owner/operator country: Not reported Owner/operator telephone: (215) 555-1212 Legal status: Private Owner/Operator Type: Operator Owner/Op start date: Not reported Owner/Op end date: Not reported Owner/operator name: REVCO D S INC Owner/operator address: OWNERSTREET OWNERCITY, AK 99999

Database(s)

EDR ID Number EPA ID Number

WACO SCAFFOLDING AND EQU	PMENT (Continued)
Owner/operator country:	Not reported
Owner/operator telephone:	(215) 555-1212
Legal status:	Private
Owner/Operator Type:	Owner
Owner/Op start date:	Not reported
Owner/Op end date:	Not reported
Handler Activities Summary: U.S. importer of hazardous wa Mixed waste (haz. and radioad Recycler of hazardous waste: Transporter of hazardous wass Treater, storer or disposer of H Underground injection activity: On-site burner exemption: Furnace exemption: Used oil fuel burner: Used oil fuel burner: Used oil processor: User oil refiner: Used oil fuel marketer to burnet Used oil Specification marketer Used oil transfer facility: Used oil transporter:	ctive): No No te: No HW: No No No No No No No er: No
Historical Generators: Date form received by agency Site name: Classification:	WACO SCAFFOLDING AND EQUIPMENT Conditionally Exempt Small Quantity Generator
. Waste code:	D001
. Waste name:	IGNITABLE WASTE
Date form received by agency	: 12/29/1986
Site name:	WACO SCAFFOLDING AND EQUIPMENT
Classification:	Conditionally Exempt Small Quantity Generator
. Waste code:	D001
. Waste name:	IGNITABLE WASTE
Facility Has Received Notices of Regulation violated: Area of violation: Date violation determined: Date achieved compliance: Violation lead agency: Enforcement action date: Enf. disposition status: Enf. disposition status: Enf. disp. status date: Enforcement lead agency: Proposed penalty amount: Final penalty amount: Paid penalty amount:	Violations: FR - 40CFR279.22 Used Oil - Processors and Re-refiners 07/15/2004 08/09/2004 State WRITTEN INFORMAL 07/15/2004 Not reported Not reported Not reported Not reported Not reported Not reported Not reported Not reported
Regulation violated:	FR - 40CFR279.22(c)(1)
Area of violation:	Used Oil - Processors and Re-refiners

Database(s)

EDR ID Number EPA ID Number

RMAL VALUATION INSPECT ssors and Re-refiners VALUATION INSPECT	5		
ssors and Re-refiners	5		
ssors and Re-refiners	5		
ssors and Re-refiners	5		
ssors and Re-refiners	5		
VALUATION INSPECT			
	CTION ON-		
	CTION ON-		
sors and Re-refiners		1-211F	
	3		
ation system that suppr		Resource	
	nnnne tha k	Resource	
			of
facilities that generate	through the	e tracking of	of
o facilities that generate hazardous waste. RCR	through the ate, transpo	e tracking of oort,	
	through the ate, transpo CRAInfo allo	e tracking of oort, Illows RCRA	
			ation system that supports the Resource ct (RCRA) program through the tracking c

# C5 MAACO AUTO PAINT

4126 KANAWHA TPK < 1/8 SOUTH CHARLESTON, WV 25309 1 ft.

Site 1 of 2 in cluster C

Relative:	RCRA NonGen / NLR:	
Lower	Date form received by ag	ency:07/14/1989
	Facility name:	MAACO AUTO PAINT
Actual:	Facility address:	4126 KANAWHA TPK
608 ft.		SOUTH CHARLESTON, WV 25309
	EPA ID:	WVD982697153
	Contact:	JOE WALLACE
	Contact address:	4126 KANAWHA TPK
		SOUTH CHARLESTON, WV 25309
	Contact country:	US
	Contact telephone:	(304) 766-6155
	Contact email:	Not reported
	EPA Region:	03
	Classification:	Non-Generator

RCRA NonGen / NLR 1000174941 FINDS WVD982697153

Database(s)

EDR ID Number EPA ID Number

# N

MAACO AUTO PAINT (Continued	d)	1000174941
Description:	Handler: Non-Generators do not presently generate hazardous waste	
Owner/Operator Summary:		
Owner/operator name:	MAACCO AUTO PAINT	
Owner/operator address:	OWNERSTREET OWNERCITY, AK 99999	
Owner/operator country:	Not reported	
Owner/operator telephone:	(215) 555-1212	
Legal status:	Private	
Owner/Operator Type:	Owner	
Owner/Op start date:	Not reported	
Owner/Op end date:	Not reported	
	OPENNAME	
Owner/operator name:	OPERNAME	
Owner/operator address:	OPERSTREET	
	OPERCITY, AK 99999	
Owner/operator country:	Not reported	
Owner/operator telephone:	(215) 555-1212	
Legal status:	Private	
Owner/Operator Type:	Operator	
Owner/Op start date:	Not reported	
Owner/Op end date:	Not reported	
Handler Activities Summary: U.S. importer of hazardous wa Mixed waste (haz. and radioa Recycler of hazardous waste: Transporter of hazardous wass Treater, storer or disposer of I Underground injection activity On-site burner exemption: Furnace exemption: Used oil fuel burner: Used oil fuel burner: Used oil processor: User oil refiner: Used oil fuel marketer to burn Used oil Specification marketer Used oil specification marketer Used oil transfer facility: Used oil transporter: Violation Status: FINDS:	ctive): No No ste: No HW: No : No No No No No No No	
	11000555050	
Registry ID:	110005556950	
Conservatio	ation System is a national information system that supports the Resource on and Recovery Act (RCRA) program through the tracking of activities related to facilities that generate, transport,	

and treat, store, or dispose of hazardous waste. RCRAInfo allows RCRA program staff to track the notification, permit, compliance, and corrective action activities required under RCRA.

Actual: 604 ft.

EPA ID:

Mailing address:

MAP FINDINGS

Database(s)

EDR ID Number EPA ID Number

C6	PROCUREMENT DIV - STATE PO 4124 KANAWHA TPKE	LICE	WV UST	U003760804 N/A
< 1/8 1 ft.	SOUTH CHARLESTON, WV 2530	9		
	Site 2 of 2 in cluster C			
Relative: Lower	UST: Facility ID:	2002356		
	Owner:	WV DEPARTMENT OF PUBLIC SAFETY		
Actual: 607 ft.	Owner Address: Owner Address 2:	ATTN: SERGEANT LAWRENCE 4124 KANAWHA TPKE		
	Owner City,St,Zip: Owner Telephone:	SOUTH CHARLESTON, WV 25309 1698 (304) 746-2136		
	Tank ID: <b>Tank Status:</b>	D1 Permanently Out of Service		
	Tank Substance:	Gasoline		
	Tank Capacity:	2000		
	Date Last Used:	01/01/1989		
	Date Closed:	02/17/1993		
	Closure Status:	Tank closed in place		
	Tank Material:	UnKnown		
	Piping Material:	Unprotected Steel		
	Overfill Installed:	No		
	Installed Spill Protection:	No		
	Cathodic Protection Method: Compartment:	No N		
	Latitude:	Not reported		
	Longitude:	Not reported		
	Longhado.			
	Tank ID:	D2		
	Tank Status:	Permanently Out of Service		
	Tank Substance:	Diesel		
	Tank Capacity:	3000		
	Date Last Used:	01/01/1989		
	Date Closed:	02/17/1993		
	Closure Status:	Tank closed in place		
	Tank Material:	UnKnown		
	Piping Material:	Unprotected Steel		
	Overfill Installed:	No		
	Installed Spill Protection:	No		
	Cathodic Protection Method:	No		
	Compartment:	N Not reported		
	Latitude: Longitude:	Not reported Not reported		
	Longitude.	Notreponed		
A7	WEST VIRGINIA STATE POLICE		RCRA NonGen / NLR	1000460374
	711 JEFFERSON RD	_	NJ MANIFEST	WVD988776753
< 1/8 1 ft.	SOUTH CHARLESTON, WV 2511	2		
	Site 3 of 4 in cluster A			
Relative:	RCRA NonGen / NLR:			
Lower	Date form received by agency	/:10/16/2006		
	Facility name:	WEST VIRGINIA STATE POLICE		
Actual:	Facility address:	711 JEFFERSON RD		
604 ft.		SOUTH CHARLESTON, WV 25112		

WVD988776753

PO BOX 727

SOUTH CHARLESTON, WV 25112

Database(s)

EDR ID Number EPA ID Number

# WEST VIRGINIA STATE POLICE (Continued)

1000460374

	INSTITUTE, WV 25112
Contact:	1ST SGT R L PURSLEY
Contact address:	725 JEFFERSON RD
Contact address.	SOUTH CHARLESTON, WV 25309
Contact country:	US
Contact country:	
Contact telephone:	304-746-2238
Contact email:	Not reported
EPA Region:	03
Land type:	State
Classification:	Non-Generator
Description:	Handler: Non-Generators do not presently generate hazardous waste
Owner/Operator Summary:	
Owner/operator name:	STATE OF WEST VIRGINIA
Owner/operator address:	711 JEFFERSON AVE
	SOUTH CHARLESTON, WV 25112
Owner/operator country:	
	Not reported
Owner/operator telephone:	(304) 746-2205
Legal status:	State
Owner/Operator Type:	Owner
Owner/Op start date:	Not reported
Owner/Op end date:	Not reported
Owner/operator name:	OPERNAME
Owner/operator address:	OPERSTREET
	OPERCITY, AK 99999
Owner/operator country:	Not reported
Owner/operator telephone:	(215) 555-1212
Legal status:	State
Owner/Operator Type:	Operator
Owner/Op start date:	Not reported
Owner/Op end date:	Not reported
Handler Activities Summary:	anta. Na
U.S. importer of hazardous wa	
Mixed waste (haz. and radioa	
Recycler of hazardous waste:	
Transporter of hazardous was	
Treater, storer or disposer of I	HW: No
Underground injection activity	: No
On-site burner exemption:	No
Furnace exemption:	No
Used oil fuel burner:	No
Used oil processor:	No
User oil refiner:	No
Used oil fuel marketer to burn	
Used oil Specification markete	
Used oil transfer facility:	No
Used oil transporter:	No
Historical Generators:	
Date form received by agency	r:05/01/2006
Site name:	WEST VIRGINIA STATE POLICE
Classification:	Small Quantity Generator

Date form received by agency: 02/14/1991

Database(s)

EDR ID Number EPA ID Number

Site name: Classification:	WEST VIRGINIA STATE POLICE Small Quantity Generator
Violation Status:	No violations found
valuation Action Summary:	
Evaluation date:	12/03/2002
Evaluation:	COMPLIANCE ASSISTANCE VISIT
Area of violation:	Not reported
Date achieved compliance:	Not reported
Evaluation lead agency:	State
J MANIFEST:	
EPA ld:	WVD988776753
Mail Address:	PO BOX 727
Mail City/State/Zip:	INSTITUTE, WV 25112
Facility Phone:	Not reported
Emergency Phone:	Not reported
Contact:	1ST SGT R L PURSLEY
Comments:	Not reported
SIC Code:	Not reported
County:	WV039
Municipal: Previous EPA Id:	Not reported
Gen Flag:	Not reported Not reported
Trans Flag:	Not reported
TSDF Flag:	Not reported
Name Change:	Not reported
Date Change:	Not reported
lanifest:	·
Manifest Number:	000200194VES
EPA ID:	WVD988776753
Date Shipped:	05/19/2009
TSDF EPA ID:	NJD980536593
Transporter EPA ID:	NJD080631369
Transporter 2 EPA ID:	NYD980769947
Transporter 3 EPA ID:	NJD080631369
Transporter 4 EPA ID:	NJD000692061
Transporter 5 EPA ID:	Not reported
Transporter 6 EPA ID:	Not reported
Transporter 7 EPA ID:	Not reported
Transporter 8 EPA ID:	Not reported
Transporter 10 EPA ID:	Not reported
Date Trans1 Transported Was	
Date Trans2 Transported Was	
Date Trans3 Transported Was Date Trans4 Transported Was	
Date Trans5 Transported Was	
Date Trans6 Transported Was	
Date Transo Transported Was	•
Date Trans8 Transported Was	•
Date Trans9 Transported Was	
Date Trans10 Transported Wa	· · · · · · · · · · · · · · · · · · ·
Date TSDF Received Waste:	06/04/2009
TSDF EPA Facility Name:	Not reported
QTY Units:	Not reported

Database(s)

EDR ID Number EPA ID Number

#### WEST VIRGINIA STATE POLICE (Continued)

Transporter-1 Date: Not reported Not reported Waste SEQ ID: Waste Type Code 2: Not reported Waste Type Code 3: Not reported Waste Type Code 4: Not reported Waste Type Code 5: Not reported Waste Type Code 6: Not reported Date Accepted: Not reported Manifest Discrepancy Type: Not reported Data Entry Number: Not reported INSTITUTE, WV 25112 Was Load Rejected: Reason Load Was Rejected: Not reported Waste: Manifest Year: 2009 New Jersey Manifest Data Waste Code: D002 H141 Hand Code: 2 P Quantity: Manifest Year: 2009 New Jersey Manifest Data Waste Code: D001 Hand Code: H141 Quantity: 2 P Manifest Year: 2009 New Jersey Manifest Data Waste Code: D002 Hand Code: H141 Quantity: 40 P Manifest Year: 2009 New Jersey Manifest Data F003 Waste Code: Hand Code: H141 Quantity: 150 P Manifest Year: 2009 New Jersey Manifest Data Waste Code: D002 Hand Code: H141 Quantity: 4 P Manifest Year: 2009 New Jersey Manifest Data Waste Code: D002 Hand Code: H141 Quantity: 5 P Manifest Year: 2009 New Jersey Manifest Data Waste Code: D001 Hand Code: H141 Quantity: 5 P Manifest Year: 2009 New Jersey Manifest Data Waste Code: D022 Hand Code: H141 Quantity: 10 P

Distance Elevation	Site	Database(s)	EDR ID Number EPA ID Number
A8	CO B HEADQUARTERS SO CHA 711 JEFFERSON RD	S ST POL WV UST	U003760798 N/A
< 1/8	SOUTH CHARLESTON, WV 2530	9	-
1 ft.	Site 4 of 4 in cluster A		
Relative:	UST:		
Lower	Facility ID:	2002293	
Actual:	Owner: Owner Address:	WV DEPARTMENT OF PUBLIC SAFETY	
604 ft.	Owner Address 2:	ATTN: SERGEANT LAWRENCE 4124 KANAWHA TPKE	
	Owner City,St,Zip:	SOUTH CHARLESTON, WV 25309 1698	
	Owner Telephone:	(304) 746-2136	
	Tank ID:	D1	
	Tank Status:	Permanently Out of Service	
	Tank Substance:	Gasoline	
	Tank Capacity: Date Last Used:	10000 10/01/1992	
	Date Closed:	10/07/1992	
	Closure Status:	Tank removed from ground	
	Tank Material:	Asphalt Coated or Bare Steel	
	Piping Material: Overfill Installed:	Unprotected Steel No	
	Installed Spill Protection:	No	
	Cathodic Protection Method:	No	
	Compartment:	N	
	Latitude: Longitude:	Not reported Not reported	
	Longitudo.		
D9	7-ELEVEN #35929	RCRA-CESQG	1010339498
53	1111 JEFFERSON RD	KONA-OLOGO	WVR000516773
< 1/8 1 ft.	SOUTH CHARLESTON, WV 2530	9	
т п.	Site 1 of 5 in cluster D		
Relative:	RCRA-CESQG:		
Lower	Date form received by agency		
Actual		7-ELEVEN #35929	
Actual: 635 ft.	Facility address:	1111 JEFFERSON RD SOUTH CHARLESTON, WV 25309	
	EPA ID:	WVR000516773	
	Mailing address:	PO BOX 711	
		ATTN: GASOLINE COMPLIANCE	
	Contact:	DALLAS, TX 25309 SUZANNE P SCHWEIKART	
	Contact address:	PO BOX 711 ATTN: GASOLINE COMPLIANCE	
	_	DALLAS, TX 25309	
	Contact country: Contact telephone:	US 757-201-0823	
	Contact email:	SUZANNE.SCHWEIKART@7-11.COM	
	EPA Region:	03	
	Classification:	Conditionally Exempt Small Quantity Generator	
	Description:	Handler: generates 100 kg or less of hazardous waste per calendar month, and accumulates 1000 kg or less of hazardous waste at any time;	
		or generates 1 kg or less of acutely hazardous waste per calendar	
		month, and accumulates at any time: 1 kg or less of acutely hazardous	
		waste; or 100 kg or less of any residue or contaminated soil, waste or	
		other debris resulting from the cleanup of a spill, into or on any land or water, of acutely hazardous waste; or generates 100 kg or less	

EDR ID Number Database(s) EPA ID Number

7-ELEVEN #35929 (Continued)	
	of any residue or contaminated soil, waste or other debris resulting from the cleanup of a spill, into or on any land or water, of acutely hazardous waste during any calendar month, and accumulates at any time: 1 kg or less of acutely hazardous waste; or 100 kg or less of any residue or contaminated soil, waste or other debris resulting from the cleanup of a spill, into or on any land or water, of acutely hazardous waste
Owner/Operator Summary:	
Owner/operator name:	SUZANNE PARKER SCHWEIKART
Owner/operator address:	Not reported WV
Owner/operator country:	US
Owner/operator telephone:	Not reported
Legal status:	Private
Owner/Operator Type:	Operator
Owner/Op start date:	09/14/2012
Owner/Op end date:	Not reported
Owner/operator name:	JEFFERSON PLAZA LIMITED PARTNERSHIP
Owner/operator address:	1226 STAUNTON RD
	CHARLESTON, WV 25314
Owner/operator country:	US
Owner/operator telephone:	304-345-2134
Legal status:	Private
Owner/Operator Type:	Owner
Owner/Op start date:	03/14/2006
Owner/Op end date:	Not reported
Handlar Activitian Summany	
Handler Activities Summary:	vooto: No
U.S. importer of hazardous w	
Mixed waste (haz. and radioa	,
Recycler of hazardous waste	
Transporter of hazardous wa	
Treater, storer or disposer of	
Underground injection activity	
On-site burner exemption:	No
Furnace exemption: Used oil fuel burner:	No No
Used oil processor:	No
User oil refiner:	No
Used oil fuel marketer to burr	
Used oil Specification market	
Used oil transfer facility:	No
Used oil transporter:	No
Historical Generators:	11/22/2212
Date form received by agenc	
Site name:	PRIMA MARKETING LLC STORE #5516
Classification:	Conditionally Exempt Small Quantity Generator
Date form received by agenc	
Site name:	PRIMA MARKETING LLC STORE #5516
Classification:	Conditionally Exempt Small Quantity Generator

Date form received by agency: 09/10/2007

Map ID Direction	L	MAP FINDINGS		
Distance Elevation	Site		Database(s)	EDR ID Number EPA ID Number
	7-ELEVEN #35929 (Continued	3)		1010339498
	Site name:	PRIMA MARKETING LLC STORE #5516		
	Classification:	Conditionally Exempt Small Quantity Generator		
	Date form received by age			
	Site name: Classification:	PRIMA MARKETING LLC STORE#5516 Conditionally Exempt Small Quantity Generator		
	Classification.	Conditionally Exempt Ontail Quantity Concrator		
	Violation Status:	No violations found		
D10			WV LUST	U000677692
	PUBLIC WORKS STREET DEF 1101-03 JEFFERSON RD	-ARTMENT	WV L031	N/A
< 1/8	CHARLESTON, WV			
1 ft.	Site 2 of 5 in cluster D			
Deletive	LUST:			
Relative: Lower	Facility ID:	2-002240		
Actual	Leak Number:	99-020		
Actual: 629 ft.	Priority: Project Manager:	Groundwater but no known drinking water contamination Long, Dave		
	Confirmed Release Date:	•		
	Cleanup Initiated Date:	02/05/1999		
	Cleanup Complete Date: EDR Link ID:	12/08/2008 2-002240		
54				4040400040
D11	HERTZ EQUIPMENT RENTAL	RCR	A NonGen / NLR	1012189640 WVR000008581
< 1/8	HERTZ EQUIPMENT RENTAL 1000 KRAMER ST CHARLESTON, WV 25309	RCR	A NonGen / NLR	
	1000 KRAMER ST CHARLESTON, WV 25309	RCR	A NonGen / NLR	
< 1/8 1 ft.	1000 KRAMER ST CHARLESTON, WV 25309 Site 3 of 5 in cluster D	RCR	A NonGen / NLR	
< 1/8 1 ft. Relative:	1000 KRAMER ST CHARLESTON, WV 25309 Site 3 of 5 in cluster D RCRA NonGen / NLR:		A NonGen / NLR	
< 1/8 1 ft. Relative: Lower	1000 KRAMER ST CHARLESTON, WV 25309 Site 3 of 5 in cluster D RCRA NonGen / NLR: Date form received by age Facility name:	ency: 07/15/2004 HERTZ EQUIPMENT RENTAL	A NonGen / NLR	
< 1/8 1 ft. Relative: Lower Actual:	1000 KRAMER ST CHARLESTON, WV 25309 Site 3 of 5 in cluster D RCRA NonGen / NLR: Date form received by age	ency: 07/15/2004 HERTZ EQUIPMENT RENTAL 1000 KRAMER ST	A NonGen / NLR	
< 1/8 1 ft. Relative: Lower	1000 KRAMER ST CHARLESTON, WV 25309 Site 3 of 5 in cluster D RCRA NonGen / NLR: Date form received by age Facility name:	ency: 07/15/2004 HERTZ EQUIPMENT RENTAL	A NonGen / NLR	
< 1/8 1 ft. Relative: Lower Actual:	1000 KRAMER ST CHARLESTON, WV 25309 Site 3 of 5 in cluster D RCRA NonGen / NLR: Date form received by age Facility name: Facility address: EPA ID: Contact:	ency: 07/15/2004 HERTZ EQUIPMENT RENTAL 1000 KRAMER ST CHARLESTON, WV 25309 WVR000008581 JEREMY JOHNSON	A NonGen / NLR	
< 1/8 1 ft. Relative: Lower Actual:	1000 KRAMER ST CHARLESTON, WV 25309 Site 3 of 5 in cluster D RCRA NonGen / NLR: Date form received by age Facility name: Facility address: EPA ID:	ency: 07/15/2004 HERTZ EQUIPMENT RENTAL 1000 KRAMER ST CHARLESTON, WV 25309 WVR000008581 JEREMY JOHNSON 1000 KRAMER ST	A NonGen / NLR	
< 1/8 1 ft. Relative: Lower Actual:	1000 KRAMER ST CHARLESTON, WV 25309 Site 3 of 5 in cluster D RCRA NonGen / NLR: Date form received by age Facility name: Facility address: EPA ID: Contact:	ency: 07/15/2004 HERTZ EQUIPMENT RENTAL 1000 KRAMER ST CHARLESTON, WV 25309 WVR000008581 JEREMY JOHNSON	A NonGen / NLR	
< 1/8 1 ft. Relative: Lower Actual:	1000 KRAMER ST CHARLESTON, WV 25309 Site 3 of 5 in cluster D RCRA NonGen / NLR: Date form received by age Facility name: Facility address: EPA ID: Contact: Contact address: Contact country: Contact telephone:	ency: 07/15/2004 HERTZ EQUIPMENT RENTAL 1000 KRAMER ST CHARLESTON, WV 25309 WVR000008581 JEREMY JOHNSON 1000 KRAMER ST CHARLESTON, WV 25309 US (304) 744-7368	A NonGen / NLR	
< 1/8 1 ft. Relative: Lower Actual:	1000 KRAMER ST CHARLESTON, WV 25309 Site 3 of 5 in cluster D RCRA NonGen / NLR: Date form received by age Facility name: Facility address: EPA ID: Contact: Contact address: Contact country: Contact clephone: Contact email:	ency: 07/15/2004 HERTZ EQUIPMENT RENTAL 1000 KRAMER ST CHARLESTON, WV 25309 WVR000008581 JEREMY JOHNSON 1000 KRAMER ST CHARLESTON, WV 25309 US (304) 744-7368 Not reported	A NonGen / NLR	
< 1/8 1 ft. Relative: Lower Actual:	1000 KRAMER ST CHARLESTON, WV 25309 Site 3 of 5 in cluster D RCRA NonGen / NLR: Date form received by age Facility name: Facility address: EPA ID: Contact: Contact address: Contact country: Contact country: Contact telephone: Contact email: EPA Region:	ency: 07/15/2004 HERTZ EQUIPMENT RENTAL 1000 KRAMER ST CHARLESTON, WV 25309 WVR000008581 JEREMY JOHNSON 1000 KRAMER ST CHARLESTON, WV 25309 US (304) 744-7368 Not reported 03	A NonGen / NLR	
< 1/8 1 ft. Relative: Lower Actual:	1000 KRAMER ST CHARLESTON, WV 25309 Site 3 of 5 in cluster D RCRA NonGen / NLR: Date form received by age Facility name: Facility address: EPA ID: Contact: Contact address: Contact country: Contact country: Contact telephone: Contact telephone: Contact email: EPA Region: Land type:	ency: 07/15/2004 HERTZ EQUIPMENT RENTAL 1000 KRAMER ST CHARLESTON, WV 25309 WVR000008581 JEREMY JOHNSON 1000 KRAMER ST CHARLESTON, WV 25309 US (304) 744-7368 Not reported	A NonGen / NLR	
< 1/8 1 ft. Relative: Lower Actual:	1000 KRAMER ST CHARLESTON, WV 25309 Site 3 of 5 in cluster D RCRA NonGen / NLR: Date form received by age Facility name: Facility address: EPA ID: Contact: Contact address: Contact country: Contact country: Contact telephone: Contact email: EPA Region:	ency: 07/15/2004 HERTZ EQUIPMENT RENTAL 1000 KRAMER ST CHARLESTON, WV 25309 WVR000008581 JEREMY JOHNSON 1000 KRAMER ST CHARLESTON, WV 25309 US (304) 744-7368 Not reported 03 Private		
< 1/8 1 ft. Relative: Lower Actual:	1000 KRAMER ST CHARLESTON, WV 25309 Site 3 of 5 in cluster D RCRA NonGen / NLR: Date form received by age Facility name: Facility address: EPA ID: Contact: Contact address: Contact country: Contact country: Contact telephone: Contact telephone: Contact telephone: Contact email: EPA Region: Land type: Classification: Description:	ency: 07/15/2004 HERTZ EQUIPMENT RENTAL 1000 KRAMER ST CHARLESTON, WV 25309 WVR000008581 JEREMY JOHNSON 1000 KRAMER ST CHARLESTON, WV 25309 US (304) 744-7368 Not reported 03 Private Non-Generator		
< 1/8 1 ft. Relative: Lower Actual:	1000 KRAMER ST CHARLESTON, WV 25309 Site 3 of 5 in cluster D RCRA NonGen / NLR: Date form received by age Facility name: Facility address: EPA ID: Contact: Contact address: Contact country: Contact ddress: Contact telephone: Contact telephone: Contact telephone: Contact email: EPA Region: Land type: Classification: Description:	ency: 07/15/2004 HERTZ EQUIPMENT RENTAL 1000 KRAMER ST CHARLESTON, WV 25309 WVR000008581 JEREMY JOHNSON 1000 KRAMER ST CHARLESTON, WV 25309 US (304) 744-7368 Not reported 03 Private Non-Generator		
< 1/8 1 ft. Relative: Lower Actual:	1000 KRAMER ST CHARLESTON, WV 25309 Site 3 of 5 in cluster D RCRA NonGen / NLR: Date form received by age Facility name: Facility address: EPA ID: Contact: Contact address: Contact country: Contact country: Contact telephone: Contact telephone: Contact telephone: Contact email: EPA Region: Land type: Classification: Description:	ency: 07/15/2004 HERTZ EQUIPMENT RENTAL 1000 KRAMER ST CHARLESTON, WV 25309 WVR000008581 JEREMY JOHNSON 1000 KRAMER ST CHARLESTON, WV 25309 US (304) 744-7368 Not reported 03 Private Non-Generator Handler: Non-Generators do not presently generate ha A 1 RENTAL 1000 KRAMER ST		
< 1/8 1 ft. Relative: Lower Actual:	1000 KRAMER ST CHARLESTON, WV 25309 Site 3 of 5 in cluster D RCRA NonGen / NLR: Date form received by age Facility name: Facility address: EPA ID: Contact: Contact address: Contact country: Contact telephone: Contact telephone: Contact telephone: Contact telephone: Contact email: EPA Region: Land type: Classification: Description: Owner/Operator Summary: Owner/operator name: Owner/operator address:	ency: 07/15/2004 HERTZ EQUIPMENT RENTAL 1000 KRAMER ST CHARLESTON, WV 25309 WVR000008581 JEREMY JOHNSON 1000 KRAMER ST CHARLESTON, WV 25309 US (304) 744-7368 Not reported 03 Private Non-Generator Handler: Non-Generators do not presently generate ha A 1 RENTAL 1000 KRAMER ST CHARLESTON, WV 25309		
< 1/8 1 ft. Relative: Lower Actual:	1000 KRAMER ST CHARLESTON, WV 25309 Site 3 of 5 in cluster D RCRA NonGen / NLR: Date form received by age Facility name: Facility address: EPA ID: Contact: Contact address: Contact address: Contact country: Contact telephone: Contact telephone: Contact email: EPA Region: Land type: Classification: Description: Owner/Operator Summary: Owner/operator address:	ency: 07/15/2004 HERTZ EQUIPMENT RENTAL 1000 KRAMER ST CHARLESTON, WV 25309 WVR000008581 JEREMY JOHNSON 1000 KRAMER ST CHARLESTON, WV 25309 US (304) 744-7368 Not reported 03 Private Non-Generator Handler: Non-Generators do not presently generate ha A 1 RENTAL 1000 KRAMER ST CHARLESTON, WV 25309 Not reported		
< 1/8 1 ft. Relative: Lower Actual:	1000 KRAMER ST CHARLESTON, WV 25309 Site 3 of 5 in cluster D RCRA NonGen / NLR: Date form received by age Facility name: Facility address: EPA ID: Contact: Contact address: Contact address: Contact country: Contact telephone: Contact telephone: Contact email: EPA Region: Land type: Classification: Description: Owner/Operator Summary: Owner/operator name: Owner/operator address:	ency: 07/15/2004 HERTZ EQUIPMENT RENTAL 1000 KRAMER ST CHARLESTON, WV 25309 WVR000008581 JEREMY JOHNSON 1000 KRAMER ST CHARLESTON, WV 25309 US (304) 744-7368 Not reported 03 Private Non-Generator Handler: Non-Generators do not presently generate ha A 1 RENTAL 1000 KRAMER ST CHARLESTON, WV 25309 Not reported : (304) 744-7368		
< 1/8 1 ft. Relative: Lower Actual:	1000 KRAMER ST CHARLESTON, WV 25309 Site 3 of 5 in cluster D RCRA NonGen / NLR: Date form received by age Facility name: Facility address: EPA ID: Contact: Contact address: Contact address: Contact country: Contact telephone: Contact telephone: Contact email: EPA Region: Land type: Classification: Description: Owner/Operator Summary: Owner/Operator name: Owner/operator address: Owner/operator country: Owner/operator country: Owner/operator telephone Legal status:	ency: 07/15/2004 HERTZ EQUIPMENT RENTAL 1000 KRAMER ST CHARLESTON, WV 25309 WVR000008581 JEREMY JOHNSON 1000 KRAMER ST CHARLESTON, WV 25309 US (304) 744-7368 Not reported 03 Private Non-Generator Handler: Non-Generators do not presently generate ha A 1 RENTAL 1000 KRAMER ST CHARLESTON, WV 25309 Not reported		
< 1/8 1 ft. Relative: Lower Actual:	1000 KRAMER ST CHARLESTON, WV 25309 Site 3 of 5 in cluster D RCRA NonGen / NLR: Date form received by age Facility name: Facility address: EPA ID: Contact: Contact address: Contact address: Contact country: Contact telephone: Contact telephone: Contact email: EPA Region: Land type: Classification: Description: Owner/Operator Summary: Owner/operator name: Owner/operator address:	ency: 07/15/2004 HERTZ EQUIPMENT RENTAL 1000 KRAMER ST CHARLESTON, WV 25309 WVR000008581 JEREMY JOHNSON 1000 KRAMER ST CHARLESTON, WV 25309 US (304) 744-7368 Not reported 03 Private Non-Generator Handler: Non-Generators do not presently generate ha A 1 RENTAL 1000 KRAMER ST CHARLESTON, WV 25309 Not reported : (304) 744-7368 Private		

Cleanup Complete Date: Not reported

Confirmed Release Date: 04/17/2007

2-002409

2-002409

Long, Dave

Not reported

Not reported

2-002409

Soil contamination only

07-020

EDR Link ID:

Leak Number:

EDR Link ID:

Project Manager:

Cleanup Initiated Date:

Cleanup Complete Date:

Facility ID:

Priority:

MAP FINDINGS

Database(s)

EDR ID Number EPA ID Number

	HERTZ EQUIPMENT RENTAL (	Continued)	1012189640
	Owner/Op end date:	Not reported	
	Handler Activities Summary: U.S. importer of hazardous Mixed waste (haz. and radio Recycler of hazardous wast Transporter of hazardous wast Treater, storer or disposer o Underground injection activi On-site burner exemption: Furnace exemption: Used oil fuel burner: Used oil fuel burner: Used oil processor: User oil refiner: Used oil fuel marketer to bu Used oil Specification market Used oil specification market	vaste: No active): No e: No aste: No f HW: No ry: No No No No No No No No No No	
	Used oil transporter:	No	
	Historical Generators: Date form received by agen Site name: Classification: Violation Status:	cy: 04/07/1997 A 1 RENTAL Conditionally Exempt Small Quantity Generator No violations found	
	Evaluation Action Summary: Evaluation date: Evaluation: Area of violation: Date achieved compliance: Evaluation lead agency:	07/15/2004 COMPLIANCE EVALUATION INSPECTION ON-SITE Not reported Not reported State	
12 < 1/8 1 ft.	7-ELEVEN 35929 1111 JEFFERSON RD PLAZA SOUTH CHARLESTON, WV 253	W	/ LUST U003997029 /V UST N/A urance
Relative: Lower Actual: 666 ft.	Leak Number: 6 Priority: 5 Project Manager: 6 Confirmed Release Date: 6	-002409 8-038 soil contamination only ong, Dave 4/29/1988 4/30/1988	

Database(s)

EDR ID Number **EPA ID Number** 

#### 7-ELEVEN 35929 (Continued)

UST:

Facility ID: Owner: **Owner Address:** Owner Address 2: Owner City,St,Zip:

2002409
7-ELEVEN INC
ATTN: GASOLINE ACCOUNTING
PO BOX 711
DALLAS, TX 75221 0711

Tank ID: 1 **Tank Status: Currently in Use** Tank Substance: Gasoline 10000 Tank Capacity: Date Last Used: Not reported Date Closed: Not reported **Closure Status:** Not listed Tank Material: **Fiberglass Reinforced Plastic** Flexible Plastic - Single Walled Piping Material: Overfill Installed: Yes Installed Spill Protection: Yes Cathodic Protection Method: Yes Compartment: Ν Latitude: 38.34425000000002 Longitude: 81.70505500000002

#### Tank ID:

**Tank Status:** 

Tank Substance:

Tank Capacity:

Date Last Used:

Date Closed: Closure Status:

Tank Material:

Compartment:

Latitude:

Longitude:

Piping Material: **Overfill Installed:** 

Installed Spill Protection:

2 **Currently in Use** Gasoline 10000 Not reported Not reported Not listed Fiberglass Reinforced Plastic Flexible Plastic - Single Walled Yes Yes Cathodic Protection Method: Yes Ν 38.34425000000002 81.70505500000002

Tank ID: 3 Tank Status: **Currently in Use** Tank Substance: Gasoline Tank Capacity: 8000 Date Last Used: Not reported Date Closed: Not reported **Closure Status:** Not listed **Fiberglass Reinforced Plastic** Tank Material: Flexible Plastic - Single Walled **Piping Material:** Overfill Installed: Yes Installed Spill Protection: Yes Cathodic Protection Method: Yes Compartment: Ν Latitude: 38.34425000000002 Longitude: 81.70505500000002

Database(s)

EDR ID Number **EPA ID Number** 

#### 7-ELEVEN 35929 (Continued)

Tank ID: **Tank Status:** Tank Substance: Tank Capacity: Date Last Used: Date Closed: Closure Status: Tank Material: Piping Material: Overfill Installed: Installed Spill Protection: Cathodic Protection Method: Compartment: Latitude: Longitude:

# 4 **Currently in Use** Diesel 6000 Not reported Not reported Not listed **Fiberglass Reinforced Plastic** Flexible Plastic - Single Walled Yes Yes Yes Ν 38.34425000000002 81.70505500000002

# D1

D2

Tank Status:	Permanently Out of Service
Tank Substance:	Gasoline
Tank Capacity:	10000
Date Last Used:	10/10/1994
Date Closed:	10/10/1994
Closure Status:	Tank removed from ground
Tank Material:	Cathodically Protected Steel
Piping Material:	Unprotected Steel
Overfill Installed:	No
Installed Spill Protection:	No
Cathodic Protection Method:	No
Compartment:	Ν
Latitude:	38.34425000000002
Longitude:	81.70505500000002

### Tank ID:

Tank ID:

Tank Status: Tank Substance: Tank Capacity: Date Last Used: Date Closed: Closure Status: Tank Material: Piping Material: Overfill Installed: Installed Spill Protection: Cathodic Protection Method: Compartment: Latitude: Longitude:

## Permanently Out of Service Gasoline 8000 10/10/1994 10/10/1994 Tank removed from ground Cathodically Protected Steel **Unprotected Steel** No No No Ν 38.34425000000002 81.70505500000002

Tank ID: Tank Status: Tank Substance: Tank Capacity: Date Last Used: Date Closed:

D3 Permanently Out of Service Gasoline 6000 10/10/1994 10/10/1994

Database(s)

EDR ID Number EPA ID Number

#### 7-ELEVEN 35929 (Continued) U003997029 **Closure Status:** Tank removed from ground Cathodically Protected Steel Tank Material: Piping Material: Unprotected Steel Overfill Installed: No Installed Spill Protection: No Cathodic Protection Method: No Compartment: Ν Latitude: 38.34425000000002 Longitude: 81.70505500000002 WV Financial Assurance: Policy: USC 3511205-09 Id #: 2-002409 Owner Name: 7-ELEVEN INC Owner Address: ATTN: GASOLINE ACCOUNTING Owner Address: PO BOX 711 Owner City: DALLAS Owner State: ТΧ Owner Zip: 75221 Owner Phone: Not reported Tank Id #: 4 Tank Capacity: 6000 Begin Date: 10/01/2009 End Date: 10/01/2010 Cancel Date: Not reported Policy Name: ZURICH INSURANCE COMPANY Tank Material: **Fiberglass Reinforced Plastic** Tank Option: None Pipe Material: **Flexible Plastic** Double-Walled Pipe Option: Policy: G23879670 001 ld #: 2-002409 Owner Name: 7-ELEVEN INC ATTN: GASOLINE ACCOUNTING Owner Address: Owner Address: PO BOX 711 Owner City: DALLAS Owner State: ТΧ Owner Zip: 75221 Owner Phone: Not reported Tank Id #: 1 Tank Capacity: 10000 Begin Date: 10/01/2010 End Date: 10/01/2011 Cancel Date: Not reported ILLINOIS UNION INSURANCE COMPANY Policy Name: Tank Material: Fiberglass Reinforced Plastic Tank Option: None Pipe Material: **Flexible Plastic** Double-Walled Pipe Option: G23879670 001 Policy: ld #: 2-002409 Owner Name: 7-ELEVEN INC ATTN: GASOLINE ACCOUNTING Owner Address: Owner Address: PO BOX 711 Owner City: DALLAS

Database(s)

EDR ID Number EPA ID Number

# 7-ELEVEN 35929 (Continued)

Owner State:	TX
Owner Zip:	75221
Owner Phone:	Not reported
Tank Id #:	2
Tank Capacity:	10000
Begin Date:	10/01/2010
End Date:	10/01/2011
Cancel Date:	Not reported
Policy Name:	ILLINOIS UNION INSURANCE COMPANY
Tank Material:	Fiberglass Reinforced Plastic
Tank Option:	None
Pipe Material:	Flexible Plastic
Pipe Option:	None
Policy:	G23879670 001
Id #:	2-002409
Owner Name:	7-ELEVEN INC
Owner Address:	ATTN: GASOLINE ACCOUNTING
Owner Address:	PO BOX 711
Owner City:	DALLAS
Owner State:	TX
Owner Zip:	75221
Owner Phone:	Not reported
Tank Id #:	3
Tank Capacity:	8000
Begin Date:	10/01/2010
End Date:	10/01/2011
Cancel Date:	Not reported
Policy Name:	ILLINOIS UNION INSURANCE COMPANY
Tank Material:	Fiberglass Reinforced Plastic
Tank Option:	None
Pipe Material:	Flexible Plastic
Pipe Option:	Double-Walled
Policy:	G23879670 001
Id #:	2-002409
Owner Name:	7-ELEVEN INC
Owner Address:	ATTN: GASOLINE ACCOUNTING
Owner Address:	PO BOX 711
Owner City:	DALLAS
Owner State:	TX
Owner Zip:	75221
Owner Phone:	Not reported
Tank Id #:	4
Tank Capacity:	6000
Begin Date:	10/01/2010
End Date:	10/01/2011
Cancel Date:	Not reported
Policy Name:	ILLINOIS UNION INSURANCE COMPANY
Tank Material:	Fiberglass Reinforced Plastic
Tank Option:	None
Pipe Material:	Flexible Plastic
Pipe Option:	Double-Walled
Policy:	001235401
Id #:	2-002409
Owner Name:	7-ELEVEN INC

Database(s)

EDR ID Number EPA ID Number

### 7-ELEVEN 35929 (Continued)

Owner Address: ATTN: GASOLINE ACCOUNTING Owner Address: PO BOX 711 Owner City: DALLAS Owner State: ТΧ Owner Zip: 75221 Owner Phone: Not reported Tank Id #: 1 10000 Tank Capacity: Begin Date: 12/18/2012 End Date: 12/18/2013 Cancel Date: Not reported **IRONSHORE SPECIALTY INSURANCE CO** Policy Name: Tank Material: Fiberglass Reinforced Plastic Tank Option: None Pipe Material: **Flexible Plastic** Pipe Option: Double-Walled Policy: 001235401 Id #: 2-002409 Owner Name: 7-ELEVEN INC Owner Address: ATTN: GASOLINE ACCOUNTING Owner Address: PO BOX 711 Owner City: DALLAS Owner State: ТΧ 75221 Owner Zip: Not reported Owner Phone: Tank Id #: 2 Tank Capacity: 10000 Begin Date: 12/18/2012 12/18/2013 End Date: Cancel Date: Not reported Policy Name: **IRONSHORE SPECIALTY INSURANCE CO** Tank Material: **Fiberglass Reinforced Plastic** Tank Option: None Flexible Plastic Pipe Material: Pipe Option: None Policy: 001235401 2-002409 ld #: Owner Name: 7-ELEVEN INC ATTN: GASOLINE ACCOUNTING Owner Address: Owner Address: PO BOX 711 Owner City: DALLAS Owner State: ТΧ Owner Zip: 75221 Owner Phone: Not reported Tank Id #: 3 Tank Capacity: 8000 Begin Date: 12/18/2012 End Date: 12/18/2013 Cancel Date: Not reported **IRONSHORE SPECIALTY INSURANCE CO** Policy Name: Fiberglass Reinforced Plastic Tank Material: Tank Option: None Flexible Plastic Pipe Material: Pipe Option: Double-Walled

Database(s)

EDR ID Number EPA ID Number

#### 7-ELEVEN 35929 (Continued)

Policy: 001235401 ld #: 2-002409 Owner Name: 7-ELEVEN INC Owner Address: ATTN: GASOLINE ACCOUNTING Owner Address: PO BOX 711 Owner City: DALLAS Owner State: ТΧ Owner Zip: 75221 Owner Phone: Not reported Tank Id #: 4 Tank Capacity: 6000 Begin Date: 12/18/2012 End Date: 12/18/2013 Cancel Date: Not reported **IRONSHORE SPECIALTY INSURANCE CO** Policy Name: Tank Material: **Fiberglass Reinforced Plastic** Tank Option: None Flexible Plastic Pipe Material: Pipe Option: Double-Walled Policy: USC 3511205-09 ld #: 2-002409 Owner Name: 7-ELEVEN INC Owner Address: ATTN: GASOLINE ACCOUNTING Owner Address: PO BOX 711 Owner City: DALLAS **Owner State:** ТΧ Owner Zip: 75221 Owner Phone: Not reported Tank Id #: 3 8000 Tank Capacity: Begin Date: 10/01/2009 End Date: 10/01/2010 Cancel Date: Not reported ZURICH INSURANCE COMPANY Policy Name: Tank Material: Fiberglass Reinforced Plastic Tank Option: None Pipe Material: Flexible Plastic Pipe Option: **Double-Walled** Policy: USC 3511205-09 Id #: 2-002409 Owner Name: 7-ELEVEN INC ATTN: GASOLINE ACCOUNTING **Owner Address:** Owner Address: PO BOX 711 Owner City: DALLAS Owner State: ТΧ Owner Zip: 75221 Owner Phone: Not reported Tank Id #: 2 Tank Capacity: 10000 Begin Date: 10/01/2009 End Date: 10/01/2010 Cancel Date: Not reported ZURICH INSURANCE COMPANY Policy Name: Tank Material: **Fiberglass Reinforced Plastic** Tank Option: None

Database(s)

EDR ID Number EPA ID Number

# 7-ELEVEN 35929 (Continued)

Pipe Material:	Flexible Plastic
Pipe Option:	None
Policy:	USC 3511205-09
Id #:	2-002409
Owner Name:	7-ELEVEN INC
Owner Address:	ATTN: GASOLINE ACCOUNTING
Owner Address:	PO BOX 711
Owner City:	DALLAS
Owner State:	TX
Owner Zip:	75221
Owner Phone:	Not reported
Tank Id #:	1
Tank Capacity:	10000
Begin Date:	10/01/2009
End Date:	10/01/2010
Cancel Date:	Not reported
Policy Name:	ZURICH INSURANCE COMPANY
Tank Material:	Fiberglass Reinforced Plastic
Tank Option:	None
Pipe Material:	Flexible Plastic
Pipe Option:	Double-Walled
Policy: Id #: Owner Name: Owner Address: Owner Address: Owner City: Owner State: Owner Zip: Owner Phone: Tank Id #: Tank Capacity: Begin Date: End Date: Cancel Date: Policy Name: Tank Material: Tank Option: Pipe Material: Pipe Option:	USC3511205-05 2-002409 7-ELEVEN INC ATTN: GASOLINE ACCOUNTING PO BOX 711 DALLAS TX 75221 Not reported 2 10000 10/01/2005 10/01/2005 10/01/2006 Not reported DANA INSURANCE & RISK MANAGEMENT Fiberglass Reinforced Plastic None Flexible Plastic None
Policy: Id #: Owner Name: Owner Address: Owner Address: Owner City: Owner City: Owner State: Owner Zip: Owner Phone: Tank Id #: Tank Capacity: Begin Date: End Date: Cancel Date:	USC3511205-05 2-002409 7-ELEVEN INC ATTN: GASOLINE ACCOUNTING PO BOX 711 DALLAS TX 75221 Not reported 1 10000 10/01/2005 10/01/2006 Not reported

Database(s)

EDR ID Number EPA ID Number

# 7-ELEVEN 35929 (Continued)

EVEN 35929 (Continue	ed)
Policy Name: Tank Material: Tank Option: Pipe Material: Pipe Option:	DANA INSURANCE & RISK MANAGEMENT Fiberglass Reinforced Plastic None Flexible Plastic Double-Walled
Policy: Id #: Owner Name: Owner Address: Owner Address: Owner City: Owner State: Owner Zip: Owner Phone: Tank Id #: Tank Capacity: Begin Date: End Date: Cancel Date: Policy Name: Tank Material: Tank Option: Pipe Material: Pipe Option:	USC3511205-05 2-002409 7-ELEVEN INC ATTN: GASOLINE ACCOUNTING PO BOX 711 DALLAS TX 75221 Not reported 4 6000 10/01/2005 10/01/2005 10/01/2006 Not reported DANA INSURANCE & RISK MANAGEMENT Fiberglass Reinforced Plastic None Flexible Plastic Double-Walled
Policy: Id #: Owner Name: Owner Address: Owner Address: Owner City: Owner State: Owner Zip: Owner Phone: Tank Id #: Tank Capacity: Begin Date: End Date: Cancel Date: Policy Name: Tank Material: Tank Option: Pipe Material: Pipe Option:	USC3511205-05 2-002409 7-ELEVEN INC ATTN: GASOLINE ACCOUNTING PO BOX 711 DALLAS TX 75221 Not reported 3 8000 10/01/2005 10/01/2005 10/01/2006 Not reported DANA INSURANCE & RISK MANAGEMENT Fiberglass Reinforced Plastic None Flexible Plastic Double-Walled
Policy: Id #: Owner Name: Owner Address: Owner Address: Owner City: Owner City: Owner State: Owner Zip: Owner Phone: Tank Id #: Tank Capacity:	12345 2-002409 7-ELEVEN INC ATTN: GASOLINE ACCOUNTING PO BOX 711 DALLAS TX 75221 Not reported 4 6000

Database(s)

EDR ID Number EPA ID Number

### 7-ELEVEN 35929 (Continued)

_EVEN 35929 (Continue	ed)
Begin Date:	09/09/1994
End Date:	10/01/2000
Cancel Date:	Not reported
	STATE INSURANCE FUND
Policy Name:	
Tank Material:	Fiberglass Reinforced Plastic
Tank Option:	None
Pipe Material:	Flexible Plastic
Pipe Option:	Double-Walled
Della	10045
Policy:	12345
ld #:	2-002409
Owner Name:	7-ELEVEN INC
Owner Address:	ATTN: GASOLINE ACCOUNTING
Owner Address:	PO BOX 711
Owner City:	DALLAS
Owner State:	ТХ
Owner Zip:	75221
Owner Phone:	Not reported
Tank Id #:	3
Tank Capacity:	8000
Begin Date:	09/09/1994
End Date:	10/01/2000
Cancel Date:	Not reported
Policy Name:	STATE INSURANCE FUND
Tank Material:	Fiberglass Reinforced Plastic
Tank Option:	None
Pipe Material:	Flexible Plastic
Pipe Option:	Double-Walled
Policy:	12345
ld #:	2-002409
Owner Name:	7-ELEVEN INC
Owner Address:	ATTN: GASOLINE ACCOUNTING
Owner Address:	PO BOX 711
Owner City:	DALLAS
Owner State:	ТХ
Owner Zip:	75221
Owner Phone:	Not reported
Tank ld #:	2
Tank Capacity:	10000
Begin Date:	09/09/1994
End Date:	10/01/2000
Cancel Date:	Not reported
Policy Name:	STATE INSURANCE FUND
Tank Material:	Fiberglass Reinforced Plastic
Tank Option:	None
Pipe Material:	Flexible Plastic
Pipe Option:	None
Policy:	12345
ld #:	2-002409
Owner Name:	7-ELEVEN INC
Owner Address:	ATTN: GASOLINE ACCOUNTING
Owner Address:	PO BOX 711
Owner City:	DALLAS
Owner State:	TX
Owner Zip:	75221

Database(s)

EDR ID Number EPA ID Number

### 7-ELEVEN 35929 (Continued)

**Owner Phone:** Not reported Tank Id #: 1 Tank Capacity: 10000 Begin Date: 09/09/1994 End Date: 10/01/2000 Cancel Date: Not reported Policy Name: STATE INSURANCE FUND Tank Material: Fiberglass Reinforced Plastic Tank Option: None Pipe Material: **Flexible Plastic** Double-Walled Pipe Option: G23879670 002 Policy: ld #: 2-002409 Owner Name: 7-ELEVEN INC Owner Address: ATTN: GASOLINE ACCOUNTING Owner Address: PO BOX 711 Owner City: DALLAS Owner State: ТΧ 75221 Owner Zip: Owner Phone: Not reported Tank Id #: 4 Tank Capacity: 6000 Begin Date: 10/01/2011 End Date: 10/01/2012 Cancel Date: Not reported Policy Name: ILLINOIS UNION INSURANCE COMPANY Tank Material: Fiberglass Reinforced Plastic Tank Option: None Pipe Material: Flexible Plastic Pipe Option: Double-Walled Policy: G23879670 002 ld #: 2-002409 Owner Name: 7-ELEVEN INC Owner Address: ATTN: GASOLINE ACCOUNTING Owner Address: PO BOX 711 Owner City: DALLAS Owner State: ТΧ Owner Zip: 75221 Owner Phone: Not reported Tank Id #: 3 Tank Capacity: 8000 Begin Date: 10/01/2011 End Date: 10/01/2012 Cancel Date: Not reported Policy Name: ILLINOIS UNION INSURANCE COMPANY Tank Material: **Fiberglass Reinforced Plastic** Tank Option: None Pipe Material: Flexible Plastic Pipe Option: **Double-Walled** Policy: G23879670 002 ld #: 2-002409 7-ELEVEN INC Owner Name: Owner Address: ATTN: GASOLINE ACCOUNTING Owner Address: PO BOX 711

Database(s)

EDR ID Number EPA ID Number

#### 7-ELEVEN 35929 (Continued)

Owner City: DALLAS Owner State: ТΧ Owner Zip: 75221 Owner Phone: Not reported Tank Id #: 2 10000 Tank Capacity: 10/01/2011 Begin Date: End Date: 10/01/2012 Cancel Date: Not reported Policy Name: ILLINOIS UNION INSURANCE COMPANY Tank Material: **Fiberglass Reinforced Plastic** Tank Option: None Flexible Plastic Pipe Material: Pipe Option: None Policy: G23879670 002 ld #: 2-002409 Owner Name: 7-ELEVEN INC Owner Address: ATTN: GASOLINE ACCOUNTING PO BOX 711 Owner Address: Owner City: DALLAS Owner State: ТΧ Owner Zip: 75221 Owner Phone: Not reported Tank Id #: 1 Tank Capacity: 10000 Begin Date: 10/01/2011 End Date: 10/01/2012 Cancel Date: Not reported ILLINOIS UNION INSURANCE COMPANY Policy Name: Tank Material: Fiberglass Reinforced Plastic Tank Option: None Pipe Material: Flexible Plastic Pipe Option: **Double-Walled** Policy: USC 3511205-08 Id #: 2-002409 Owner Name: 7-ELEVEN INC ATTN: GASOLINE ACCOUNTING Owner Address: PO BOX 711 Owner Address: Owner City: DALLAS Owner State: ТΧ Owner Zip: 75221 Not reported Owner Phone: Tank Id #: 4 6000 Tank Capacity: Begin Date: 10/01/2008 End Date: 10/01/2009 Cancel Date: Not reported Policy Name: ZURICH INSURANCE COMPANY Fiberglass Reinforced Plastic Tank Material: Tank Option: None Pipe Material: Flexible Plastic Pipe Option: Double-Walled Policy: USC 3511205-08 ld #: 2-002409

Database(s)

EDR ID Number EPA ID Number

#### 7-ELEVEN 35929 (Continued)

**Owner Name:** 7-ELEVEN INC ATTN: GASOLINE ACCOUNTING Owner Address: Owner Address: PO BOX 711 Owner City: DALLAS **Owner State:** ТΧ Owner Zip: 75221 Owner Phone: Not reported Tank Id #: 3 Tank Capacity: 8000 Begin Date: 10/01/2008 10/01/2009 End Date: Cancel Date: Not reported ZURICH INSURANCE COMPANY Policy Name: Tank Material: **Fiberglass Reinforced Plastic** Tank Option: None Flexible Plastic Pipe Material: Pipe Option: Double-Walled Policy: USC 3511205-08 ld #: 2-002409 **Owner Name:** 7-ELEVEN INC ATTN: GASOLINE ACCOUNTING **Owner Address:** Owner Address: PO BOX 711 Owner City: DALLAS Owner State: ТΧ Owner Zip: 75221 Owner Phone: Not reported Tank Id #: 1 10000 Tank Capacity: 10/01/2008 Begin Date: End Date: 10/01/2009 Cancel Date: Not reported Policy Name: ZURICH INSURANCE COMPANY Tank Material: **Fiberglass Reinforced Plastic** Tank Option: None Pipe Material: Flexible Plastic Pipe Option: Double-Walled Policy: USC 3511205-08 ld #: 2-002409 Owner Name: 7-ELEVEN INC Owner Address: ATTN: GASOLINE ACCOUNTING Owner Address: PO BOX 711 Owner City: DALLAS Owner State: ТΧ Owner Zip: 75221 Owner Phone: Not reported Tank Id #: 2 Tank Capacity: 10000 Begin Date: 10/01/2008 End Date: 10/01/2009 Cancel Date: Not reported ZURICH INSURANCE COMPANY Policy Name: Tank Material: **Fiberglass Reinforced Plastic** Tank Option: None Pipe Material: Flexible Plastic Pipe Option: None

MAP FINDINGS

Distance					EDR ID Number
Elevation	Site			Database(s)	EPA ID Number
D13	RENT-O-LET INC			RCRA NonGen / NLR	1004802891
	7 KRAMER RD			FINDS	WVD988791588
< 1/8 1 ft.	SOUTH CHARLESTON, WV 253	13			
	Site 4 of 5 in cluster D				
Relative:	RCRA NonGen / NLR:				
Lower	Date form received by agence	•			
Actual:	Facility name:	RENT-O-LET INC			
621 ft.	Facility address:	7 KRAMER RD SOUTH CHARLES	STON, WV 25303		
	EPA ID:	WVD988791588			
	Mailing address:	PO BOX 8040			
		SOUTH CHARLES			
	Contact: Contact address:	JOSEPH SPRAT PO BOX 8040	I		
	Contact address.	SOUTH CHARLES	STON WV 25303		
	Contact country:	US			
	Contact telephone:	(304) 744-3470			
	Contact email:	Not reported			
	EPA Region: Classification:	03 Non-Generator			
	Description:		erators do not presently g	enerate hazardous waste	
	Owner/Operator Summary: Owner/operator name:	RAYMOND H GIB	SON		
	Owner/operator address:	PO BOX 8040	50N		
		SOUTH CHARLES	STON, WV 25303		
	Owner/operator country:	Not reported			
	Owner/operator telephone:	(304) 744-3470			
	Legal status: Owner/Operator Type:	Private Owner			
	Owner/Op start date:	Not reported			
	Owner/Op end date:	Not reported			
	Handler Activities Summary:				
	U.S. importer of hazardous w	aste: No			
	Mixed waste (haz. and radioa	,			
	Recycler of hazardous waste				
	Transporter of hazardous wa Treater, storer or disposer of				
	Underground injection activity				
	On-site burner exemption:	No			
	Furnace exemption:	No			
	Used oil fuel burner: Used oil processor:	No			
	User oil refiner:	No No			
	Used oil fuel marketer to bur				
	Used oil Specification market	er: No			
	Used oil transfer facility: Used oil transporter:	No No			
	Historical Generators:	12/00/1001			
	Date form received by agenc Site name:	RENT-O-LET INC			
	Classification:		npt Small Quantity Genera	ator	
	Violation Status:	No violations foun	d		

Database(s)

EDR ID Number EPA ID Number

	Conservati events and	is a national information system that supports the Resource on and Recovery Act (RCRA) program through the tracking of activities related to facilities that generate, transport,	1004802891
D14 < 1/8 1 ft. Relative: Lower	program st		1000840515 WVD988800678
Actual: 620 ft.	Facility name: Facility address: EPA ID: Mailing address: Contact: Contact address: Contact country: Contact country: Contact telephone: Contact email: EPA Region: Land type: Classification: Description:	SOUTH CHARLESTON, CITY OF 1101 JEFFERSON RD SOUTH CHARLESTON, WV 25303 WVD988800678 1103 JEFFERSON RD SOUTH CHARLESTON, WV 25303 GERALD L BURGY 1103 JEFFERSON RD SOUTH CHARLESTON, WV 25303 US 304-720-5985 Not reported 03 Municipal Conditionally Exempt Small Quantity Generator Handler: generates 100 kg or less of hazardous waste per calendar month, and accumulates 1000 kg or less of hazardous waste at any time: or generates 1 kg or less of acutely hazardous waste per calendar month, and accumulates at any time: 1 kg or less of acutely hazardous waste; or 100 kg or less of any residue or contaminated soil, waste or other debris resulting from the cleanup of a spill, into or on any land or water, of acutely hazardous waste; or generates 100 kg or less of any residue or contaminated soil, waste or other debris resulting from the cleanup of a spill, into or on any land or water, of acutely hazardous waste during any calendar month, and accumulates at any time: 1 kg or less of acutely hazardous waste; or 100 kg or less of any residue or contaminated soil, waste or other debris resulting from the cleanup of a spill, into or on any land or water, of acutely hazardous waste during any calendar month, and accumulates at any time: 1 kg or less of acutely hazardous waste; or 100 kg or less of any residue or contaminated soil, waste or other debris resulting from the cleanup of a spill, into or on any land or water, of acutely hazardous waste	;
	Owner/Operator Summary: Owner/operator name: Owner/operator address: Owner/operator country: Owner/operator telephone:	SOUTH CHARLESTON CITY OF PO BOX 8597 SOUTH CHARLESTON, WV 25303 Not reported (304) 744-5301	

Database(s)

EDR ID Number EPA ID Number

# SOUTH CHARLESTON, CITY OF (Continued)

OUTH CHARLESTON, CITT OF	(Continued)
Legal status:	Municipal
Owner/Operator Type:	Owner
Owner/Op start date:	Not reported
Owner/Op end date:	Not reported
Owner/operator name:	SOUTH CHARLESTON CITY OF
Owner/operator address:	PO BOX 8597
·	SOUTH CHARLESTON, WV 25303
Owner/operator country:	US
Owner/operator telephone:	(304) 744-5301
Legal status:	Municipal
Owner/Operator Type:	Operator
Owner/Op start date:	Not reported
Owner/Op end date:	Not reported
Handler Activities Summary:	
U.S. importer of hazardous w	aste: No
Mixed waste (haz. and radioa	
Recycler of hazardous waste	
Transporter of hazardous was	
Treater, storer or disposer of	
Underground injection activity	
On-site burner exemption:	No
	No
Furnace exemption:	
Used oil fuel burner:	No
Used oil processor:	No
User oil refiner:	No
Used oil fuel marketer to burn	
Used oil Specification market	
Used oil transfer facility:	No
Used oil transporter:	No
Historical Generators:	
Date form received by agency	
Site name:	SOUTH CHARLESTON, CITY OF
Classification:	Conditionally Exempt Small Quantity Generator
Date form received by agency	v:09/17/2007
Site name:	SOUTH CHARLESTON, CITY OF
Classification:	Conditionally Exempt Small Quantity Generator
Date form received by agency	y:11/30/2006
Site name:	SOUTH CHARLESTON, CITY OF
Classification:	Conditionally Exempt Small Quantity Generator
	0.4/4.4/0000
Date form received by agence	
Site name:	SOUTH CHARLESTON CITY OF
Classification:	Conditionally Exempt Small Quantity Generator
Date form received by agency	v:11/05/2003
Site name:	SOUTH CHARLESTON CITY OF
Classification:	Conditionally Exempt Small Quantity Generator
Date form received by agency	v:03/19/1993
Site name:	SOUTH CHARLESTON CITY OF
Classification:	Small Quantity Generator
	chian quantity contraction

Database(s)

EDR ID Number EPA ID Number

### SOUTH CHARLESTON, CITY OF (Continued)

Facility Has Received Notices of Violations: Regulation violated: Not reported Area of violation: Generators - Pre-transport Date violation determined: 07/15/2014 Date achieved compliance: 09/04/2014 Violation lead agency: State WRITTEN INFORMAL Enforcement action: Enforcement action date: 07/15/2014 Enf. disposition status: Not reported Enf. disp. status date: Not reported Enforcement lead agency: State Proposed penalty amount: Not reported Final penalty amount: Not reported Paid penalty amount: Not reported Regulation violated: Not reported Area of violation: Generators - Manifest 07/15/2014 Date violation determined: Date achieved compliance: 09/04/2014 Violation lead agency: State Enforcement action: WRITTEN INFORMAL Enforcement action date: 07/15/2014 Enf. disposition status: Not reported Enf. disp. status date: Not reported Enforcement lead agency: State Proposed penalty amount: Not reported Final penalty amount: Not reported Paid penalty amount: Not reported Regulation violated: Not reported Used Oil - Generators Area of violation: Date violation determined: 07/15/2014 Date achieved compliance: 09/04/2014 Violation lead agency: State WRITTEN INFORMAL Enforcement action: Enforcement action date: 07/15/2014 Enf. disposition status: Not reported Enf. disp. status date: Not reported Enforcement lead agency: State Proposed penalty amount: Not reported Final penalty amount: Not reported Paid penalty amount: Not reported Regulation violated: FR - 40 CFR 279.22(b)(1) Used Oil - Processors and Re-refiners Area of violation: Date violation determined: 11/05/2003 Date achieved compliance: 12/11/2003 Violation lead agency: State WRITTEN INFORMAL Enforcement action: Enforcement action date: 11/05/2003 Enf. disposition status: Not reported Enf. disp. status date: Not reported Enforcement lead agency: State Proposed penalty amount: Not reported Final penalty amount: Not reported Paid penalty amount: Not reported

Database(s)

EDR ID Number EPA ID Number

# SOUTH CHARLESTON, CITY OF (Continued)

Regulation violated: FR - 40 CFR 279.22(c)(1) Area of violation: Used Oil - Processors and Re-refiners 11/05/2003 Date violation determined: Date achieved compliance: 12/11/2003 Violation lead agency: State WRITTEN INFORMAL Enforcement action: Enforcement action date: 11/05/2003 Enf. disposition status: Not reported Not reported Enf. disp. status date: Enforcement lead agency: State Proposed penalty amount: Not reported Final penalty amount: Not reported Paid penalty amount: Not reported **Evaluation Action Summary:** 07/15/2014 Evaluation date: COMPLIANCE EVALUATION INSPECTION ON-SITE Evaluation: Area of violation: Generators - Pre-transport Date achieved compliance: 09/04/2014 Evaluation lead agency: State Evaluation date: 07/15/2014 Evaluation: COMPLIANCE EVALUATION INSPECTION ON-SITE Area of violation: Generators - Manifest Date achieved compliance: 09/04/2014 State Evaluation lead agency: Evaluation date: 07/15/2014 Evaluation: COMPLIANCE EVALUATION INSPECTION ON-SITE Used Oil - Generators Area of violation: Date achieved compliance: 09/04/2014 Evaluation lead agency: State Evaluation date: 11/05/2003 COMPLIANCE EVALUATION INSPECTION ON-SITE Evaluation: Area of violation: Used Oil - Processors and Re-refiners Date achieved compliance: 12/11/2003 Evaluation lead agency: State FINDS: 110005566342 Registry ID: Environmental Interest/Information System

RCRAInfo is a national information system that supports the Resource Conservation and Recovery Act (RCRA) program through the tracking of events and activities related to facilities that generate, transport, and treat, store, or dispose of hazardous waste. RCRAInfo allows RCRA program staff to track the notification, permit, compliance, and corrective action activities required under RCRA.

Database(s)

EDR ID Number EPA ID Number

15 NNW < 1/8 0.003 mi. 14 ft.	UNKNOWN - TO BE GO-MART 630 MACCORKLE AVE SO CHARLESTON, WV 25309		WV LUST WV UST	U004193178 N/A
Relative: Lower	LUST: Facility ID: 2	2-010400		
Actual: 580 ft.	Priority: F Project Manager: L Confirmed Release Date: C Cleanup Initiated Date: C Cleanup Complete Date: C	06-044 Free Product or Drinking Water Contamination or Vapor Issue Long, Dave 07/18/2006 07/18/2006 03/24/2014 2-010400		
	UST: Facility ID: Owner: Owner Address: Owner Address 2: Owner City,St,Zip: Tank ID: Tank Status: Tank Substance: Tank Capacity: Date Last Used: Date Closed: Closure Status: Tank Material: Piping Material: Overfill Installed: Installed Spill Protection: Cathodic Protection Method Compartment: Latitude: Longitude: Tank ID: Tank Status: Tank Substance: Tank Substance: Tank Capacity: Date Last Used: Date Closed: Closure Status:	2010400 UNCERTAIN/UNKNOWN ADDRESS UNKNOWN Not reported ZIPCODE UNKNOWN, WV 999999 NA 1 <b>Permanently Out of Service</b> Unknown 10000 Not reported 07/19/2013 Not listed Asphalt Coated or Bare Steel Not reported Not reported Not reported Not reported Not reported Not reported Not reported Not reported Not reported Not reported Ot reported Not reported Not reported Not reported Not reported OT/19/2013 Not listed		
	Tank Material: Piping Material: Overfill Installed: Installed Spill Protection: Cathodic Protection Method Compartment: Latitude: Longitude:	Asphalt Coated or Bare Steel Not reported Not reported Not reported		

EDR ID Number Site Database(s) **EPA ID Number** E16 AAMCO TRANSMISSION RCRA NonGen / NLR 1000880431 NW 4102 MACCORKLE AVE FINDS WV0000026294 SOUTH CHARLESTON, WV 25309 < 1/8 0.056 mi. 298 ft. Site 1 of 4 in cluster E RCRA NonGen / NLR: **Relative:** Lower Date form received by agency: 04/15/2003 Facility name: AAMCO TRANSMISSION Actual: Facility address: 4102 MACCORKLE AVE 592 ft. SOUTH CHARLESTON, WV 25309 EPA ID: WV0000026294 ROGER MARCUM Contact: Contact address: 4102 MACCORKLE AVE SOUTH CHARLESTON, WV 25309 Contact country: US Contact telephone: (304) 768-9669 Contact email: Not reported EPA Region: 03 Land type: Private Classification: Non-Generator Description: Handler: Non-Generators do not presently generate hazardous waste **Owner/Operator Summary:** Owner/operator name: ROGER MARCUM 4102 MACCORKLE AV Owner/operator address: S CHARLESTON, WV 25309 Owner/operator country: Not reported Owner/operator telephone: (304) 768-9669 Legal status: Private Owner/Operator Type: Owner Owner/Op start date: Not reported Owner/Op end date: Not reported Handler Activities Summary: U.S. importer of hazardous waste: No Mixed waste (haz. and radioactive): No Recycler of hazardous waste: No Transporter of hazardous waste: No Treater, storer or disposer of HW: No Underground injection activity: No On-site burner exemption: No Furnace exemption: No Used oil fuel burner: No Used oil processor: No User oil refiner: No Used oil fuel marketer to burner: No Used oil Specification marketer: No Used oil transfer facility: No Used oil transporter: No Historical Generators: Date form received by agency: 03/25/2002 Site name: AAMCO TRANSMISSION Classification: Not a generator, verified Date form received by agency: 09/17/1993 Site name: AAMCO TRANSMISSION

Database(s)

EDR ID Number **EPA ID Number** 

#### AAMCO TRANSMISSION (Continued) 1000880431 Classification: Small Quantity Generator Facility Has Received Notices of Violations: Regulation violated: FR - 40 CFR 279.22(c)(1) Area of violation: Used Oil - Processors and Re-refiners Date violation determined: 03/01/2002 03/01/2002 Date achieved compliance: Violation lead agency: State Enforcement action: VERBAL INFORMAL Enforcement action date: 03/01/2002 Enf. disposition status: Not reported Enf. disp. status date: Not reported Enforcement lead agency: State Proposed penalty amount: Not reported Final penalty amount: Not reported Paid penalty amount: Not reported **Evaluation Action Summary:** 03/01/2002 Evaluation date: Evaluation: COMPLIANCE EVALUATION INSPECTION ON-SITE Area of violation: Used Oil - Processors and Re-refiners Date achieved compliance: 03/01/2002 Evaluation lead agency: State FINDS: Registry ID: 110005548728 Environmental Interest/Information System RCRAInfo is a national information system that supports the Resource Conservation and Recovery Act (RCRA) program through the tracking of events and activities related to facilities that generate, transport, and treat, store, or dispose of hazardous waste. RCRAInfo allows RCRA program staff to track the notification, permit, compliance, and corrective action activities required under RCRA.

### E17

NW < 1/8 0.056 mi. 298 ft.	4102 MACCORKLE AVE SW CHARLESTON, WV 25309 Site 2 of 4 in cluster E		
Relative: Lower	EDR Historical Auto Stat Name: Year:	tions: AAMCO TRANSMISSIONS 1999	
Actual: 592 ft.	Address:	4102 MACCORKLE AVE SW	
	Name: Year: Address:	AAMCO TRANSMISSIONS 2000 4102 MACCORKLE AVE SW	
	Name: Year: Address:	AAMCO TRANSMISSION LLC 2007 4102 MACCORKLE AVE SW	
	Name:	AAMCO TRANSMISSION LLC	

MAP FINDINGS

Database(s)

EDR ID Number EPA ID Number

	(Continued)			1015479113
	Year:	2008		
	Address:	4102 MACCORKLE AVE SW		
	Name:	AAMCO TRANSMISSIONS		
	Year:	2009		
	Address:	4102 MACCORKLE AVE SW		
	Name:	AAMCO TRANSMISSIONS		
	Year:	2010		
	Address:	4102 MACCORKLE AVE SW		
E18			EDR US Hist Auto Stat	1015481614
NW < 1/8	4132 MACCORKLE A CHARLESTON, WV 2	-		N/A
0.059 mi. 312 ft.	Site 3 of 4 in cluster E			
<b>B</b> 1 <i>C</i>	EDR Historical Auto	Statione		
Relative:	Name:	ONE STOP SPRING HILL CHEVRON		
Lower				
Actual:	Year:	2001 4422 MACCORKLE AVE SW		
592 ft.	Address:	4132 MACCORKLE AVE SW		
	Name:	ONE STOP SPRING HILL CHEVRON		
	Year:	2002		
	Address:	4132 MACCORKLE AVE SW		
	Name:	ONE STOP SPRING HILL CHEVRON		
	Year:	2003		
	Address:	4132 MACCORKLE AVE SW		
	Name:	PETROLEUM PRODUCTS INC		
	Year:	2004		
	Address:	4132 MACCORKLE AVE SW		
	Name:	CHEVRON CORP		
	Year:	2007		
	Address:	4132 MACCORKLE AVE SW		
	Name:	PETROLEUM PRODUCTS INC		
	Year:	2008		
	Address:	4132 MACCORKLE AVE SW		

E19	CHEVRON ONE STOP 113 (#163517)
NW < 1/8	4132 MACCORKLE AVE. SW SOUTH CHARLESTON, WV
0.059 mi. 312 ft.	Site 4 of 4 in cluster E

VCP:	
Size (Acres):	0.50
Lat/Long:	38 21' 27" N 81 43' 19" W
Vol. Rem Project Number:	04376
Facility Id:	50
Applicant Name:	Chevron
Approximate Size In Acres:	0.50
Latitude:	38 21' 27" N
	Size (Acres): Lat/Long: Vol. Rem Project Number: Facility Id: Applicant Name: Approximate Size In Acres:

WV VCP S109365707 N/A

Database(s)

EDR ID Number EPA ID Number

# CHEVRON ONE STOP 113 (#163517) (Continued)

Longitude: 81 43' 19" W Project Manager: Long Certificate Of Completion Date: Not reported Certificate Of Completion Acreage: Not reported Type Of Institutional Control: Not reported Name Of Contaminants: Petroleum Area Name\_a: Not reported Area Address\_a: Not reported Area City a: Not reported Area Approximate Size In Acres\_a: Not reported Area Latitude\_a: Not reported Area Longitude\_a: Not reported Area Voluntary Remediation Project #\_a: Not reported Area Project Manger\_a: Not reported Area Certificate Of Completion Date\_a: Not reported Area Certificate Completion Acreage\_a: Not reported Not reported Area Type Of Institutional Control \_a: Area Nature Of Contaminants\_a: Not reported Area Name\_b: Not reported Area Address \_b: Not reported Area City\_b: Not reported Area Approximate Size In Acres\_b: Not reported Area Latitude b: Not reported Area Longitude\_b: Not reported Not reported Area Voluntary Remediation Project #\_b: Area Project Manger\_b: Not reported Area Certificate Of Completion Date b: Not reported Area Certificate Completion Acreage b: Not reported Area Type Of Institutional Control \_b: Not reported Area Nature Of Contaminants\_b: Not reported Area Name \_c: Not reported Area Address \_c: Not reported Not reported Area City c: Area Approximate Size In Acres\_c: Not reported Not reported Area Latitude\_c: Area Longitude\_c: Not reported Area Voluntary Remediation Project #\_c: Not reported Area Project Manger\_c: Not reported Area Certificate Of Completion Date\_c: Not reported Area Certificate Completion Acreage\_c: Not reported Area Type Of Institutional Control \_c: Not reported Area Nature Of Contaminants\_c: Not reported Area Name\_d: Not reported Not reported Area Address \_d: Not reported Area City \_d: Area Approximate Size In Acres \_d: Not reported Area Latitude \_d: Not reported Area Longitude \_d: Not reported Area Voluntary Remediation Project # \_d: Not reported Area Project Manger \_d: Not reported Area Certificate Of Completion Date d: Not reported Area Certificate Completion Acreage \_d: Not reported Area Type Of Institutional Control \_d: Not reported Area Nature Of Contaminants\_d: Not reported Not reported Area Name e: Area Address e: Not reported Not reported Area City \_e:

### S109365707

Database(s)

EDR ID Number EPA ID Number

### CHEVRON ONE STOP 113 (#163517) (Continued)

Area Approximate Size In Acres \_e: Not reported Not reported Area Latitude \_e: Area Longitude \_e: Not reported Area Voluntary Remediation Project # \_e: Not reported Area Project Manger \_e: Not reported Area Certificate Of Completion Date \_e: Not reported Area Certificate Completion Acreage \_e: Not reported Area Type Of Institutional Control \_e: Not reported Area Nature Of Contaminants\_e: Not reported Area Name\_f: Not reported Area Address \_f: Not reported Area City\_f: Not reported Area Approximate Size In Acres\_f: Not reported Area Latitude\_f: Not reported Area Longitude\_f: Not reported Area Voluntary Remediation Project #\_f: Not reported Area Project Manger\_f: Not reported Area Certificate Of Completion Date f: Not reported Area Certificate Completion Acreage\_f: Not reported Area Type Of Institutional Control \_f: Not reported Area Nature Of Contaminants\_f: Not reported Area Name \_g: Not reported Area Address \_g: Not reported Area City \_g: Not reported Area Approximate Size In Acres \_g: Not reported Not reported Area Latitude \_g: Area Longitude \_g: Not reported Area Voluntary Remediation Project # g: Not reported Area Project Manger \_g: Not reported Area Certificate Of Completion Date \_g: Not reported Area Certificate Completion Acreage \_g: Not reported Area Type Of Institutional Control \_g: Not reported Not reported Area Nature Of Contaminants \_g: Area Name\_h: Not reported Area Address \_h: Not reported Not reported Area City \_h: Area Approximate Size In Acres \_h: Not reported Area Latitude \_h: Not reported Area Longitude \_h: Not reported Area Voluntary Remediation Project # \_h: Not reported Area Project Manger \_h: Not reported Area Certificate Of Completion Date \_h: Not reported Area Certificate Completion Acreage \_h: Not reported Area Type Of Institutional Control \_h: Not reported Area Nature Of Contaminants \_h: Not reported Area Name\_i: Not reported Not reported Area Address \_i: Area City \_i: Not reported Area Approximate Size In Acres \_i: Not reported Area Latitude \_i: Not reported Area Longitude i: Not reported Area Voluntary Remediation Project # \_i: Not reported Area Project Manger \_i: Not reported Area Certificate Of Completion Date \_i: Not reported Area Certificate Completion Acreage \_i: Not reported Area Type Of Institutional Control i: Not reported Area Nature Of Contaminants \_i: Not reported

Database(s)

EDR ID Number EPA ID Number

S109365707

## CHEVRON ONE STOP 113 (#163517) (Continued)

· / ·	
Area Name_j:	Not reported
Area Address _j:	Not reported
Area City _j:	Not reported
Area Approximate Size In Acres _j:	Not reported
Area Latitude _j:	Not reported
Area Longitude _j:	Not reported
Area Voluntary Remediation Project # _j:	Not reported
Area Project Manger _j:	Not reported
Area Certificate Of Completion Date _j:	Not reported
Area Certificate Completion Acreage _j:	Not reported
Area Type Of Institutional Control _j:	Not reported
Area Nature Of Contaminants _j:	Not reported
Area Name_k:	Not reported
Area Address _k:	Not reported
Area City _k:	Not reported
Area Approximate Size In Acres _k:	Not reported
Area Latitude _k:	Not reported
Area Longitude _k:	Not reported
Area Voluntary Remediation Project # _k:	Not reported
Area Project Manger _k:	Not reported
Area Certificate Of Completion Date _k:	Not reported
Area Certificate Completion Acreage _k:	Not reported
Area Type Of Institutional Control _k:	Not reported
Area Nature Of Contaminants _k:	Not reported
Area Nature Of Contaminants _k:	Not reported
EDR Link ID:	04376

20 SSE	MAZZELLA QUARRIES INC	:	US M
< 1/8 0.065 mi. 344 ft.	KANAWHA (County), WV		
Relative: Lower Actual: 589 ft.	US MINES: Mine ID: SIC code(s): Entity name: Company: Status: Status date: Operation Class: Number of shops: Number of plants: Latitude: Longitude:	4600031 142902 000000 000000 000000 000000 000000 MAZZELLA QUARRY AND PLANT MAZZELLA QUARRIES INC 1 20130228 non-Coal Mining 0 0 38 20 21 081 42 14	
	Violations Details: Violation Number: Date Issued: Mine Status: Status Date: Action Type: Date Abated: Citation/Order:	6539899 12/10/2009 Active 02/28/2013 104(g)(1) 12/10/2009 Order	

181.00

181.00

Sig and Sub Designation: N

Proposed Penalty:

Paid Penalty:

MINES 1011243619 N/A

Database(s)

EDR ID Number EPA ID Number

Assessment Status code: Assess. Case Status code: Assessment Amount: Year:	
Violation Number:	6539893
Date Issued:	12/09/2009
Mine Status:	Active
Status Date:	02/28/2013
Action Type:	104(a)
Date Abated:	01/14/2010
Citation/Order:	Citation
Sig and Sub Designation:	N
Proposed Penalty:	100.00
Paid Penalty:	100.00
Assessment Status code:	Closed
Assess. Case Status code:	Proposed
Assessment Amount:	100.00
Year:	2009
Violation Number:	6539896
Date Issued:	12/09/2009
Mine Status:	Active
Status Date:	02/28/2013
Action Type:	104(a)
Date Abated:	01/14/2010
Citation/Order:	Citation
Sig and Sub Designation:	N
Proposed Penalty:	100.00
Paid Penalty:	100.00
Assessment Status code:	Closed
Assess. Case Status code:	Proposed
Assessment Amount:	100.00
Year:	2009
Violation Number:	6539897
Date Issued:	12/09/2009
Mine Status:	Active
Status Date:	02/28/2013
Action Type:	104(a)
Date Abated:	12/09/2009
Citation/Order:	Citation
Sig and Sub Designation:	N
Proposed Penalty:	100.00
Paid Penalty:	100.00
Assessment Status code:	Closed
Assess. Case Status code:	Proposed
Assessment Amount:	100.00
Year:	2009
Violation Number:	6539894
Date Issued:	12/09/2009
Mine Status:	Active
Status Date:	02/28/2013
Action Type:	104(a)
Date Abated:	12/09/2009
Citation/Order:	Citation

Database(s)

EDR ID Number EPA ID Number

## MAZZELLA QUARRIES INC (Continued)

Sig and Sub Designation:	N
Proposed Penalty:	100.00
Paid Penalty:	100.00
Assessment Status code:	Closed
Assess. Case Status code:	Proposed
Assessment Amount:	100.00
Year:	2009
Violation Number: Date Issued: Mine Status: Status Date: Action Type: Date Abated: Citation/Order: Sig and Sub Designation: Proposed Penalty: Paid Penalty: Assessment Status code: Assess. Case Status code: Assessment Amount: Year:	6539895 12/09/2009 Active 02/28/2013 104(a) 12/09/2009 Citation Y 108.00 Closed Proposed 108.00 2009
Violation Number:	6040190
Date Issued:	10/24/2006
Mine Status:	Active
Status Date:	02/28/2013
Action Type:	104(a)
Date Abated:	10/24/2006
Citation/Order:	Citation
Sig and Sub Designation:	N
Proposed Penalty:	60.00
Paid Penalty:	60.00
Assessment Status code:	Closed
Assess. Case Status code:	Proposed
Assessment Amount:	60.00
Year:	2006
Violation Number:	8581105
Date Issued:	10/19/2010
Mine Status:	Active
Status Date:	02/28/2013
Action Type:	104(a)
Date Abated:	10/20/2010
Citation/Order:	Citation
Sig and Sub Designation:	N
Proposed Penalty:	100.00
Paid Penalty:	100.00
Assessment Status code:	Closed
Assess. Case Status code:	Proposed
Assessment Amount:	100.00
Year:	2010
Violation Number:	8581106
Date Issued:	10/19/2010
Mine Status:	Active
Status Date:	02/28/2013

Database(s)

EDR ID Number EPA ID Number

## MAZZELLA QUARRIES INC (Continued)

Action Type:	104(a)
Date Abated:	11/17/2010
Citation/Order:	Citation
Sig and Sub Designation:	N
Proposed Penalty:	100.00
Paid Penalty:	100.00
Assessment Status code:	Closed
Assess. Case Status code:	Proposed
Assessment Amount:	100.00
Year:	2010
Violation Number:	8581104
Date Issued:	10/19/2010
Mine Status:	Active
Status Date:	02/28/2013
Action Type:	104(a)
Date Abated:	10/19/2010
Citation/Order:	Citation
Sig and Sub Designation:	Y
Proposed Penalty:	243.00
Paid Penalty:	243.00
Assessment Status code:	Closed
Assess. Case Status code:	Proposed
Assessment Amount:	243.00
Year:	2010
Violation Number:	8708345
Date Issued:	10/16/2012
Mine Status:	Active
Status Date:	02/28/2013
Action Type:	104(a)
Date Abated:	10/16/2012
Citation/Order:	Citation
Sig and Sub Designation:	N
Proposed Penalty:	100
Paid Penalty:	100
Assessment Status code:	Closed
Assess. Case Status code:	Proposed
Assessment Amount:	100
Year:	2012
Violation Number:	8648971
Date Issued:	09/27/2011
Mine Status:	Active
Status Date:	02/28/2013
Action Type:	104(a)
Date Abated:	09/29/2011
Citation/Order:	Citation
Sig and Sub Designation:	N
Proposed Penalty:	100.00
Paid Penalty:	100.00
Assessment Status code:	Closed
Assess. Case Status code:	Proposed
Assessment Amount:	100.00
Year:	2011
Violation Number:	8648969

Database(s)

EDR ID Number EPA ID Number

Date Issued:	09/27/2011
Mine Status:	Active
Status Date:	02/28/2013
Action Type:	104(a)
Date Abated:	09/29/2011
Citation/Order:	Citation
Sig and Sub Designation:	N
Proposed Penalty:	100.00
Paid Penalty:	100.00
Assessment Status code:	Closed
Assess. Case Status code:	Proposed
Assessment Amount:	100.00
Year:	2011
Violation Number:	8648968
Date Issued:	09/27/2011
Mine Status:	Active
Status Date:	02/28/2013
Action Type:	104(a)
Date Abated:	09/28/2011
Citation/Order:	Citation
Sig and Sub Designation:	N
Proposed Penalty:	100.00
Paid Penalty:	100.00
Assessment Status code:	Closed
Assess. Case Status code:	Proposed
Assessment Amount:	100.00
Year:	2011
Violation Number:	8648970
Date Issued:	09/27/2011
Mine Status:	Active
Status Date:	02/28/2013
Action Type:	104(a)
Date Abated:	09/29/2011
Citation/Order:	Citation
Sig and Sub Designation: Proposed Penalty: Paid Penalty: Assessment Status code: Assess. Case Status code: Assessment Amount: Year:	N 100.00 100.00 Closed

Database(s)

EDR ID Number EPA ID Number

## MAZZELLA QUARRIES INC (Continued)

Year:	2012
Violation Number:	7748910
Date Issued:	05/21/2002
Mine Status:	Active
Status Date:	02/28/2013
Action Type:	104(a)
Date Abated:	07/31/2002
Citation/Order:	Citation
Sig and Sub Designation:	Y
Proposed Penalty:	173.00
Paid Penalty:	173.00
Assessment Status code:	Closed
Assess. Case Status code:	Proposed
Assessment Amount:	173.00
Year:	2002
Violation Number:	7748909
Date Issued:	05/21/2002
Mine Status:	Active
Status Date:	02/28/2013
Action Type:	104(a)
Date Abated:	07/31/2002
Citation/Order:	Citation
Sig and Sub Designation:	N
Proposed Penalty:	55.00
Paid Penalty:	55.00
Assessment Status code:	Closed
Assess. Case Status code:	Proposed
Assessment Amount:	55.00
Year:	2002
Violation Number:	6064177
Date Issued:	05/13/2009
Mine Status:	Active
Status Date:	02/28/2013
Action Type:	104(a)
Date Abated:	06/23/2009
Citation/Order:	Citation
Sig and Sub Designation:	N
Proposed Penalty:	100.00
Paid Penalty:	100.00
Assessment Status code:	Closed
Assess. Case Status code:	Proposed
Assessment Amount:	100.00
Year:	2009
Violation Number:	6058626
Date Issued:	05/01/2008
Mine Status:	Active
Status Date:	02/28/2013
Action Type:	104(a)
Date Abated:	06/02/2008
Citation/Order:	Citation
Sig and Sub Designation:	Y
Proposed Penalty:	108.00
Paid Penalty:	108.00

Map ID Direction		MAP FINDINGS			
Distance Elevation	Site		Database(s)	EDR ID Number EPA ID Number	
	MAZZELLA QUARRIES INC (Co	ntinued)		1011243619	
		ayperlink while viewing on your computer to access al US_MINES: record(s) in the EDR Site Report.			
21 NNE < 1/8 0.118 mi. 624 ft.	ALS ENVIRONMENTAL 1740 UNION CARBIDE DR SOUTH CHARLESTON, WV 253	-	RA NonGen / NLR	1014962547 WVR000526228	
Relative: Higher	RCRA NonGen / NLR: Date form received by agend	•			
Actual:	Facility name: Facility address:	ALS ENVIRONMENTAL 1740 UNION CARBIDE DR			
698 ft.		SOUTH CHARLESTON, WV 25303			
	EPA ID:	WVR000526228			
	Contact:				
	Contact address:	1740 UNION CARBIDE DR SOUTH CHARLESTON, WV 25303			
	Contact country:	US			
	Contact telephone:	304-356-3168			
	Contact email:	REBECCA.KISER@ALSGLOBAL.COM			
	EPA Region:	03			
	Land type: Classification:	Private Non-Generator			
	Description:	Handler: Non-Generators do not presently generate h	nazardous waste		
	Owner/Operator Summary:				
	Owner/operator name: Owner/operator address:	ALS ENVIRONMENTAL Not reported SOUTH CHARLESTON, WV			
	Owner/operator country:	US			
	Owner/operator telephone:	Not reported			
	Legal status:	Private			
	Owner/Operator Type: Owner/Op start date:	Operator 01/03/2012			
	Owner/Op end date:	Not reported			
	Owner/operator name:	ALS GROUP USA CORP			
	Owner/operator address:	10450 STANCLIFF RD SUITE 210 HOUSTON, TX 77099			
	Owner/operator country:	US			
	Owner/operator telephone: Legal status:	281-530-5656 Private			
	Owner/Operator Type:	Owner			
	Owner/Op start date:	01/03/2012			
	Owner/Op end date:	Not reported			
	Handler Activities Summary:				
	U.S. importer of hazardous v				
	Mixed waste (haz. and radio	aulive). NO			

	ALS ENVIRONMENTAL (Cont	inued)		1014962547
	Transporter of hazardous	waste: No		
	Treater, storer or disposer			
	Underground injection acti			
	On-site burner exemption:			
	Furnace exemption:	No		
	Used oil fuel burner: Used oil processor:	No No		
	User oil refiner:	No		
	Used oil fuel marketer to b			
	Used oil Specification mar			
	Used oil transfer facility:	No		
	Used oil transporter:	No		
	Historical Generators:			
	Date form received by age	ency: 10/03/2013		
	Site name:	ALS ENVIRONMENTAL		
	Classification:	Conditionally Exempt Small Quantity Generator		
	Date form received by age Site name:	ncy: 04/11/2012 ALS ENVIRONMENTAL		
	Classification:	Small Quantity Generator		
	Violation Status:	No violations found		
	Evaluation Action Summary:			
	Evaluation date:			
	Evaluation:	COMPLIANCE EVALUATION INSPECTION ON-SITE		
	Area of violation: Date achieved compliance	Not reported Not reported		
	Evaluation lead agency:	State		
22 NW	JOE RUBIN & SONS 4234 KANAWHA TPKE SW		WV LUST WV UST	U003436648 N/A
1/8-1/4	SOUTH CHARLESTON, WV 2	5309		N/A
0.131 mi.				
692 ft.				
Relative:	LUST:			
Lower	Facility ID:	2-006447		
	Leak Number:	95-037		
Actual:	Priority:	Soil contamination only		
581 ft.	Project Manager:	Long, Dave		
	Confirmed Release Date:			
	Cleanup Initiated Date:	06/21/1994 09/26/2013		
	Cleanup Complete Date: EDR Link ID:	2-006447		
	UST:			
	Facility ID:	2006447		
	Owner:	JOE RUBIN & SONS		
	Owner Address:	1700 PENNSYLVANIA AVE		
	Owner Address 2:	Not reported		
	Owner City,St,Zip:	CHARLESTON, WV 25302 NA		
	Owner Telephone:	(304) 342-0141		
	Tank ID:	D1		
	Tank Status:	Permanently Out of Service		
	Talik Status.			

Map ID Direction

Distance

Elevation

Site

EDR ID Number

Database(s)

EPA ID Number

Database(s)

EDR ID Number EPA ID Number

#### JOE RUBIN & SONS (Continued)

Tank Substance: Diesel 4000 Tank Capacity: Date Last Used: 10/15/1987 Date Closed: 06/21/1994 **Closure Status:** Tank removed from ground Tank Material: Asphalt Coated or Bare Steel Piping Material: Unknown Overfill Installed: No Installed Spill Protection: No Cathodic Protection Method: No Compartment: Ν Latitude: Not reported Longitude: Not reported

Tank ID: **Tank Status:** Tank Substance: Tank Capacity: Date Last Used: Date Closed: Closure Status: Tank Material: Piping Material: Overfill Installed: Installed Spill Protection: Cathodic Protection Method: Compartment: Latitude: Longitude:

### 

Tank ID:

#### Tank Status: Permanently Out of Service Tank Substance: Diesel Tank Capacity: 4000 Date Last Used: 10/15/1987 Date Closed: 06/21/1994 Tank removed from ground **Closure Status:** Asphalt Coated or Bare Steel Tank Material: Piping Material: Unknown Overfill Installed: No Installed Spill Protection: No Cathodic Protection Method: No Compartment: Ν Latitude: Not reported Longitude: Not reported

D3

Database(s)

EDR ID Number **EPA ID Number** 

F23 WNW 1/8-1/4 0.148 mi.	4200 KANAWHA TPKE CHARLESTON, WV 25309		EDR US Hist Auto Stat	1015486037 N/A
0.148 m. 783 ft.	Site 1 of 7 in cluster F			
Relative: Lower	EDR Historical Auto Static Name:	SPORTS CAR WORKS		
Actual: 616 ft.	Year: Address:	1999 4200 KANAWHA TPKE		
	Name: Year:	SPORTS CAR WORKS 2000		
	Address:	4200 KANAWHA TPKE		
	Name: Year: Address:	SPORTS CAR WORKS 2005 4200 KANAWHA TPKE		
	Name: Year:	SPORTS CAR WORKS 2006		
	Address:	4200 KANAWHA TPKE		
	Name: Year:	SPORTS CAR WORKS 2007		
	Address:	4200 KANAWHA TPKE		
	Name: Year: Address:	SPORTS CAR WORKS 2008 4200 KANAWHA TPKE		
	Name: Year: Address:	SPORTS CAR WORKS 2009 4200 KANAWHA TPKE		
	Name: Year: Address:	SPORTS CAR WORKS 2010 4200 KANAWHA TPKE		
	Name: Year: Address:	SPORTS CAR WORKS 2011 4200 KANAWHA TPKE		
	Name: Year:	SPORTS CAR WORKS 2012		

4200 KANAWHA TPKE

DAVID CHENOWETH

#### F24 SPORTS CAR WORKS WNW 4200 A KANAWHA TURNPIKE 1/8-1/4 SOUTH CHARLESTON, WV 25309 0.151 mi. 797 ft. Site 2 of 7 in cluster F RCRA-CESQG: Relative: Date form received by agency: 10/01/2013 Lower Facility name: SPORTS CAR WORKS Actual: Facility address: 4200 A KANAWHA TURNPIKE 616 ft. SOUTH CHARLESTON, WV 25309 WVD988782975

Address:

EPA ID: Contact: RCRA-CESQG 1004802569 FINDS WVD988782975

Database(s)

EDR ID Number EPA ID Number

## SPORTS CAR WORKS (Continued)

	Contact address:	4200 A KANAWHA TURNPIKE SOUTH CHARLESTON, WV 25309
	Contact country:	US
	Contact telephone:	304-768-4200
	Contact email:	SPORTSCARWORKS@AOL.COM
	EPA Region:	03
	Land type:	Private
	Classification:	Conditionally Exempt Small Quantity Generator
	Description:	Handler: generates 100 kg or less of hazardous waste per calendar month, and accumulates 1000 kg or less of hazardous waste at any time; or generates 1 kg or less of acutely hazardous waste per calendar month, and accumulates at any time: 1 kg or less of acutely hazardous waste; or 100 kg or less of any residue or contaminated soil, waste or other debris resulting from the cleanup of a spill, into or on any land or water, of acutely hazardous waste; or generates 100 kg or less of any residue or contaminated soil, waste or other debris resulting from the cleanup of a spill, into or on any land or water, of acutely hazardous waste during any calendar month, and accumulates at any time: 1 kg or less of acutely hazardous waste; or 100 kg or less of any residue or contaminated soil, waste or other debris resulting from
		the cleanup of a spill, into or on any land or water, of acutely hazardous waste
(	Owner/Operator Summary: Owner/operator name:	SPORTS CAR WORKS
	Owner/operator address:	Not reported
	Owner/operator address.	Not reported
	Owner/operator country:	US
	Owner/operator telephone:	Not reported
	Legal status:	Private
	0	
	Owner/Operator Type:	Owner
	Owner/Op start date:	01/01/1991 Not reported
	Owner/Op end date:	Not reported
	Owner/operator name:	SPORTS CAR WORKS
	Owner/operator address:	Not reported
		Not reported
	Owner/operator country:	US
	Owner/operator telephone:	Not reported
	Legal status:	Private
	Owner/Operator Type:	Operator
	Owner/Op start date:	01/01/1991
	Owner/Op end date:	Not reported
ŀ	Handler Activities Summary:	
	U.S. importer of hazardous w	aste: No
	Mixed waste (haz. and radioa	
	Recycler of hazardous waste:	No
	Transporter of hazardous was	ste: No
	Treater, storer or disposer of	HW: No
	Underground injection activity	r: No
	On-site burner exemption:	No
	Furnace exemption:	No
	Used oil fuel burner:	No
	Used oil processor:	No
	User oil refiner:	No

SPORTS CAR WORKS (Continued)

MAP FINDINGS

Database(s)

EDR ID Number EPA ID Number

	Used oil fuel marketer to burne Used oil Specification markete Used oil transfer facility: Used oil transporter:	
Hi	storical Generators: Date form received by agency Site name:	12/08/2011 SPORTS CAR WORKS
	Classification:	Conditionally Exempt Small Quantity Generator
	Date form received by agency Site name: Classification:	09/30/2010 SPORTS CAR WORKS Conditionally Exempt Small Quantity Generator
	Date form received by agency Site name: Classification:	09/17/2009 SPORTS CAR WORKS Conditionally Exempt Small Quantity Generator
	Date form received by agency Site name: Classification:	06/22/2006 SPORTS CAR WORKS Conditionally Exempt Small Quantity Generator
	Date form received by agency Site name: Classification:	06/07/1991 SPORTS CAR WORKS Conditionally Exempt Small Quantity Generator
Fa	acility Has Received Notices of Regulation violated: Area of violation: Date violation determined: Date achieved compliance: Violation lead agency: Enforcement action: Enforcement action date: Enf. disposition status: Enf. disp. status date: Enforcement lead agency: Proposed penalty amount: Final penalty amount: Paid penalty amount:	Violations: Not reported Generators - General 12/21/2007 12/21/2007 State VERBAL INFORMAL 12/21/2007 Not reported Not reported Not reported Not reported Not reported Not reported Not reported
	Regulation violated: Area of violation: Date violation determined: Date achieved compliance: Violation lead agency: Enforcement action: Enforcement action date: Enf. disposition status: Enf. disp. status date: Enforcement lead agency: Proposed penalty amount: Final penalty amount: Paid penalty amount:	Not reported Used Oil - Generators 12/21/2007 12/21/2007 State VERBAL INFORMAL 12/21/2007 Not reported Not reported State Not reported Not reported Not reported Not reported Not reported

Database(s)

EDR ID Number EPA ID Number

## SPORTS CAR WORKS (Continued)

#### 1004802569

Evaluation Action Summary: Evaluation date: Evaluation: Area of violation: Date achieved compliance: Evaluation lead agency:	12/21/2007 COMPLIANCE EVALUATION INSPECTION ON-SITE Generators - General 12/21/2007 State
Evaluation date: Evaluation: Area of violation: Date achieved compliance: Evaluation lead agency:	12/21/2007 COMPLIANCE EVALUATION INSPECTION ON-SITE Used Oil - Generators 12/21/2007 State
FINDS:	
Registry ID:	110005561329

Environmental Interest/Information System

RCRAInfo is a national information system that supports the Resource Conservation and Recovery Act (RCRA) program through the tracking of events and activities related to facilities that generate, transport, and treat, store, or dispose of hazardous waste. RCRAInfo allows RCRA program staff to track the notification, permit, compliance, and corrective action activities required under RCRA.

25 North 1/8-1/4 0.162 mi. 858 ft.	FMC RETENTION DAM KANAWHA (County), WV		WV COAL ASH	S110324550 N/A
Relative: Lower Actual: 580 ft.	COAL ASH: Id: Location: Latitude Deg: Latitude Min: Latitude Sec: Longitude Deg: Longitude Min: Longitude Sec: Type/Category: Condition: Latitude: Longitude: Permit #:	03921 Spring Hill 38 21 40 81 42 43 waste disposal satisfactory Not reported Not reported Not reported		

Not reported

Status:

Distance Elevation	Site		Database(s)	EDR ID Number
				EPA ID Number
F26	MILLER, RAY OF WV	R	CRA NonGen / NLR	1000280435
WNW	4234 KANAWHA TURNPIKE		FINDS	WVD004855508
1/8-1/4	SOUTH CHARLESTON, WV 2530	9		
0.165 mi.	,			
872 ft.	Site 3 of 7 in cluster F			
	PCPA NonCon / NI Pr			
Relative:	RCRA NonGen / NLR:			
Lower	Date form received by agency			
Actual:	Facility name: Facility address:	MILLER, RAY OF WV 4234 KANAWHA TURNPIKE		
616 ft.	Facility address.	SOUTH CHARLESTON, WV 25309		
	EPA ID:	WVD004855508		
	Mailing address:	20 FAIRFIELD PLACE		
	Maning address.	CALDWELL, NJ 07006		
	Contact:	HUGH KESECKER		
	Contact address:	4234 KANAWHA TURNPIKE		
		SOUTH CHARLESTON, WV 25309		
	Contact country:	US		
	Contact telephone:	(304) 768-7343		
	Contact email:	Not reported		
	EPA Region:	03		
	Classification:	Non-Generator		
	Description:	Handler: Non-Generators do not presently generate	hazardous waste	
	Owner/Operator Summary:			
	Owner/operator name:	RAY MILLER INC OF NEW JERSEY		
	Owner/operator address:	OWNERSTREET		
		OWNERCITY, AK 99999		
	Owner/operator country:	Not reported		
	Owner/operator telephone:	(215) 555-1212		
	Legal status:	Private		
	Owner/Operator Type:	Owner		
	Owner/Op start date:	Not reported		
	Owner/Op end date:	Not reported		
	Owner/operator name:	OPERNAME		
	Owner/operator address:	OPERSTREET		
		OPERCITY, AK 99999		
	Owner/operator country:	Not reported		
	Owner/operator telephone:	(215) 555-1212		
	Legal status:	Private		
	Owner/Operator Type:	Operator		
	Owner/Op start date:	Not reported		
	Owner/Op end date:	Not reported		
	Handler Activities Summary:			
	U.S. importer of hazardous w			
	Mixed waste (haz. and radioa			
	Recycler of hazardous waste			
	Transporter of hazardous was			
	Treater, storer or disposer of			
	Underground injection activity			
	On-site burner exemption:	No		
	Furnace exemption:	No		
	Used oil fuel burner:	No		
	Used oil processor:	No		
	Used oil processor: User oil refiner: Used oil fuel marketer to burr	No		

Database(s)

EDR ID Number EPA ID Number

	MILLER, RAY OF WV (Continued	(k	1000280435
	Used oil Specification market Used oil transfer facility: Used oil transporter:	er: No No No	
	Violation Status:	No violations found	
	FINDS:		
	Registry ID:	110005552062	
	Conservati events and and treat, s program st	nation System is a national information system that supports the Resource on and Recovery Act (RCRA) program through the tracking of I activities related to facilities that generate, transport, store, or dispose of hazardous waste. RCRAInfo allows RCRA aff to track the notification, permit, compliance, and action activities required under RCRA.	
F27 WNW 1/8-1/4 0.166 mi. 877 ft.	RUAN LEASING CO 4236 KANAWHA TURNPIKE SOUTH CHARLESTON, WV 2530 Site 4 of 7 in cluster F	RCRA NonGen / NLR FINDS	1000584477 WVD988784344
	RCRA NonGen / NLR:		
Relative:	Date form received by agenc	v: 12/31/2000	
Lower	Facility name:	RUAN LEASING CO	
Actual:	Facility address:	4236 KANAWHA TURNPIKE	
616 ft.	Tacinty address.	SOUTH CHARLESTON, WV 25309	
	EPA ID:	WVD988784344	
	Contact:	JOHN RUCKER	
	Contact address:	4236 KANAWHA TURNPIKE	
		SOUTH CHARLESTON, WV 25309	
	Contact country:	US	
	Contact telephone:	(304) 768-4807	
	Contact email:	Not reported	
	EPA Region:	03	
	Classification:	Non-Generator	
	Description:	Handler: Non-Generators do not presently generate hazardous waste	
	Owner/Operator Summary:		
	Owner/Operator Summary: Owner/operator name:	RUAN LEASING CO	
		RUAN LEASING CO 4236 KANAWHA TURNPIKE	
	Owner/operator name: Owner/operator address:	4236 KANAWHA TURNPIKE SOUTH CHARLESTON, WV 25309	
	Owner/operator name:	4236 KANAWHA TURNPIKE	

(304) 768-4807

Not reported

Not reported

No

No

No

Private

Owner

Owner/operator telephone:

Owner/Operator Type:

Owner/Op start date:

Owner/Op end date:

Handler Activities Summary:

U.S. importer of hazardous waste:

Recycler of hazardous waste:

Transporter of hazardous waste:

Mixed waste (haz. and radioactive): No

Legal status:

TC4252288.1s Page 68

Database(s)

EDR ID Number EPA ID Number

RUAN LEASING CO (Cor	tinued)		1000584477
Treater, storer or disp Underground injection On-site burner exemp Furnace exemption: Used oil fuel burner: Used oil processor: User oil refiner: Used oil fuel markete Used oil Specification Used oil transfer facili Used oil transporter:	n activity: tion: r to burner: marketer:	No No No No No No No No	
Historical Generators: Date form received by Site name: Classification:	RUAN	2/1991 N LEASING CO Il Quantity Generator	
Violation Status: FINDS:	No vi	iolations found	
Registry ID:	1100	05561891	
Environmental Interest/Information System RCRAInfo is a national information system that supports the Resource Conservation and Recovery Act (RCRA) program through the tracking of events and activities related to facilities that generate, transport, and treat, store, or dispose of hazardous waste. RCRAInfo allows RCRA program staff to track the notification, permit, compliance, and corrective action activities required under RCRA.			

F28 WNW 1/8-1/4 0.166 mi. 877 ft.	4236 KANAWHA TPKE CHARLESTON, WV 25309 Site 5 of 7 in cluster F		EDR US Hist Auto Stat
Relative: Lower Actual: 616 ft.	EDR Historical Auto Static Name: Year: Address:	ons: WEST VIRGINA SPRING AND RADIATOR INC 2005 4236 KANAWHA TPKE	
	Name: Year: Address:	VEHICLE MAINTENANCE SVC LLC 2010 4236 KANAWHA TPKE	

1015488574 N/A

EPA ID:

Mailing address:

MAP FINDINGS

Database(s)

EDR ID Number EPA ID Number

F29 WNW 1/8-1/4 0.169 mi.	SOUTH CHARLESTON BUS TERMINAL KANAWHA TPK & SPRING HILL AVE SOUTH CHARLESTON, WV 25309		WV UST	U003436690 N/A
890 ft.	Site 6 of 7 in cluster F			
Relative: Lower Actual: 617 ft.	UST: Facility ID: Owner: Owner Address: Owner Address 2: Owner City,St,Zip: Owner Telephone: Tank ID: Tank Status: Tank Substance: Tank Substance: Tank Capacity: Date Last Used: Date Closed: Closure Status: Tank Material: Piping Material: Overfill Installed: Installed Spill Protection: Cathodic Protection Method:	2007311 KANAWHA COUNTY BOARD OF EDUCATION 200 ELIZABETH ST Not reported CHARLESTON, WV 25311 NA (304) 348-6120 D1 Permanently Out of Service Diesel 10000 05/10/1998 08/03/1998 Tank removed from ground Fiberglass Reinforced Plastic Unprotected Steel No No	J	
	Compartment: Latitude: Longitude: Tank ID: <b>Tank Status:</b> Tank Substance: Tank Capacity: Date Last Used: Date Closed: Closure Status: Tank Material: Piping Material: Overfill Installed: Installed Spill Protection: Cathodic Protection Method: Compartment: Latitude: Longitude:	N Not reported Not reported D2 Permanently Out of Service Gasoline 5000 07/18/1991 07/18/1991 Tank removed from ground Asphalt Coated or Bare Steel Unprotected Steel No No No No No No No No No No No reported Not reported		
F30 WNW 1/8-1/4 0.170 mi. 897 ft.	SO CHARLESTON SCHOOL BUS KANAWHA TLPE & SPRING HILL SOUTH CHARLESTON, WV 2530 Site 7 of 7 in cluster F	AVE	RCRA NonGen / NLR	1004802711 WVD988785747
Relative: Lower	RCRA NonGen / NLR: Date form received by agency	r: 04/18/2006		
Actual: 615 ft.	Facility name: Facility address:	SO CHARLESTON SCHOOL BUS GARAGE KANAWHA TLPE & SPRING HILL AVE SOUTH CHARLESTON, WV 25309 WV/D988785747		

WVD988785747

200 ELIZABETH ST

Database(s) EP

EDR ID Number EPA ID Number

	CHARLESTON, WV 25311	
Contact:	SCOTT REANE	
Contact address:	KANAWHA TLPE & SPRING HILL AVE	
Constant country of	SOUTH CHARLESTON, WV 25309	
Contact country:		
Contact telephone:	(304) 766-0323	
Contact email:	Not reported	
EPA Region:	03	
Land type:	Facility is not located on Indian land. Additional information is not known.	
Classification:	Non-Generator	
Description:	Handler: Non-Generators do not presently generate hazardous waste	
Owner/Operator Summary:		
Owner/operator name:	KANAWHA COUNTY SCHOOL BOARD	
Owner/operator address:	200 ELIZABETH ST	
	CHARELSTON, WV 25311	
Owner/operator country:	Not reported	
	•	
Owner/operator telephone:	(304) 344-7770 Drivete	
Legal status:	Private	
Owner/Operator Type:	Owner	
Owner/Op start date:	Not reported	
Owner/Op end date:	Not reported	
Handler Activities Summary:		
U.S. importer of hazardous w		
Mixed waste (haz. and radioa	,	
Recycler of hazardous waste:		
Transporter of hazardous was		
Treater, storer or disposer of		
Underground injection activity	n No	
On-site burner exemption:	No	
Furnace exemption:	No	
Used oil fuel burner:	No	
Used oil processor:	No	
User oil refiner:	No	
Used oil fuel marketer to burn		
Used oil Specification market		
Used oil Specification market	No	
Used oil transfer facility:	No	
•	No No	
Used oil transfer facility:		
Used oil transfer facility: Used oil transporter:	No	
Used oil transfer facility: Used oil transporter: Historical Generators:	No	
Used oil transfer facility: Used oil transporter: Historical Generators: Date form received by agency	No /:08/13/1991	
Used oil transfer facility: Used oil transporter: Historical Generators: Date form received by agency	No /:08/13/1991	
Used oil transfer facility: Used oil transporter: Historical Generators: Date form received by agency Site name: Classification: Facility Has Received Notices of	No 7: 08/13/1991 SO CHARLESTON SCHOOL BUS GARAGE Conditionally Exempt Small Quantity Generator	
Used oil transfer facility: Used oil transporter: Historical Generators: Date form received by agency Site name: Classification:	No 7:08/13/1991 SO CHARLESTON SCHOOL BUS GARAGE Conditionally Exempt Small Quantity Generator	
Used oil transfer facility: Used oil transporter: Historical Generators: Date form received by agency Site name: Classification: Facility Has Received Notices of	No 7: 08/13/1991 SO CHARLESTON SCHOOL BUS GARAGE Conditionally Exempt Small Quantity Generator	
Used oil transfer facility: Used oil transporter: Historical Generators: Date form received by agency Site name: Classification: Facility Has Received Notices of Regulation violated:	No 7: 08/13/1991 SO CHARLESTON SCHOOL BUS GARAGE Conditionally Exempt Small Quantity Generator Violations: FR - 40CFR 279.22(c)	
Used oil transfer facility: Used oil transporter: Historical Generators: Date form received by agency Site name: Classification: Facility Has Received Notices of Regulation violated: Area of violation: Date violation determined:	No 7:08/13/1991 SO CHARLESTON SCHOOL BUS GARAGE Conditionally Exempt Small Quantity Generator Violations: FR - 40CFR 279.22(c) Used Oil - Processors and Re-refiners 04/12/2006	
Used oil transfer facility: Used oil transporter: Historical Generators: Date form received by agency Site name: Classification: Facility Has Received Notices of Regulation violated: Area of violation: Date violation determined: Date achieved compliance:	No 7:08/13/1991 SO CHARLESTON SCHOOL BUS GARAGE Conditionally Exempt Small Quantity Generator Violations: FR - 40CFR 279.22(c) Used Oil - Processors and Re-refiners 04/12/2006 05/05/2006	
Used oil transfer facility: Used oil transporter: Historical Generators: Date form received by agency Site name: Classification: Facility Has Received Notices of Regulation violated: Area of violation: Date violation determined: Date achieved compliance: Violation lead agency:	No 7:08/13/1991 SO CHARLESTON SCHOOL BUS GARAGE Conditionally Exempt Small Quantity Generator Violations: FR - 40CFR 279.22(c) Used Oil - Processors and Re-refiners 04/12/2006 05/05/2006 State	
Used oil transfer facility: Used oil transporter: Historical Generators: Date form received by agency Site name: Classification: Facility Has Received Notices of Regulation violated: Area of violation: Date violation determined: Date achieved compliance: Violation lead agency: Enforcement action:	No 7:08/13/1991 SO CHARLESTON SCHOOL BUS GARAGE Conditionally Exempt Small Quantity Generator Violations: FR - 40CFR 279.22(c) Used Oil - Processors and Re-refiners 04/12/2006 05/05/2006 State WRITTEN INFORMAL	
Used oil transfer facility: Used oil transporter: Historical Generators: Date form received by agency Site name: Classification: Facility Has Received Notices of Regulation violated: Area of violation: Date violation determined: Date achieved compliance: Violation lead agency:	No 7:08/13/1991 SO CHARLESTON SCHOOL BUS GARAGE Conditionally Exempt Small Quantity Generator Violations: FR - 40CFR 279.22(c) Used Oil - Processors and Re-refiners 04/12/2006 05/05/2006 State	

Map ID		MAP FINDINGS		
Direction Distance Elevation	Site		Database(s)	EDR ID Number EPA ID Number
	SO CHARLESTON SCHOOL BUS	GARAGE (Continued)		1004802711
	Enforcement lead agency:			
	Proposed penalty amount: Final penalty amount: Paid penalty amount:	Not reported Not reported Not reported		
	Evaluation Action Summary: Evaluation date: Evaluation: Area of violation: Date achieved compliance: Evaluation lead agency:	04/12/2006 COMPLIANCE EVALUATION INSPECTION ON-SITE Used Oil - Processors and Re-refiners 05/05/2006 State		
G31 NNW 1/8-1/4 0.170 mi.	SA STATION 5222 4TH AVE & MACCORKLE AVE SOUTH CHARLESTON, WV 2530	9	WV UST	U003760959 N/A
898 ft.	Site 1 of 5 in cluster G			
Relative: Lower	UST: Facility ID:	2009211		
	Owner:	UNCERTAIN RED HEAD OIL CO		
Actual: 580 ft.	Owner Address: Owner Address 2:	UNKNOWN Not reported		
	Owner City,St,Zip:	UNKNOWN, UK 00000 NA		
	Tank ID: <b>Tank Status:</b> Tank Substance: Tank Capacity: Date Last Used: Date Closed: Closure Status: Tank Material: Piping Material: Overfill Installed: Installed Spill Protection: Cathodic Protection Method: Compartment: Latitude: Longitude:	D1 Permanently Out of Service Used Oil 550 01/01/1973 08/11/1993 Tank removed from ground Asphalt Coated or Bare Steel Unprotected Steel No No No No No No No Not reported Not reported		
	Tank ID: <b>Tank Status:</b> Tank Substance: Tank Capacity: Date Last Used: Date Closed: Closure Status: Tank Material: Piping Material: Overfill Installed: Installed Spill Protection: Cathodic Protection Method: Compartment: Latitude: Longitude:	D2 Permanently Out of Service Gasoline 2000 01/01/1973 09/29/1993 Tank removed from ground Asphalt Coated or Bare Steel Unprotected Steel No No No No No No No No No No reported Not reported		

Database(s)

EDR ID Number EPA ID Number

G32	GREATER CHARLESTON DIALY		1016679198
NNW 1/8-1/4	24 MACCORKLE AVE SW SOUTH CHARLESTON, WV 2530	FINDS 3	WVR000531285
0.209 mi. 1106 ft.	Site 2 of 5 in cluster G		
Relative: Lower	RCRA-CESQG: Date form received by agency	/: 03/31/2014	
20110.	Facility name:	GREATER CHARLESTON DIALYSIS	
Actual: 580 ft.	Facility address: EPA ID: Contact: Contact address: Contact country: Contact telephone: Contact email: EPA Region: Classification: Description:	24 MACCORKLE AVE SW SOUTH CHARLESTON, WV 25303 WVR000531285 KATHY CARPER 24 MACCORKLE AVE SW SOUTH CHARLESTON, WV 25303 US 304-720-2222 KCARPER@GCDKIDNEY.COM 03 Conditionally Exempt Small Quantity Generator Handler: generates 100 kg or less of hazardous waste per calendar month, and accumulates 1000 kg or less of hazardous waste at any time; or generates 1 kg or less of acutely hazardous waste per calendar month, and accumulates at any time: 1 kg or less of acutely hazardous waste; or 100 kg or less of any residue or contaminated soil, waste or other debris resulting from the cleanup of a spill, into or on any land or water, of acutely hazardous waste; or generates 100 kg or less of any residue or contaminated soil, waste or other debris resulting from the cleanup of a spill, into or on any land or water, of acutely hazardous waste during any calendar month, and accumulates at any time: 1 kg or less of acutely hazardous waste; or 100 kg or less of any residue or contaminated soil, waste or other debris resulting from the cleanup of a spill, into or on any land or water, of acutely hazardous waste during any calendar month, and accumulates at any time: 1 kg or less of acutely hazardous waste; or 100 kg or less of any residue or contaminated soil, waste or other debris resulting from the cleanup of a spill, into or on any land or water, of acutely hazardous waste	
	Owner/Operator Summary:		
	Owner/operator name:	DR. JULIAN ESPIRITO	
	Owner/operator address:	24 MACCORKLE AVE SW SOUTH CHARLESTON, WV 25303	
	Owner/operator country:	US	
	Owner/operator telephone:	304-720-5000 Brivate	
	Legal status: Owner/Operator Type:	Private Owner	
	Owner/Op start date:	01/01/2002	
	Owner/Op end date:	Not reported	
	Owner/operator name:	GREATER CHARLESTON DIALYSIS	
	Owner/operator address:	Not reported WV	
	Owner/operator country:	US	
	Owner/operator telephone:	Not reported	
	Legal status:	Private	
	Owner/Operator Type:	Operator	
	Owner/Op start date: Owner/Op end date:	01/01/2002 Not reported	
	Handler Activities Summary: U.S. importer of hazardous w	aste: No	

U.S. importer of hazardous waste: No

Database(s)

EDR ID Number EPA ID Number

Violation Status:

No violations found

FINDS:

Registry ID:

110059675338

Environmental Interest/Information System

RCRAInfo is a national information system that supports the Resource Conservation and Recovery Act (RCRA) program through the tracking of events and activities related to facilities that generate, transport, and treat, store, or dispose of hazardous waste. RCRAInfo allows RCRA program staff to track the notification, permit, compliance, and corrective action activities required under RCRA.

33 ESE	HOLZ DAM		WV COAL ASH	S110324547 N/A
1/8-1/4 0.213 mi. 1122 ft.	KANAWHA (County), WV			
Relative:	COAL ASH:			
Higher	ld:	03902		
-	Location:	South Charleston		
Actual:	Latitude Deg:	38		
749 ft.	Latitude Min:	20		
	Latitude Sec:	46		
	Longitude Deg:	81		
	Longitude Min:	41		
	Longitude Sec:	57		
	Type/Category:	waste disposal		
	Condition:	satisfactory		
	Latitude:	Not reported		
	Longitude:	Not reported		
	Permit #:	Not reported		
	Status:	Not reported		

EDR ID Number Site Database(s) **EPA ID Number** G34 TAYLORS AUTO SERVICE RCRA NonGen / NLR 1004802772 NNW **27 MACCORKLE AVE** FINDS WVD988786893 SOUTH CHARLESTON, WV 25303 1/8-1/4 0.215 mi. 1135 ft. Site 3 of 5 in cluster G RCRA NonGen / NLR: **Relative:** Date form received by agency: 06/02/2005 Lower TAYLORS AUTO SERVICE Facility name: Actual: Facility address: 27 MACCORKLE AVE 580 ft. SOUTH CHARLESTON, WV 25303 EPA ID: WVD988786893 RICHARD TAYLOR Contact: Contact address: 27 MACCORKLE AVE SOUTH CHARLESTON, WV 25303 Contact country: US Contact telephone: (304) 744-3451 Contact email: Not reported EPA Region: 03 Classification: Non-Generator Description: Handler: Non-Generators do not presently generate hazardous waste Owner/Operator Summary: **RICHARD TAYLOR** Owner/operator name: Owner/operator address: 27 MACCORKLE AV SOUTH CHARLESTON, WV 25303 Owner/operator country: Not reported Owner/operator telephone: (304) 744-3451 Private Legal status: Owner/Operator Type: Owner Owner/Op start date: Not reported Owner/Op end date: Not reported Handler Activities Summary: U.S. importer of hazardous waste: No Mixed waste (haz. and radioactive): No Recycler of hazardous waste: No Transporter of hazardous waste: No Treater, storer or disposer of HW: No Underground injection activity: No On-site burner exemption: No Furnace exemption: No Used oil fuel burner: No Used oil processor: No User oil refiner: No Used oil fuel marketer to burner: No Used oil Specification marketer: No Used oil transfer facility: No Used oil transporter: No Historical Generators: Date form received by agency: 09/06/1991 Site name: TAYLORS AUTO SERVICE Conditionally Exempt Small Quantity Generator Classification: Violation Status: No violations found

FINDS:

Map ID		MAP FINDINGS		
Direction Distance			_	EDR ID Number
Elevation	Site		Database(s)	EPA ID Number
		(Continued)		4004000770
	TAYLORS AUTO SERVICE	(Continued)		1004802772
	Registry ID:	110005562863		
	Environmental Interest/	Information System		
		AInfo is a national information system that supports the F	Resource	
		ervation and Recovery Act (RCRA) program through the		
		ts and activities related to facilities that generate, transpo		
		reat, store, or dispose of hazardous waste. RCRAInfo all am staff to track the notification, permit, compliance, and		
		ctive action activities required under RCRA.		
		·		
G35			EDR US Hist Auto Stat	1015378083
NNW	27 MACCORKLE AVE SW			N/A
1/8-1/4	CHARLESTON, WV 25303			
0.215 mi.				
1135 ft.	Site 4 of 5 in cluster G			
Relative:	EDR Historical Auto Static			
Lower	Name:	TAYLORS AUTO SERVICE		
Actual:	Year:			
580 ft.	Address:	27 MACCORKLE AVE SW		
	Name:	TAYLORS AUTO SERVICE		
	Year:	2000		
	Address:	27 MACCORKLE AVE SW		
	Name:	TAYLORS AUTO SERVICE		
	Year:	2002		
	Address:	27 MACCORKLE AVE SW		
36		8	EDR US Hist Auto Stat	1015502176
WNW	4501 MACCORKLE AVE S	N		N/A
1/8-1/4	CHARLESTON, WV 25309			
0.220 mi. 1162 ft.				
1102 11.				
Relative:	EDR Historical Auto Static	ns: SOUTH CHARLESTOWN CITGO		
Lower	Name: Year:	2005		
Actual:	Address:	4501 MACCORKLE AVE SW		
589 ft.				
G37	DOCTORS HOSPITAL		WV UST	U003760797
NNW	30 MACCORKLE AVE SW		WW 031	N/A
1/8-1/4	CHARLESTON, WV 25303			
0.221 mi.				
1168 ft.	Site 5 of 5 in cluster G			
Relative:	UST:			
Lower	Facility ID:	2002250		
A	Owner:	SOUTH CHARLESTON ASSOCIATES		
Actual: 580 ft.	Owner Address:	350 MACCORKLE AVE SW		
500 11.	Owner Address 2: Owner City,St,Zip:	Not reported CHARLESTON, WV 25314 NA		
	Owner Telephone:	(304) 345-8000		

MAP FINDINGS

Database(s)

EDR ID Number EPA ID Number

# DOCTORS HOSPITAL (Continued)

U003760797

•	
Tank ID:	D1
Tank Status:	Permanently Out of Service
Tank Substance:	Diesel
Tank Capacity:	6000
Date Last Used:	01/01/1994
Date Closed:	05/22/1995
Closure Status:	Tank removed from ground
Tank Material:	Asphalt Coated or Bare Steel
Piping Material:	Unprotected Steel
Overfill Installed:	No
Installed Spill Protection:	No
Cathodic Protection Method:	No
Compartment:	N
Latitude:	Not reported
Longitude:	Not reported
Tank ID:	D2
Tank ID: <b>Tank Status:</b>	D2 Permanently Out of Service
Tank Status:	Permanently Out of Service
Tank Status: Tank Substance:	Permanently Out of Service Diesel
Tank Status: Tank Substance: Tank Capacity:	Permanently Out of Service Diesel 8000
Tank Status: Tank Substance: Tank Capacity: Date Last Used:	Permanently Out of Service Diesel 8000 08/15/1985 08/15/1985
Tank Status: Tank Substance: Tank Capacity: Date Last Used: Date Closed:	Permanently Out of Service Diesel 8000 08/15/1985
Tank Status: Tank Substance: Tank Capacity: Date Last Used: Date Closed: Closure Status:	Permanently Out of Service Diesel 8000 08/15/1985 08/15/1985 Tank closed in place
Tank Status:Tank Substance:Tank Capacity:Date Last Used:Date Closed:Closure Status:Tank Material:	Permanently Out of Service Diesel 8000 08/15/1985 08/15/1985 Tank closed in place Asphalt Coated or Bare Steel
Tank Status:Tank Substance:Tank Capacity:Date Last Used:Date Closed:Closure Status:Tank Material:Piping Material:	Permanently Out of Service Diesel 8000 08/15/1985 08/15/1985 Tank closed in place Asphalt Coated or Bare Steel Unprotected Steel
Tank Status:Tank Substance:Tank Capacity:Date Last Used:Date Closed:Closure Status:Tank Material:Piping Material:Overfill Installed:	Permanently Out of Service Diesel 8000 08/15/1985 08/15/1985 Tank closed in place Asphalt Coated or Bare Steel Unprotected Steel No
Tank Status:Tank Substance:Tank Capacity:Date Last Used:Date Closed:Closure Status:Tank Material:Piping Material:Overfill Installed:Installed Spill Protection:	Permanently Out of Service Diesel 8000 08/15/1985 08/15/1985 Tank closed in place Asphalt Coated or Bare Steel Unprotected Steel No No
Tank Status:Tank Substance:Tank Capacity:Date Last Used:Date Closed:Closure Status:Tank Material:Piping Material:Overfill Installed:Installed Spill Protection:Cathodic Protection Method:	Permanently Out of Service Diesel 8000 08/15/1985 08/15/1985 Tank closed in place Asphalt Coated or Bare Steel Unprotected Steel No No No
Tank Status:Tank Substance:Tank Capacity:Date Last Used:Date Closed:Closure Status:Tank Material:Piping Material:Overfill Installed:Installed Spill Protection:Cathodic Protection Method:Compartment:	Permanently Out of Service Diesel 8000 08/15/1985 08/15/1985 Tank closed in place Asphalt Coated or Bare Steel Unprotected Steel No No No No
Tank Status:Tank Substance:Tank Capacity:Date Last Used:Date Closed:Closure Status:Tank Material:Piping Material:Overfill Installed:Installed Spill Protection:Cathodic Protection Method:Compartment:Latitude:	Permanently Out of Service Diesel 8000 08/15/1985 08/15/1985 Tank closed in place Asphalt Coated or Bare Steel Unprotected Steel No No No No No No No No No No No No No

## 38

#### North 43 MACCORKLE AVE SW CHARLESTON, WV 25303 1/8-1/4

0.249 mi. 1316 ft.

Relative: Lower Actual:	EDR Historical Cleaners: Name: Year: Address:	BEST CLEANING EVER 2002 43 MACCORKLE AVE SW
580 ft.	Address.	43 MACCORREAVE SW
	Name: Year:	BEST CLEANING EVER 2003
	Address:	43 MACCORKLE AVE SW
	Name: Year:	BEST CLEANING EVER 2004
	Address:	43 MACCORKLE AVE SW
	Name: Year: Address:	BEST CLEANING EVER 2005 43 MACCORKLE AVE SW
	Address.	
	Name: Year:	BEST CLEANING EVER 2006

#### EDR US Hist Cleaners 1015060148 N/A

39

MAP FINDINGS

Database(s)

EDR ID Number EPA ID Number

#### 1015060148

(Continued)			
Address:	43 MACCORKLE AVE SW		
Name: Year:	BEST CLEANING EVER		
Address:	43 MACCORKLE AVE SW		
Name: Year:	BEST CLEANING EVER 2008		
Address:	43 MACCORKLE AVE SW		
Name: Year:	BEST CLEANING EVER 2009		
Address:	43 MACCORKLE AVE SW		
Name: Year:	BEST CLEANING EVER 2010		
Address:	43 MACCORKLE AVE SW		
Name: Year:	BEST CLEANING EVER		
Address:	43 MACCORKLE AVE SW		
Name: Year:	BEST CLEANING EVER 2012		
Address:	43 MACCORKLE AVE SW		

SSE 1/4-1/2 0.276 mi. 1457 ft.	1514 OAKHURST RD. CHARLESTON, WV	
Relative:	INST CONTROL:	
Lower	Project No.:	03922-1
	Facility Id:	31
Actual:	Applicant Name:	ExxonMobil
592 ft.	Approximate Size In Acres:	0.82
	Latitude:	38 20' 24" N
	Longitude:	81 42' 12" W
	Project Manager:	Long
	Certificate Of Completion Date:	April 2002
	Certificate Of Completion Acreage:	0.82
	Type Of Institutional Control:	Land Use Covenant
	Name Of Contaminants:	Petroleum
	Area Name_a:	Not reported
	Area Address_a:	Not reported
	Area City_a:	Not reported
	Area Approximate Size In Acres_a:	Not reported
	Area Latitude_a:	Not reported
	Area Longitude_a:	Not reported
	Area Voluntary Remediation Project #_a:	Not reported
	Area Project Manger_a:	Not reported

Area Certificate Of Completion Date\_a:

Area Certificate Completion Acreage\_a:

Area Type Of Institutional Control \_a:

Area Nature Of Contaminants\_a:

Area Name\_b:

Area Address \_b:

Not reported

Not reported

Not reported

Not reported

Not reported

Not reported

**B&C EXXON #2-6327 - CHARLESTON** 

WV INST CONTROL S109283234 WV VCP N/A

Database(s)

EDR ID Number EPA ID Number

#### B&C EXXON #2-6327 - CHARLESTON (Continued)

Area City\_b: Not reported Area Approximate Size In Acres\_b: Not reported Area Latitude\_b: Not reported Area Longitude\_b: Not reported Area Voluntary Remediation Project #\_b: Not reported Area Project Manger\_b: Not reported Area Certificate Of Completion Date\_b: Not reported Area Certificate Completion Acreage\_b: Not reported Area Type Of Institutional Control b: Not reported Area Nature Of Contaminants\_b: Not reported Area Name \_c: Not reported Area Address \_c: Not reported Area City\_c: Not reported Area Approximate Size In Acres\_c: Not reported Area Latitude\_c: Not reported Area Longitude\_c: Not reported Not reported Area Voluntary Remediation Project #\_c: Area Project Manger c: Not reported Area Certificate Of Completion Date\_c: Not reported Area Certificate Completion Acreage\_c: Not reported Area Type Of Institutional Control \_c: Not reported Area Nature Of Contaminants\_c: Not reported Area Name d: Not reported Area Address \_d: Not reported Area City \_d: Not reported Area Approximate Size In Acres \_d: Not reported Area Latitude d: Not reported Area Longitude d: Not reported Area Voluntary Remediation Project # \_d: Not reported Area Project Manger \_d: Not reported Area Certificate Of Completion Date \_d: Not reported Area Certificate Completion Acreage \_d: Not reported Area Type Of Institutional Control d: Not reported Area Nature Of Contaminants\_d: Not reported Area Name\_e: Not reported Area Address \_e: Not reported Area City \_e: Not reported Area Approximate Size In Acres \_e: Not reported Area Latitude \_e: Not reported Area Longitude \_e: Not reported Area Voluntary Remediation Project # \_e: Not reported Area Project Manger \_e: Not reported Area Certificate Of Completion Date \_e: Not reported Not reported Area Certificate Completion Acreage \_e: Area Type Of Institutional Control \_e: Not reported Area Nature Of Contaminants\_e: Not reported Area Name\_f: Not reported Area Address \_f: Not reported Area City\_f: Not reported Area Approximate Size In Acres\_f: Not reported Area Latitude f: Not reported Area Longitude\_f: Not reported Area Voluntary Remediation Project #\_f: Not reported Area Project Manger\_f: Not reported Area Certificate Of Completion Date f: Not reported Area Certificate Completion Acreage f: Not reported Area Type Of Institutional Control \_f: Not reported

Database(s)

EDR ID Number EPA ID Number

#### B&C EXXON #2-6327 - CHARLESTON (Continued)

Area Nature Of Contaminants\_f: Not reported Not reported Area Name \_g: Area Address \_g: Not reported Area City \_g: Not reported Area Approximate Size In Acres \_g: Not reported Area Latitude \_g: Not reported Area Longitude \_g: Not reported Area Voluntary Remediation Project # \_g: Not reported Area Project Manger \_g: Not reported Area Certificate Of Completion Date \_g: Not reported Area Certificate Completion Acreage \_g: Not reported Area Type Of Institutional Control \_g: Not reported Area Nature Of Contaminants \_g: Not reported Area Name\_h: Not reported Area Address \_h: Not reported Area City \_h: Not reported Area Approximate Size In Acres \_h: Not reported Area Latitude \_h: Not reported Area Longitude \_h: Not reported Area Voluntary Remediation Project # \_h: Not reported Area Project Manger \_h: Not reported Area Certificate Of Completion Date \_h: Not reported Area Certificate Completion Acreage \_h: Not reported Area Type Of Institutional Control \_h: Not reported Area Nature Of Contaminants \_h: Not reported Not reported Area Name\_i: Area Address \_i: Not reported Area City i: Not reported Area Approximate Size In Acres \_i: Not reported Area Latitude \_i: Not reported Area Longitude \_i: Not reported Area Voluntary Remediation Project # \_i: Not reported Area Project Manger i: Not reported Area Certificate Of Completion Date \_i: Not reported Area Certificate Completion Acreage \_i: Not reported Area Type Of Institutional Control \_i: Not reported Area Nature Of Contaminants \_i: Not reported Area Name\_j: Not reported Area Address \_j: Not reported Not reported Area City \_j: Area Approximate Size In Acres \_j: Not reported Area Latitude \_j: Not reported Area Longitude \_j: Not reported Area Voluntary Remediation Project # \_j: Not reported Area Project Manger \_j: Not reported Area Certificate Of Completion Date \_j: Not reported Area Certificate Completion Acreage \_j: Not reported Area Type Of Institutional Control \_j: Not reported Area Nature Of Contaminants \_j: Not reported Area Name\_k: Not reported Area Address \_k: Not reported Area City \_k: Not reported Area Approximate Size In Acres \_k: Not reported Area Latitude \_k: Not reported Area Longitude k: Not reported Area Voluntary Remediation Project # \_k: Not reported Area Project Manger \_k: Not reported

Not reported

Not reported

Not reported

Not reported

03922-1

EDR ID Number Database(s) EPA ID Number

#### B&C EXXON #2-6327 - CHARLESTON (Continued)

Area Certificate Of Completion Date \_k: Area Certificate Completion Acreage \_k: Area Type Of Institutional Control \_k: Area Nature Of Contaminants \_k: EDR Link ID:

#### VCP:

Size (Acres): 0.82 38 20' 24" N 81 42' 12" W Lat/Long: Vol. Rem Project Number: 03922-1 Facility Id: 31 ExxonMobil Applicant Name: Approximate Size In Acres: 0.82 Latitude: 38 20' 24" N Longitude: 81 42' 12" W Project Manager: Long Certificate Of Completion Date: April 2002 Certificate Of Completion Acreage: 0.82 Type Of Institutional Control: Land Use Covenant Name Of Contaminants: Petroleum Area Name\_a: Not reported Area Address a: Not reported Area City\_a: Not reported Area Approximate Size In Acres\_a: Not reported Not reported Area Latitude\_a: Area Longitude\_a: Not reported Area Voluntary Remediation Project #\_a: Not reported Area Project Manger a: Not reported Area Certificate Of Completion Date\_a: Not reported Area Certificate Completion Acreage\_a: Not reported Area Type Of Institutional Control \_a: Not reported Area Nature Of Contaminants\_a: Not reported Area Name\_b: Not reported Not reported Area Address b: Area City\_b: Not reported Area Approximate Size In Acres\_b: Not reported Not reported Area Latitude b: Area Longitude\_b: Not reported Area Voluntary Remediation Project #\_b: Not reported Area Project Manger\_b: Not reported Area Certificate Of Completion Date\_b: Not reported Area Certificate Completion Acreage\_b: Not reported Area Type Of Institutional Control \_b: Not reported Area Nature Of Contaminants\_b: Not reported Not reported Area Name \_c: Area Address \_c: Not reported Area City\_c: Not reported Area Approximate Size In Acres\_c: Not reported Area Latitude\_c: Not reported Area Longitude c: Not reported Area Voluntary Remediation Project #\_c: Not reported Area Project Manger\_c: Not reported Area Certificate Of Completion Date\_c: Not reported Not reported Area Certificate Completion Acreage\_c: Area Type Of Institutional Control c: Not reported Area Nature Of Contaminants c: Not reported Area Name\_d: Not reported

Database(s)

EDR ID Number **EPA ID Number** 

## B&C EXXON #2-6327 - CHARLESTON (Continued)

Area Address \_d: Not reported Area City \_d: Area Approximate Size In Acres \_d: Area Latitude \_d: Area Longitude \_d: Area Voluntary Remediation Project # \_d: Area Project Manger \_d: Area Certificate Of Completion Date \_d: Area Certificate Completion Acreage d: Area Type Of Institutional Control \_d: Area Nature Of Contaminants\_d: Area Name\_e: Area Address \_e: Area City \_e: Area Approximate Size In Acres \_e: Area Latitude \_e: Area Longitude \_e: Area Voluntary Remediation Project # \_e: Area Project Manger \_e: Area Certificate Of Completion Date \_e: Area Certificate Completion Acreage \_e: Area Type Of Institutional Control \_e: Area Nature Of Contaminants\_e: Area Name\_f: Area Address \_f: Area City\_f: Area Approximate Size In Acres\_f: Area Latitude f: Area Longitude\_f: Area Voluntary Remediation Project #\_f: Area Project Manger\_f: Area Certificate Of Completion Date\_f: Area Certificate Completion Acreage f: Area Type Of Institutional Control \_f: Area Nature Of Contaminants\_f: Area Name \_g: Area Address \_g: Area City \_g: Area Approximate Size In Acres \_g: Area Latitude \_g: Area Longitude \_g: Area Voluntary Remediation Project # \_g: Area Project Manger \_g: Area Certificate Of Completion Date \_g: Area Certificate Completion Acreage \_g: Area Type Of Institutional Control \_g: Area Nature Of Contaminants \_g: Area Name\_h: Area Address \_h: Area City \_h: Not reported Area Approximate Size In Acres \_h: Not reported Area Latitude \_h: Not reported Area Longitude \_h: Not reported Area Voluntary Remediation Project # \_h: Not reported Area Project Manger h: Not reported Area Certificate Of Completion Date h: Not reported Area Certificate Completion Acreage \_h: Not reported

Not reported Not reported

Database(s)

EDR ID Number EPA ID Number

## B&C EXXON #2-6327 - CHARLESTON (Continued)

Area Type Of Institutional Control \_h: Not reported Area Nature Of Contaminants \_h: Not reported Area Name\_i: Not reported Area Address \_i: Not reported Area City \_i: Not reported Area Approximate Size In Acres \_i: Not reported Area Latitude \_i: Not reported Area Longitude \_i: Not reported Area Voluntary Remediation Project # \_i: Not reported Area Project Manger \_i: Not reported Area Certificate Of Completion Date \_i: Not reported Area Certificate Completion Acreage \_i: Not reported Area Type Of Institutional Control \_i: Not reported Area Nature Of Contaminants \_i: Not reported Area Name\_j: Not reported Area Address \_j: Not reported Area City \_j: Not reported Area Approximate Size In Acres \_j: Not reported Area Latitude \_j: Not reported Area Longitude \_j: Not reported Area Voluntary Remediation Project # \_j: Not reported Area Project Manger \_j: Not reported Area Certificate Of Completion Date \_i: Not reported Area Certificate Completion Acreage \_j: Not reported Area Type Of Institutional Control \_j: Not reported Area Nature Of Contaminants \_j: Not reported Area Name k: Not reported Area Address k: Not reported Area City \_k: Not reported Area Approximate Size In Acres \_k: Not reported Area Latitude \_k: Not reported Area Longitude \_k: Not reported Area Voluntary Remediation Project # k: Not reported Area Project Manger \_k: Not reported Area Certificate Of Completion Date \_k: Not reported Area Certificate Completion Acreage \_k: Not reported Area Type Of Institutional Control \_k: Not reported Area Nature Of Contaminants \_k: Not reported Area Nature Of Contaminants \_k: Not reported EDR Link ID: 03922-1

#### 40 WARD IMPOUNDMENT (UPPER) DAM ENE 1/4-1/2 KANAWHA (County), WV 0.409 mi. 2160 ft. COAL ASH: **Relative:** ld: 03903 Higher South Charleston Location: Actual: Latitude Deg: 38 786 ft. Latitude Min: 21 Latitude Sec: 7 Longitude Deg: 81 Longitude Min: 41 Longitude Sec: 58

Type/Category:

Condition:

waste disposal

satisfactory

# WV COAL ASH S110324548 N/A

Map ID	Г	MAP FINDINGS		
Direction	ų_			
Distance Elevation	Site		Database(s)	EDR ID Number EPA ID Number
	WARD IMPOUNDMENT (UPPE	ER) DAM (Continued)		S110324548
	Latitude: Longitude:	Not reported Not reported		
	Permit #: Status:	Not reported		
	Status.	Not reported		
H41 NNE 1/4-1/2 0.442 mi.	CAMC-MEMORIAL DIVISION 3200 MACCORKLE AVE S E CHARLESTON, WV 25304	WV Fin	WV LUST WV UST ancial Assurance	U003546284 N/A
2336 ft.	Site 1 of 3 in cluster H			
Relative: Lower	LUST: Facility ID:	2-002202		
Actual:	Leak Number:	90-002-L20		
577 ft.	Priority: Project Manager:	0 Long, Dave		
	Confirmed Release Date:			
	Cleanup Initiated Date: Cleanup Complete Date:	07/09/1990 09/06/1990		
	EDR Link ID:	2-002202		
	Facility ID:	2-002202		
	Leak Number:	95-011		
	Priority: Project Manager:	Soil contamination only Long, Dave		
	Confirmed Release Date:			
	Cleanup Initiated Date:	01/23/1995		
	Cleanup Complete Date: EDR Link ID:	10/30/1997 2-002202		
	UST: Facility ID:	2002202		
	Owner:	CHARLESTON AREA MEDICAL CENTER, INC.		
	Owner Address:	501 MORRIS ST		
	Owner Address 2: Owner City,St,Zip:	Not reported CHARLESTON, WV 25301 NA		
	Owner Telephone:	304-388-6850		
	Tank ID:	1		
	Tank Status:	Currently in Use		
	Tank Substance: Tank Capacity:	Diesel 6000		
	Date Last Used:	Not reported		
	Date Closed:	Not reported		
	Closure Status:	Not listed		
	Tank Material: Piping Material:	Fiberglass Reinforced Plastic Fiberglass Reinforced Plastic		
	Overfill Installed:	Yes		
	Installed Spill Protection:	Yes		
	Cathodic Protection Metho			
	Compartment: Latitude:	N 38.32987700000003		
	Longitude:	81.604654999999994		

Tank ID: 6 Tank Status: Currently in Use

Database(s)

EDR ID Number EPA ID Number

#### **CAMC-MEMORIAL DIVISION (Continued)**

Tank Substance: Diesel 6000 Tank Capacity: Date Last Used: Not reported Date Closed: Not reported **Closure Status:** Not listed **Fiberglass Reinforced Plastic** Tank Material: Piping Material: Fiberglass Reinforced Plastic Overfill Installed: Yes Installed Spill Protection: Yes Cathodic Protection Method: Yes Compartment: Ν Latitude: 38.32987700000003 81.604654999999994 Longitude:

#### Tank ID:

Tank Status: Tank Substance: Tank Capacity: Date Last Used: Date Closed: Closure Status: Tank Material: Piping Material: Overfill Installed: Installed Spill Protection: Cathodic Protection Method: Compartment: Latitude: Longitude:

#### D2 Permanently Out of Service Diesel 10000 12/07/1998 12/08/1998 Tank removed from ground Cathodically Protected Steel Unprotected Steel No No Yes N 38.32987700000003 81.604654999999994

#### Tank ID:

Tank Status: Tank Substance: Tank Capacity: Date Last Used: Date Closed: Closure Status: Tank Material: Piping Material: Overfill Installed: Installed Spill Protection: Cathodic Protection Method: Compartment: Latitude: Longitude:

#### Tank ID:

Tank Status: Tank Substance: Tank Capacity: Date Last Used: Date Closed: Closure Status: Tank Material:

#### Permanently Out of Service Gasoline 4000 12/15/1989 04/30/1990 Tank removed from ground Cathodically Protected Steel Unprotected Steel No No No No No No Sa.32987700000003 81.604654999999994

D4

D3

Permanently Out of Service Diesel 1000 08/12/1993 08/12/1993 Tank removed from ground Asphalt Coated or Bare Steel

Database(s)

EDR ID Number EPA ID Number

## **CAMC-MEMORIAL DIVISION (Continued)**

Unprotected Steel
No
No
No
Ν
38.32987700000003
81.604654999999994

Tank ID:	D5
<b>Tank Status:</b>	Permanently Out of Service
Tank Substance:	Diesel
Tank Capacity:	1000
Date Last Used:	01/20/1995
Date Closed:	01/24/1995
Closure Status:	Tank removed from ground
Tank Material:	Asphalt Coated or Bare Steel
Piping Material:	Unprotected Steel
Overfill Installed:	No
Installed Spill Protection:	No
Cathodic Protection Method:	No
Overfill Installed:	No
Installed Spill Protection:	No

WV Financial Assurance:

VV FINANCIAI ASSUIANCE.	
Policy:	HPI G24500746 001
ld #:	2-002202
Owner Name:	CHARLESTON AREA MEDICAL CENTER, INC.
Owner Address:	501 MORRIS ST
Owner Address:	Not reported
Owner City:	CHARLESTON
Owner State:	WV
Owner Zip:	25301
Owner Phone:	304-388-6850
Tank Id #:	1
Tank Capacity:	6000
Begin Date:	05/01/2012
End Date:	05/01/2015
Cancel Date:	Not reported
Policy Name:	ILLINOIS UNION INSURANCE COMPANY
Tank Material:	Fiberglass Reinforced Plastic
Tank Option:	Tank Mod (Sec. Tank Option)
Pipe Material:	Fiberglass Reinforced Plastic
Pipe Option:	Double-Walled
	100.15
Policy:	12345
ld #:	2-002202
Owner Name:	CHARLESTON AREA MEDICAL CENTER, INC.
Owner Address:	501 MORRIS ST
Owner Address:	Not reported
Owner City: Owner State:	CHARLESTON WV
Owner Zip: Owner Phone:	25301
Tank Id #:	304-388-6850 1
	6000
Tank Capacity:	0000

Database(s)

EDR ID Number EPA ID Number

#### **CAMC-MEMORIAL DIVISION (Continued)**

Begin Date: 06/14/1995 10/01/1997 End Date: Cancel Date: 10/01/1997 Policy Name: STATE INSURANCE FUND Tank Material: **Fiberglass Reinforced Plastic** Tank Option: Tank Mod (Sec. Tank Option) Pipe Material: Fiberglass Reinforced Plastic Pipe Option: Double-Walled Policy: 12345 2-002202 ld #: Owner Name: CHARLESTON AREA MEDICAL CENTER, INC. Owner Address: 501 MORRIS ST Owner Address: Not reported CHARLESTON Owner City: WV Owner State: Owner Zip: 25301 Owner Phone: 304-388-6850 Tank Id #: 6 6000 Tank Capacity: Begin Date: 06/14/1995 End Date: 10/01/1997 Cancel Date: 10/01/1997 STATE INSURANCE FUND Policy Name: Tank Material: **Fiberglass Reinforced Plastic** Tank Option: Tank Mod (Sec. Tank Option) Pipe Material: Fiberglass Reinforced Plastic Pipe Option: Double-Walled Policy: 001021700 2-002202 ld #: Owner Name: CHARLESTON AREA MEDICAL CENTER, INC. **Owner Address: 501 MORRIS ST** Owner Address: Not reported CHARLESTON Owner City: Owner State: WV Owner Zip: 25301 304-388-6850 Owner Phone: Tank Id #: 1 6000 Tank Capacity: Begin Date: 05/01/2011 End Date: 05/01/2012 Cancel Date: Not reported **IRONSHORE SPECIALTY INSURANCE CO** Policy Name: Tank Material: Fiberglass Reinforced Plastic Tank Option: Tank Mod (Sec. Tank Option) Pipe Material: Fiberglass Reinforced Plastic Pipe Option: Double-Walled Policy: USC 3569323-06 ld #: 2-002202 **Owner Name:** CHARLESTON AREA MEDICAL CENTER, INC. 501 MORRIS ST **Owner Address:** Owner Address: Not reported Owner City: CHARLESTON **Owner State:** WV Owner Zip: 25301

Database(s)

EDR ID Number EPA ID Number

#### **CAMC-MEMORIAL DIVISION (Continued)**

Owner Phone: 304-388-6850 Tank Id #: 1 Tank Capacity: 6000 Begin Date: 05/01/2006 End Date: 05/01/2007 Cancel Date: Not reported Policy Name: ZURICH INSURANCE COMPANY Tank Material: Fiberglass Reinforced Plastic Tank Option: Tank Mod (Sec. Tank Option) Pipe Material: Fiberglass Reinforced Plastic Double-Walled Pipe Option: HPI G24500746 001 Policy: Id #: 2-002202 CHARLESTON AREA MEDICAL CENTER, INC. Owner Name: Owner Address: 501 MORRIS ST Owner Address: Not reported CHARLESTON Owner City: Owner State: WV 25301 Owner Zip: 304-388-6850 Owner Phone: Tank Id #: 6 6000 Tank Capacity: Begin Date: 05/01/2012 End Date: 05/01/2015 Cancel Date: Not reported ILLINOIS UNION INSURANCE COMPANY Policy Name: Tank Material: Fiberglass Reinforced Plastic Tank Option: Tank Mod (Sec. Tank Option) Pipe Material: Fiberglass Reinforced Plastic Pipe Option: Double-Walled Policy: USC 3569323-13 ld #: 2-002202 **Owner Name:** CHARLESTON AREA MEDICAL CENTER, INC. Owner Address: 501 MORRIS ST Owner Address: Not reported Owner City: CHARLESTON Owner State: WV 25301 Owner Zip: 304-388-6850 Owner Phone: Tank Id #: 1 Tank Capacity: 6000 05/01/2010 Begin Date: End Date: 05/01/2011 Cancel Date: Not reported Policy Name: ZURICH INSURANCE COMPANY Tank Material: **Fiberglass Reinforced Plastic** Tank Option: Tank Mod (Sec. Tank Option) Pipe Material: **Fiberglass Reinforced Plastic** Double-Walled Pipe Option: USC 3569323-13 Policy: ld #: 2-002202 CHARLESTON AREA MEDICAL CENTER, INC. Owner Name: Owner Address: **501 MORRIS ST** Owner Address: Not reported

Database(s)

EDR ID Number EPA ID Number

#### **CAMC-MEMORIAL DIVISION (Continued)**

Owner City: CHARLESTON WV Owner State: Owner Zip: 25301 Owner Phone: 304-388-6850 Tank Id #: 6 6000 Tank Capacity: 05/01/2010 Begin Date: End Date: 05/01/2011 Cancel Date: Not reported Policy Name: ZURICH INSURANCE COMPANY Tank Material: **Fiberglass Reinforced Plastic** Tank Mod (Sec. Tank Option) Tank Option: Fiberglass Reinforced Plastic Pipe Material: Pipe Option: Double-Walled Policy: 001021700 ld #: 2-002202 Owner Name: CHARLESTON AREA MEDICAL CENTER, INC. Owner Address: 501 MORRIS ST Owner Address: Not reported CHARLESTON Owner City: Owner State: WV Owner Zip: 25301 Owner Phone: 304-388-6850 Tank Id #: 6 Tank Capacity: 6000 Begin Date: 05/01/2011 End Date: 05/01/2012 Cancel Date: Not reported **IRONSHORE SPECIALTY INSURANCE CO** Policy Name: Tank Material: Fiberglass Reinforced Plastic Tank Option: Tank Mod (Sec. Tank Option) Pipe Material: Fiberglass Reinforced Plastic Double-Walled Pipe Option: USC 3569323-12 Policy: Id #: 2-002202 CHARLESTON AREA MEDICAL CENTER, INC. Owner Name: Owner Address: 501 MORRIS ST Owner Address: Not reported CHARLESTON Owner City: Owner State: WV Owner Zip: 25301 304-388-6850 Owner Phone: Tank Id #: 6 6000 Tank Capacity: Begin Date: 05/01/2009 End Date: 05/01/2010 Cancel Date: Not reported Policy Name: ZURICH INSURANCE COMPANY Fiberglass Reinforced Plastic Tank Material: Tank Option: Tank Mod (Sec. Tank Option) Fiberglass Reinforced Plastic Pipe Material: Pipe Option: Double-Walled Policy: USC 3569323-06 ld #: 2-002202

# U003546284

Database(s)

EDR ID Number **EPA ID Number** 

### CAMC-MEMORIAL DIVISION (Continued)

Owner Name: Owner Address: Owner Address: Owner City: Owner State: Owner Zip: Owner Phone: Tank Id #: Tank Capacity: Begin Date: End Date: Cancel Date: Policy Name: Tank Material: Tank Option: Pipe Material: Pipe Option:	CHARLESTON AREA MEDICAL CENTER, INC. 501 MORRIS ST Not reported CHARLESTON WV 25301 304-388-6850 6 6 6000 05/01/2006 05/01/2007 Not reported ZURICH INSURANCE COMPANY Fiberglass Reinforced Plastic Tank Mod (Sec. Tank Option) Fiberglass Reinforced Plastic Double-Walled
Policy: Id #: Owner Name: Owner Address: Owner Address: Owner City: Owner State: Owner Zip: Owner Phone: Tank Id #: Tank Capacity: Begin Date: End Date: Cancel Date: Policy Name: Tank Material: Tank Option: Pipe Material: Pipe Option:	USC 3569323-12 2-002202 CHARLESTON AREA MEDICAL CENTER, INC. 501 MORRIS ST Not reported CHARLESTON WV 25301 304-388-6850 1 6000 05/01/2009 05/01/2009 05/01/2010 Not reported ZURICH INSURANCE COMPANY Fiberglass Reinforced Plastic Tank Mod (Sec. Tank Option) Fiberglass Reinforced Plastic Double-Walled

#### H42 **FMC - PEROXIDE PLANT** NNE 3200 MACCORKLE AVE. 1/4-1/2 SOUTH CHARLESTON, WV 0.442 mi. 2336 ft. Site 2 of 3 in cluster H VCP: Relative: Lower Size (Acres): 28.74 Lat/Long: 38 21' 50.13" N 81 42' 20.86" W Actual: Vol. Rem Project Number: 09260 577 ft. Facility Id: 174 Applicant Name: **FMC** Corporation Approximate Size In Acres: 28.74 38 21' 50.13" N Latitude: 81 42' 20.86" W Longitude: Project Manager: Hight Certificate Of Completion Date: Not reported Certificate Of Completion Acreage: Not reported Type Of Institutional Control:

Name Of Contaminants:

Not reported

Hydrogen Peroxide Plant

#### WV VCP S108038440 N/A

U003546284

Database(s)

EDR ID Number EPA ID Number

# FMC - PEROXIDE PLANT (Continued)

Area Name\_a: Not reported Not reported Area Address\_a: Not reported Area City\_a: Area Approximate Size In Acres\_a: Not reported Area Latitude\_a: Not reported Area Longitude\_a: Not reported Area Voluntary Remediation Project #\_a: Not reported Area Project Manger\_a: Not reported Area Certificate Of Completion Date a: Not reported Area Certificate Completion Acreage\_a: Not reported Area Type Of Institutional Control \_a: Not reported Area Nature Of Contaminants\_a: Not reported Area Name\_b: Not reported Area Address \_b: Not reported Area City\_b: Not reported Area Approximate Size In Acres\_b: Not reported Area Latitude\_b: Not reported Area Longitude b: Not reported Area Voluntary Remediation Project #\_b: Not reported Area Project Manger\_b: Not reported Area Certificate Of Completion Date\_b: Not reported Area Certificate Completion Acreage\_b: Not reported Area Type Of Institutional Control \_b: Not reported Area Nature Of Contaminants\_b: Not reported Not reported Area Name \_c: Not reported Area Address \_c: Area City c: Not reported Area Approximate Size In Acres\_c: Not reported Area Latitude\_c: Not reported Area Longitude\_c: Not reported Area Voluntary Remediation Project #\_c: Not reported Area Project Manger\_c: Not reported Area Certificate Of Completion Date c: Not reported Area Certificate Completion Acreage\_c: Not reported Area Type Of Institutional Control \_c: Not reported Area Nature Of Contaminants\_c: Not reported Area Name d: Not reported Area Address \_d: Not reported Area City \_d: Not reported Area Approximate Size In Acres \_d: Not reported Area Latitude \_d: Not reported Area Longitude \_d: Not reported Area Voluntary Remediation Project # \_d: Not reported Area Project Manger \_d: Not reported Area Certificate Of Completion Date \_d: Not reported Area Certificate Completion Acreage \_d: Not reported Area Type Of Institutional Control \_d: Not reported Area Nature Of Contaminants\_d: Not reported Area Name\_e: Not reported Area Address \_e: Not reported Area City e: Not reported Area Approximate Size In Acres \_e: Not reported Area Latitude \_e: Not reported Area Longitude \_e: Not reported Area Voluntary Remediation Project # \_e: Not reported Area Project Manger e: Not reported Area Certificate Of Completion Date \_e: Not reported

## S108038440

Database(s)

EDR ID Number EPA ID Number

# FMC - PEROXIDE PLANT (Continued)

Area Certificate Completion Acreage \_e: Not reported Area Type Of Institutional Control \_e: Not reported Area Nature Of Contaminants\_e: Not reported Area Name f: Not reported Area Address \_f: Not reported Area City\_f: Not reported Area Approximate Size In Acres\_f: Not reported Area Latitude\_f: Not reported Area Longitude f: Not reported Area Voluntary Remediation Project #\_f: Not reported Area Project Manger\_f: Not reported Area Certificate Of Completion Date\_f: Not reported Area Certificate Completion Acreage\_f: Not reported Area Type Of Institutional Control \_f: Not reported Area Nature Of Contaminants\_f: Not reported Area Name \_g: Not reported Area Address \_g: Not reported Area City \_g: Not reported Area Approximate Size In Acres \_g: Not reported Area Latitude \_g: Not reported Area Longitude \_g: Not reported Area Voluntary Remediation Project # \_g: Not reported Area Project Manger \_g: Not reported Area Certificate Of Completion Date \_g: Not reported Area Certificate Completion Acreage \_g: Not reported Not reported Area Type Of Institutional Control \_g: Area Nature Of Contaminants \_g: Not reported Area Name h: Not reported Area Address \_h: Not reported Area City \_h: Not reported Area Approximate Size In Acres \_h: Not reported Area Latitude \_h: Not reported Not reported Area Longitude h: Area Voluntary Remediation Project # \_h: Not reported Not reported Area Project Manger \_h: Area Certificate Of Completion Date \_h: Not reported Area Certificate Completion Acreage \_h: Not reported Area Type Of Institutional Control \_h: Not reported Area Nature Of Contaminants \_h: Not reported Not reported Area Name\_i: Area Address \_i: Not reported Area City \_i: Not reported Area Approximate Size In Acres \_i: Not reported Area Latitude \_i: Not reported Area Longitude \_i: Not reported Area Voluntary Remediation Project # \_i: Not reported Area Project Manger \_i: Not reported Area Certificate Of Completion Date \_i: Not reported Area Certificate Completion Acreage \_i: Not reported Area Type Of Institutional Control \_i: Not reported Area Nature Of Contaminants i: Not reported Area Name\_j: Not reported Area Address \_j: Not reported Not reported Area City \_j: Area Approximate Size In Acres \_j: Not reported Area Latitude i: Not reported Area Longitude \_j: Not reported

# S108038440

MAP FINDINGS

Database(s)

EDR ID Number EPA ID Number

# FMC - PEROXIDE PLANT (Continued)

Area Voluntary Remediation Project # _j: Area Project Manger _j: Area Certificate Of Completion Date _j: Area Certificate Completion Acreage _j: Area Type Of Institutional Control _j: Area Nature Of Contaminants _j: Area Name_k: Area Address _k: Area Address _k: Area City _k: Area City _k: Area Latitude _k: Area Latitude _k: Area Voluntary Remediation Project # _k: Area Project Manger _k: Area Certificate Of Completion Date _k: Area Type Of Institutional Control _k: Area Type Of Institutional Control _k:	Not reported Not reported
Area Certificate Completion Acreage _k:	Not reported
Area Nature Of Contaminants k:	Not reported
Area Nature Of Contaminants _k:	Not reported
EDR Link ID:	09260

0.442 mi. RCRA-CESQG	
2336 ft. Site 3 of 3 in cluster H RAATS	
Relative: 2020 COR ACTION	
RCRA-TSDF:	
Actual: Date form received by agency: 09/23/2013	
577 ft. Facility name: FMC CORP - HYDROGEN PEROXIDE DIVISION	
Facility address: 3200 MACCORKLE AVE	
SOUTH CHARLESTON, WV 25303	
EPA ID: WVD005005079	
Mailing address: P.O. BOX 18465	
SOUTH CHARLESTON, WV 25303	
Contact: FRANKLIN W FLOWERS	
Contact address: P.O. BOX 18465	
SOUTH CHARLESTON, WV 25303	
Contact country: US	
Contact telephone: 304-549-6954	
Contact email: FRANK.FLOWERS@FMC.COM	
EPA Region: 03	
Land type: Private	
Classification: TSDF	
Description: Handler is engaged in the treatment, storage or disposal of hazardous waste	
Classification: Conditionally Exempt Small Quantity Generator	
Description: Handler: generates 100 kg or less of hazardous waste per calendar	
month, and accumulates 1000 kg or less of hazardous waste at any time;	
or generates 1 kg or less of acutely hazardous waste per calendar	
month, and accumulates at any time: 1 kg or less of acutely hazardous	
waste; or 100 kg or less of any residue or contaminated soil, waste or	
other debris resulting from the cleanup of a spill, into or on any	
land or water, of acutely hazardous waste; or generates 100 kg or less	
of any residue or contaminated soil, waste or other debris resulting	
from the cleanup of a spill, into or on any land or water, of acutely	

EDR ID Number Database(s) EPA ID Number

# FMC CORP - HYDROGEN PEROXIDE DIVISION (Continued)

hazardous waste during any calendar month, and accumulates at any time: 1 kg or less of acutely hazardous waste; or 100 kg or less of any residue or contaminated soil, waste or other debris resulting from the cleanup of a spill, into or on any land or water, of acutely hazardous waste

Owner/Operator Summary:	
Owner/operator name:	FMC
Owner/operator address:	Not reported
Owner/operator country:	Not reported
Owner/operator country: Owner/operator telephone:	Not reported Not reported
Legal status:	Private
Owner/Operator Type:	Owner
Owner/Op start date:	01/01/1980
Owner/Op end date:	Not reported
Owner/operator name:	FMC
Owner/operator address:	Not reported
	Not reported
Owner/operator country:	Not reported
Owner/operator telephone:	Not reported
Legal status:	Private
Owner/Operator Type:	Operator
Owner/Op start date:	01/01/1980
Owner/Op end date:	Not reported
Handler Activities Summary: U.S. importer of hazardous was Mixed waste (haz. and radioar Recycler of hazardous waste: Transporter of hazardous was Treater, storer or disposer of H Underground injection activity On-site burner exemption: Furnace exemption: Used oil fuel burner: Used oil fuel burner: Used oil fuel burner: Used oil processor: User oil refiner: Used oil fuel marketer to burn Used oil Specification marketer Used oil transfer facility: Used oil transporter:	ctive): No No te: No HW: No No No No No No No No No
Historical Generators:	
Date form received by agency Site name:	FMC CORP - HYDROGEN PEROXIDE DIVISION
Classification:	Conditionally Exempt Small Quantity Generator
Classification.	Conditionally Exempt Small Quantity Generator
. Waste code:	D001
. Waste name:	IGNITABLE WASTE
. Waste code:	D002
. Waste name:	CORROSIVE WASTE
. Waste code:	D003

Database(s)

EDR ID Number EPA ID Number

Waste name:	REACTIVE WASTE	
	D004	
Waste code: Waste name:	D004 ARSENIC	
waste name.	ARGENIC	
Waste code:	D007	
Naste name:	CHROMIUM	
Waste code:	F001	
Waste name:	THE FOLLOWING SPENT HALOGENATED SOLVENTS UP TETRACHLOROETHYLENE, TRICHLORETHYLENE, MET 1,1,1-TRICHLOROETHANE, CARBON TETRACHLORIDE FLUOROCARBONS; ALL SPENT SOLVENT MIXTURES/B CONTAINING, BEFORE USE, A TOTAL OF TEN PERCEN ONE OR MORE OF THE ABOVE HALOGENATED SOLVE IN F002, F004, AND F005; AND STILL BOTTOMS FROM T SPENT SOLVENTS AND SPENT SOLVENT MIXTURES.	HYLENE CHLORIDE, AND CHLORINATED LENDS USED IN DEGREASII T OR MORE (BY VOLUME) C NTS OR THOSE SOLVENTS
Waste code:	F002	
Waste name:	THE FOLLOWING SPENT HALOGENATED SOLVENTS: T METHYLENE CHLORIDE, TRICHLOROETHYLENE, 1,1,1- CHLOROBENZENE, 1,1,2-TRICHLORO-1,2,2-TRIFLUORO ORTHO-DICHLOROBENZENE, TRICHLOROFLUOROMET TRICHLOROETHANE; ALL SPENT SOLVENT MIXTURES, USE, A TOTAL OF TEN PERCENT OR MORE (BY VOLUM ABOVE HALOGENATED SOLVENTS OR THOSE SOLVEN F005; AND STILL BOTTOMS FROM THE RECOVERY OF SPENT SOLVENT MIXTURES.	TRICHLOROETHANE, DETHANE, "HANE, AND 1,1,2, 'BLENDS CONTAINING, BEF IE) OF ONE OR MORE OF TH ITS LISTED IN F001, F004, A
Waste code: Waste name:	F003 THE FOLLOWING SPENT NONHALOGENATED SOLVEN ACETATE, ETHYL BENZENE, ETHYL ETHER, METHYL IS ALCOHOL, CYCLOHEXANONE, AND METHANOL; ALL SF MIXTURES/BLENDS CONTAINING, BEFORE USE, ONLY NONHALOGENATED SOLVENTS; AND ALL SPENT SOLV CONTAINING, BEFORE USE, ONE OR MORE OF THE AE SOLVENTS, AND A TOTAL OF TEN PERCENT OR MORE MORE OF THOSE SOLVENTS LISTED IN F001, F002, F00 BOTTOMS FROM THE RECOVERY OF THESE SPENT SO MIXTURES.	SOBUTYL KÉTONE, N-BÚTYL PENT SOLVENT THE ABOVE SPENT /ENT MIXTURES/BLENDS SOVE NONHALOGENATED (BY VOLUME) OF ONE OR 04, AND F005; AND STILL
Waste code: Waste name:	F004 THE FOLLOWING SPENT NONHALOGENATED SOLVEN AND NITROBENZENE; AND THE STILL BOTTOMS FROM SOLVENTS; ALL SPENT SOLVENT MIXTURES/BLENDS ( TOTAL OF TEN PERCENT OR MORE (BY VOLUME) OFO NONHALOGENATED SOLVENTS OR THOSE SOLVENTS F005; AND STILL BOTTOMS FROM THE RECOVERY OF SPENT SOLVENT MIXTURES.	I THE RECOVERY OF THESE CONTAINING, BEFORE USE, NE OR MORE OF THE ABOV LISTED IN F001, F002, AND
Waste code: Waste name:	F005 THE FOLLOWING SPENT NONHALOGENATED SOLVEN KETONE, CARBON DISULFIDE, ISOBUTANOL, PYRIDINE 2-ETHOXYETHANOL, AND 2-NITROPROPANE; ALL SPEN CONTAINING, BEFORE USE, A TOTAL OF TEN PERCEN ONE OR MORE OF THE ABOVE NONHALOGENATED SO LISTED IN F001, F002, OR F004; AND STILL BOTTOMS F	E, BENZENE, NT SOLVENT MIXTURES/BLE T OR MORE(BY VOLUME) O DLVENTS OR THOSE SOLVE

Database(s) EPA ID I

EDR ID Number EPA ID Number

1000108868

#### FMC CORP - HYDROGEN PEROXIDE DIVISION (Continued) THESE SPENT SOLVENTS AND SPENT SOLVENT MIXTURES. Date form received by agency: 09/20/2010 FMC CORP - HYDROGEN PEROXIDE DIVISION Site name: Classification: Conditionally Exempt Small Quantity Generator Date form received by agency: 04/23/2009 Site name: FMC CORP - HYDROGEN PEROXIDE DIVISION Classification: Conditionally Exempt Small Quantity Generator Date form received by agency: 04/22/2009 FMC CORP - HYDROGEN PEROXIDE DIVISION Site name: Classification: Large Quantity Generator Date form received by agency: 09/24/2007 Site name: FMC CORP - HYDROGEN PEROXIDE DIVISION Conditionally Exempt Small Quantity Generator Classification: Date form received by agency: 11/09/2006 FMC CORP - HYDROGEN PEROXIDE DIVISION Site name: Classification: Conditionally Exempt Small Quantity Generator Date form received by agency: 10/13/2005 Site name: F M C CORP - HYDROGEN PEROXIDE DIVISION Classification: Conditionally Exempt Small Quantity Generator Date form received by agency: 09/27/2000 Site name: F M C CORP - SPECIALTY CHEM DIV Classification: Conditionally Exempt Small Quantity Generator Date form received by agency: 03/01/1994 Site name: F M C CORP - SPECIALTY CHEM DIV Classification: Conditionally Exempt Small Quantity Generator Date form received by agency: 03/05/1992 FMC CORPORATION SPRING HILL PLANT Site name: Classification: Large Quantity Generator Date form received by agency: 02/23/1990 Site name: FMC CORPORATION Classification: Large Quantity Generator Date form received by agency: 11/19/1980 F M C CORP - SPECIALTY CHEM DIV Site name: Classification: Not a generator, verified Waste code: D001 Waste name: **IGNITABLE WASTE** Waste code: D002 Waste name: CORROSIVE WASTE Waste code: D003 REACTIVE WASTE Waste name: D007 Waste code:

Waste name: CHROMIUM

Map ID		MAP FINDINGS		
Direction Distance Elevation	Site		Database(s)	EDR ID Number EPA ID Number
	FMC CORP - HYDROGEN P	EROXIDE DIVISION (Continued)		1000108868
	. Waste code: . Waste name:	F001 THE FOLLOWING SPENT HALOGENATED SOLVENTS TETRACHLOROETHYLENE, TRICHLORETHYLENE, M 1,1,1-TRICHLOROETHANE, CARBON TETRACHLORI FLUOROCARBONS; ALL SPENT SOLVENT MIXTURE CONTAINING, BEFORE USE, A TOTAL OF TEN PERC ONE OR MORE OF THE ABOVE HALOGENATED SOL IN F002, F004, AND F005; AND STILL BOTTOMS FRO SPENT SOLVENTS AND SPENT SOLVENT MIXTURES	METHYLENE CHI DE AND CHLOR S/BLENDS USEI CENT OR MORE VENTS OR THC M THE RECOVE	LORIDE, NATED D IN DEGREASING (BY VOLUME) OF ISE SOLVENTS LISTEE
	. Waste code: . Waste name:	F002 THE FOLLOWING SPENT HALOGENATED SOLVENTS METHYLENE CHLORIDE, TRICHLOROETHYLENE, 1, CHLOROBENZENE, 1,1,2-TRICHLORO-1,2,2-TRIFLUC ORTHO-DICHLOROBENZENE, TRICHLOROFLUOROM TRICHLOROETHANE; ALL SPENT SOLVENT MIXTUR USE, A TOTAL OF TEN PERCENT OR MORE (BY VOL ABOVE HALOGENATED SOLVENTS OR THOSE SOLV F005; AND STILL BOTTOMS FROM THE RECOVERY SPENT SOLVENT MIXTURES.	1,1-TRICHLORO DROETHANE, METHANE, AND ES/BLENDS CO LUME) OF ONE ( VENTS LISTED I	ETHANE, 1,1,2, NTAINING, BEFORE DR MORE OF THE N F001, F004, AND
	. Waste code: . Waste name:	F003 THE FOLLOWING SPENT NONHALOGENATED SOLV ACETATE, ETHYL BENZENE, ETHYL ETHER, METHY ALCOHOL, CYCLOHEXANONE, AND METHANOL; ALI MIXTURES/BLENDS CONTAINING, BEFORE USE, ON NONHALOGENATED SOLVENTS; AND ALL SPENT SO CONTAINING, BEFORE USE, ONE OR MORE OF THE SOLVENTS, AND A TOTAL OF TEN PERCENT OR MC MORE OF THOSE SOLVENTS LISTED IN F001, F002, BOTTOMS FROM THE RECOVERY OF THESE SPENT MIXTURES.	L ISOBUTYL KE L SPENT SOLVE ILY THE ABOVE OLVENT MIXTUF ABOVE NONHA DRE (BY VOLUM F004, AND F005	TONE, N-BUTYL NT SPENT RES/BLENDS ALOGENATED E) OF ONE OR ; AND STILL
	. Waste code: . Waste name:	F005 THE FOLLOWING SPENT NONHALOGENATED SOLV KETONE, CARBON DISULFIDE, ISOBUTANOL, PYRID 2-ETHOXYETHANOL, AND 2-NITROPROPANE; ALL S CONTAINING, BEFORE USE, A TOTAL OF TEN PERC ONE OR MORE OF THE ABOVE NONHALOGENATED LISTED IN F001, F002, OR F004; AND STILL BOTTOM THESE SPENT SOLVENTS AND SPENT SOLVENT MI	DINE, BENZENE, PENT SOLVENT ENT OR MORE( SOLVENTS OR IS FROM THE RI	MIXTURES/BLENDS BY VOLUME) OF THOSE SOLVENTS
	. Waste code: . Waste name:	P022 CARBON DISULFIDE		
	. Waste code: . Waste name:	U013 Not Defined		
	Date form received by a Site name: Classification:	gency: 08/15/1980 F M C CORP - SPECIALTY CHEM DIV Large Quantity Generator		
	. Waste code: . Waste name:	D000 Not Defined		
	. Waste code: . Waste name:	D001 IGNITABLE WASTE		

Database(s)

EDR ID Number EPA ID Number

. Waste code:		
. Waste name:	CORROSIVE WASTE	
. Waste code:	D003	
. Waste name:	REACTIVE WASTE	
. Waste code:	D007	
. Waste name:	CHROMIUM	
. Waste code:	D018	
. Waste name:	BENZENE	
. Waste code:	D039	
. Waste code:	TETRACHLOROETHYLENE	
. Waste code:		
. Waste name:	THE FOLLOWING SPENT HALOGENATED SOLVENTS TETRACHLOROETHYLENE, TRICHLORETHYLENE, M 1,1,1-TRICHLOROETHANE, CARBON TETRACHLORIE FLUOROCARBONS; ALL SPENT SOLVENT MIXTURES CONTAINING, BEFORE USE, A TOTAL OF TEN PERC ONE OR MORE OF THE ABOVE HALOGENATED SOL IN F002, F004, AND F005; AND STILL BOTTOMS FROI SPENT SOLVENTS AND SPENT SOLVENT MIXTURES	IETHYLENE CHLORIDE, DE AND CHLORINATED S/BLENDS USED IN DEGREASING ENT OR MORE (BY VOLUME) OF VENTS OR THOSE SOLVENTS LISTED M THE RECOVERY OF THESE
. Waste code:	F002	
. Waste name:	THE FOLLOWING SPENT HALOGENATED SOLVENTS METHYLENE CHLORIDE, TRICHLOROETHYLENE, 1,1 CHLOROBENZENE, 1,1,2-TRICHLORO-1,2,2-TRIFLUC ORTHO-DICHLOROBENZENE, TRICHLOROFLUOROM TRICHLOROETHANE; ALL SPENT SOLVENT MIXTUR USE, A TOTAL OF TEN PERCENT OR MORE (BY VOL ABOVE HALOGENATED SOLVENTS OR THOSE SOLV F005; AND STILL BOTTOMS FROM THE RECOVERY ( SPENT SOLVENT MIXTURES.	1,1-TRICHLOROETHANE, DROETHANE, METHANE, AND 1,1,2, ES/BLENDS CONTAINING, BEFORE LUME) OF ONE OR MORE OF THE VENTS LISTED IN F001, F004, AND
. Waste code:	F003	
. Waste name:	THE FOLLOWING SPENT NONHALOGENATED SOLVI ACETATE, ETHYL BENZENE, ETHYL ETHER, METHYI ALCOHOL, CYCLOHEXANONE, AND METHANOL; ALL MIXTURES/BLENDS CONTAINING, BEFORE USE, ON NONHALOGENATED SOLVENTS; AND ALL SPENT SO CONTAINING, BEFORE USE, ONE OR MORE OF THE SOLVENTS, AND A TOTAL OF TEN PERCENT OR MO MORE OF THOSE SOLVENTS LISTED IN F001, F002, BOTTOMS FROM THE RECOVERY OF THESE SPENT MIXTURES.	L ISOBUTYL KETONE, N-BUTYL SPENT SOLVENT ILY THE ABOVE SPENT OLVENT MIXTURES/BLENDS ABOVE NONHALOGENATED ORE (BY VOLUME) OF ONE OR F004, AND F005; AND STILL
. Waste code: . Waste name:	F005	
. WASIE HAITE.	THE FOLLOWING SPENT NONHALOGENATED SOLV KETONE, CARBON DISULFIDE, ISOBUTANOL, PYRID 2-ETHOXYETHANOL, AND 2-NITROPROPANE; ALL SI CONTAINING, BEFORE USE, A TOTAL OF TEN PERC ONE OR MORE OF THE ABOVE NONHALOGENATED LISTED IN F001, F002, OR F004; AND STILL BOTTOM THESE SPENT SOLVENTS AND SPENT SOLVENT MI	PINE, BENZENE, PENT SOLVENT MIXTURES/BLENDS ENT OR MORE(BY VOLUME) OF SOLVENTS OR THOSE SOLVENTS S FROM THE RECOVERY OF

Database(s)

EDR ID Number EPA ID Number

FMC CORP - HYDROGEN PERO	(IDE DIVISION (Continued)	1000108868
. Waste code: . Waste name:	F017 Not Defined	
. Waste code: . Waste name:	P022 CARBON DISULFIDE	
. Waste code: . Waste name:	U013 Not Defined	
. Waste code: . Waste name:	U019 BENZENE (I,T)	
. Waste code: . Waste name:	U044 CHLOROFORM (OR) METHANE, TRICHLORO-	
. Waste code: . Waste name:	U135 HYDROGEN SULFIDE (OR) HYDROGEN SULFIDE H2S	
. Waste code: . Waste name:	U144 ACETIC ACID, LEAD(2+) SALT (OR) LEAD ACETATE	
. Waste code: . Waste name:	U154 METHANOL (I) (OR) METHYL ALCOHOL (I)	
. Waste code: . Waste name:	U165 NAPHTHALENE	
. Waste code: . Waste name:	U197 2,5-CYCLOHEXADIENE-1,4-DIONE (OR) P-BENZOQUINONE	
. Waste code: . Waste name:	U210 ETHENE, TETRACHLORO- (OR) TETRACHLOROETHYLENE	
. Waste code: . Waste name:	U211 CARBON TETRACHLORIDE (OR) METHANE, TETRACHLORO-	
. Waste code: . Waste name:	U220 BENZENE, METHYL- (OR) TOLUENE	
. Waste code: . Waste name:	U239 BENZENE, DIMETHYL- (I,T) (OR) XYLENE (I)	
Date form received by agency Site name: Classification:	y:01/01/1979 F M C CORP - SPECIALTY CHEM DIV Large Quantity Generator	
Corrective Action Summary: Event date: Event:	01/07/1987 RFI Imposition	
Event date: Event:	05/30/1988 RFA Determination Of Need For An RFI, RFI is Necessary;	
Event date: Event:	06/28/1989 RFA Completed, Assessment was an RFA.	
Event date:	12/01/1991	

**EPA ID Number** Database(s) FMC CORP - HYDROGEN PEROXIDE DIVISION (Continued) 1000108868 Event: CA Prioritization, Facility or area was assigned a high corrective action priority. Event date: 07/28/1994 Event: Stabilization Measures Evaluation, This facility is not amenable to stabilization activity at the present time for reasons other than 1it appears to be technically infeasible or inappropriate (NF) or 2there is a lack of technical information (IN). Reasons for this conclusion may be the status of closure at the facility, the degree of risk, timing considerations, the status of corrective action work at the facility, or other administrative considerations. Event date: 02/24/1997 RFI Supplemental Information Requested By Agency Event: Event date: 10/31/1997 Event: **RFI Workplan Approved** Event date: 04/15/1999 Event: **RFI** Approved Event date: 06/07/1999 Event: Igration of Contaminated Groundwater under Control. Yes. Migration of Contaminated Groundwater Under Control has been verified. Based on a review of information contained in the EI determination, it has been determined that migration of contaminated groundwater is under control at the facility. Specifically, this determination indicates that the migration of contaminated groundwater is under control, and that monitoring will be conducted to confirm that contaminated groundwater remains within the existing area of contaminated groundwater. This determination will be re-evaluated when the Agency becomes aware of significant changes at the facility. Event date: 06/07/1999 Current Human Exposures under Control, Yes, Current Human Exposures Event: Under Control has been verified. Based on a review of information contained in the EI determination, current human exposures are expected to be under control at the facility under current and reasonably expected conditions. This determination will be re-evaluated when the Agency/State becomes aware of significant changes at the facility. Event date: 08/30/2000 CA900NC Event: Event date: 08/30/2000 Event: CA800YE Event date: 08/30/2000 Event: Date For Remedy Selection (CM Imposed) Event date: 08/30/2000 Event: Corrective Action Process Terminated, No Further Action Event date: 08/30/2000 CA550NR Event:

EDR ID Number

Database(s)

EDR ID Number EPA ID Number

# FMC CORP - HYDROGEN PEROXIDE DIVISION (Continued)

Facility Has Received Notices of Violations: Regulation violated: Not reported Area of violation: LDR - General Date violation determined: 05/24/1990 Date achieved compliance: 11/19/1991 EPA Violation lead agency: Enforcement action: Not reported Enforcement action date: Not reported Enf. disposition status: Not reported Enf. disp. status date: Not reported Enforcement lead agency: Not reported Proposed penalty amount: Not reported Final penalty amount: Not reported Paid penalty amount: Not reported Regulation violated: Not reported Area of violation: TSD - General 01/08/1987 Date violation determined: Date achieved compliance: 01/15/1987 Violation lead agency: State VERBAL INFORMAL Enforcement action: Enforcement action date: 01/08/1987 Enf. disposition status: Not reported Enf. disp. status date: Not reported Enforcement lead agency: State Proposed penalty amount: Not reported Final penalty amount: Not reported Paid penalty amount: Not reported Regulation violated: Not reported TSD IS-Ground-Water Monitoring Area of violation: Date violation determined: 06/23/1986 Date achieved compliance: 01/01/2000 Violation lead agency: EPA FINAL MONITORING, ANALYSIS, TEST ORDER Enforcement action: Enforcement action date: 12/29/1986 Not reported Enf. disposition status: Enf. disp. status date: Not reported EPA Enforcement lead agency: Proposed penalty amount: Not reported Final penalty amount: Not reported Paid penalty amount: Not reported Regulation violated: Not reported TSD - General Area of violation: 10/25/1985 Date violation determined: Date achieved compliance: 01/15/1986 Violation lead agency: State FINAL 3008(A) COMPLIANCE ORDER Enforcement action: Enforcement action date: 12/15/1985 Enf. disposition status: Not reported Enf. disp. status date: Not reported Enforcement lead agency: State Proposed penalty amount: Not reported Final penalty amount: Not reported Paid penalty amount: Not reported

Database(s)

EDR ID Number EPA ID Number

# FMC CORP - HYDROGEN PEROXIDE DIVISION (Continued)

	ι, γ
Evaluation Action Summary: Evaluation date: Evaluation: Area of violation: Date achieved compliance: Evaluation lead agency:	09/27/2000 COMPLIANCE EVALUATION INSPECTION ON-SITE Not reported Not reported State
Evaluation date:	02/25/1998
Evaluation:	GROUNDWATER MONITORING EVALUATION
Area of violation:	Not reported
Date achieved compliance:	Not reported
Evaluation lead agency:	State
Evaluation date:	02/18/1998
Evaluation:	COMPLIANCE EVALUATION INSPECTION ON-SITE
Area of violation:	Not reported
Date achieved compliance:	Not reported
Evaluation lead agency:	EPA
Evaluation date:	04/22/1997
Evaluation:	COMPLIANCE EVALUATION INSPECTION ON-SITE
Area of violation:	Not reported
Date achieved compliance:	Not reported
Evaluation lead agency:	State
Evaluation date:	04/10/1997
Evaluation:	CORRECTIVE ACTION COMPLIANCE EVALUATION
Area of violation:	Not reported
Date achieved compliance:	Not reported
Evaluation lead agency:	State
Evaluation date:	08/28/1996
Evaluation:	CORRECTIVE ACTION COMPLIANCE EVALUATION
Area of violation:	Not reported
Date achieved compliance:	Not reported
Evaluation lead agency:	State
Evaluation date:	09/14/1994
Evaluation:	COMPLIANCE EVALUATION INSPECTION ON-SITE
Area of violation:	Not reported
Date achieved compliance:	Not reported
Evaluation lead agency:	State
Evaluation date:	11/19/1991
Evaluation:	COMPLIANCE EVALUATION INSPECTION ON-SITE
Area of violation:	Not reported
Date achieved compliance:	Not reported
Evaluation lead agency:	State
Evaluation date:	08/21/1991
Evaluation:	COMPLIANCE EVALUATION INSPECTION ON-SITE
Area of violation:	Not reported
Date achieved compliance:	Not reported
Evaluation lead agency:	State
Evaluation date:	09/10/1990
Evaluation:	COMPLIANCE EVALUATION INSPECTION ON-SITE

Database(s)

EDR ID Number EPA ID Number

# FMC CORP - HYDROGEN PEROXIDE DIVISION (Continued)

Area of violation:	Not reported
Date achieved compliance:	Not reported
Evaluation lead agency:	State
Evaluation date:	05/24/1990
Evaluation:	COMPLIANCE EVALUATION INSPECTION ON-SITE
Area of violation:	LDR - General
Date achieved compliance:	11/19/1991
Evaluation lead agency:	EPA
Evaluation date:	09/22/1989
Evaluation:	COMPLIANCE EVALUATION INSPECTION ON-SITE
Area of violation:	Not reported
Date achieved compliance:	Not reported
Evaluation lead agency:	State
Evaluation date:	07/12/1988
Evaluation:	COMPLIANCE EVALUATION INSPECTION ON-SITE
Area of violation:	Not reported
Date achieved compliance:	Not reported
Evaluation lead agency:	State
Evaluation date:	08/13/1987
Evaluation:	COMPLIANCE EVALUATION INSPECTION ON-SITE
Area of violation:	Not reported
Date achieved compliance:	Not reported
Evaluation lead agency:	EPA-Initiated Oversight/Observation/Training Actions
Evaluation date:	06/04/1987
Evaluation:	COMPLIANCE EVALUATION INSPECTION ON-SITE
Area of violation:	Not reported
Date achieved compliance:	Not reported
Evaluation lead agency:	State
Evaluation date:	01/08/1987
Evaluation:	COMPLIANCE EVALUATION INSPECTION ON-SITE
Area of violation:	TSD - General
Date achieved compliance:	01/15/1987
Evaluation lead agency:	State
Evaluation date:	08/05/1986
Evaluation:	COMPLIANCE EVALUATION INSPECTION ON-SITE
Area of violation:	Not reported
Date achieved compliance:	Not reported
Evaluation lead agency:	EPA-Initiated Oversight/Observation/Training Actions
Evaluation date:	06/23/1986
Evaluation:	NON-FINANCIAL RECORD REVIEW
Area of violation:	TSD IS-Ground-Water Monitoring
Date achieved compliance:	01/01/2000
Evaluation lead agency:	EPA
Evaluation date:	06/11/1986
Evaluation:	COMPLIANCE EVALUATION INSPECTION ON-SITE
Area of violation:	Not reported
Date achieved compliance:	Not reported
Evaluation lead agency:	EPA

Database(s)

EDR ID Number EPA ID Number

#### FMC CORP - HYDROGEN PEROXIDE DIVISION (Continued) Evaluation date: 06/11/1986 COMPLIANCE EVALUATION INSPECTION ON-SITE Evaluation: Area of violation: Not reported Date achieved compliance: Not reported Evaluation lead agency: State Evaluation date: 02/27/1986 COMPLIANCE EVALUATION INSPECTION ON-SITE Evaluation: Area of violation: Not reported Date achieved compliance: Not reported Evaluation lead agency: State Evaluation date: 10/25/1985 Evaluation: COMPLIANCE EVALUATION INSPECTION ON-SITE TSD - General Area of violation: 01/15/1986 Date achieved compliance: Evaluation lead agency: State CERC-NFRAP: Site ID: 0302906 Federal Facility: Not a Federal Facility NPL Status: Not on the NPL Non NPL Status: Deferred to RCRA CERCLIS-NFRAP Site Alias Name(s): Alias Name: FMC CORP - SPECIALTY CHEM DIV Alias Address: Not reported WV Program Priority: Description: RCRA Deferral - Lead Confirmed CERCLIS-NFRAP Assessment History: DISCOVERY Action: Date Started: 11 Date Completed: 11/01/79 Priority Level: Not reported PRELIMINARY ASSESSMENT Action: Date Started: 11 Date Completed: 09/01/81 Priority Level: Low priority for further assessment SITE INSPECTION Action: Date Started: 09/01/84 Date Completed: 09/01/84 Priority Level: Deferred to RCRA (Subtitle C) ARCHIVE SITE Action: Date Started: 11 Date Completed: 01/23/96 Not reported Priority Level:

CORRACTS:

Database(s)

EDR ID Number EPA ID Number

1000108868

C CORP - HYDROGEN P	EROXIDE DIVISION (Continued)
EPA ID:	WVD005005079
EPA Region:	03
Area Name:	ENTIRE FACILITY
Actual Date:	19911201
Action:	CA075HI - CA Prioritization, Facility or area was assigned a high
	corrective action priority
NAICS Code(s):	325180
Original schedule date: Schedule end date:	
Schedule end date.	Not reported
EPA ID:	WVD005005079
EPA Region:	03
Area Name:	ENTIRE FACILITY
Actual Date:	19870107
Action:	CA100 - RFI Imposition
NAICS Code(s):	325180
Original schedule date:	•
Schedule end date:	Not reported
EPA ID:	WVD005005079
EPA Region:	03
Area Name:	ENTIRE FACILITY
Actual Date:	19990607
Action:	CA750YE - Migration of Contaminated Groundwater under Control, Yes,
	Migration of Contaminated Groundwater Under Control has been verified
NAICS Code(s):	325180
Original schedule date:	
Schedule end date:	Not reported
EPA ID:	WVD005005079
EPA Region:	03
Area Name:	ENTIRE FACILITY
Actual Date:	19990607
Action:	CA725YE - Current Human Exposures Under Control, Yes, Current Human
	Exposures Under Control has been verified
NAICS Code(s):	325180
Original schedule date:	
Schedule end date:	Not reported
EPA ID:	WVD005005079
EPA Region:	03
Area Name:	ENTIRE FACILITY
Actual Date:	19990415
Action:	CA200 - RFI Approved
NAICS Code(s):	325180
Original schedule date:	
Schedule end date:	Not reported
EPA ID:	WVD005005079
EPA Region:	03
Area Name:	ENTIRE FACILITY
Actual Date:	19970224
Action:	CA155 - RFI Supplemental Information Requested By Agency
NAICS Code(s):	325180
Original schedule date:	•
Schedule end date:	Not reported

# FMC

Database(s)

EDR ID Number EPA ID Number

FMC C	ORP - HYDROGEN P	EROXIDE DIVISION (Continued)
F	PA ID:	WVD005005079
	PA Region:	03
	rea Name:	ENTIRE FACILITY
A	ctual Date:	19940728
A	ction:	CA225NR - Stabilization Measures Evaluation, This facility is, not
		amenable to stabilization activity at the, present time for reasons
		other than (1) it appears to be technically, infeasible or
		inappropriate (NF) or (2) there is a lack of technical, information
		(IN). Reasons for this conclusion may be the status of, closure at the facility, the degree of risk, timing considerations, the status of
		corrective action work at the facility, or other, administrative
		considerations
N	AICS Code(s):	325180
0	riginal schedule date:	Not reported
S	chedule end date:	Not reported
	PA ID:	WVD005005079
	PA Region: rea Name:	03 ENTIRE FACILITY
	ctual Date:	19890628
	ction:	CA050RF - RFA Completed, Assessment was an RFA
N	AICS Code(s):	325180
	riginal schedule date:	
S	chedule end date:	Not reported
E	PA ID:	WVD005005079
	PA Region:	03
	rea Name:	ENTIRE FACILITY
	ctual Date:	20000830 CA550ND
	ction: AICS Code(s):	CA550NR 325180
	riginal schedule date:	
	chedule end date:	Not reported
E	PA ID:	WVD005005079
	PA Region:	03
	rea Name:	ENTIRE FACILITY
	ctual Date: ction:	20000830 CA400 - Date For Remedy Selection (CM Imposed)
	AICS Code(s):	325180
	riginal schedule date:	
	chedule end date:	Not reported
	PA ID:	WVD005005079
	PA Region:	
	rea Name: ctual Date:	ENTIRE FACILITY
	ction:	20000830 CA900NC
	AICS Code(s):	325180
	riginal schedule date:	Not reported
S	chedule end date:	Not reported
	PA ID:	WVD005005079
	PA Region:	
	rea Name: ctual Date:	ENTIRE FACILITY 20000830
	ction:	CA999NF - Corrective Action Process Terminated, No Further Action

Database(s)

EDR ID Number EPA ID Number

# FMC CORP - HYDROGEN PEROXIDE DIVISION (Continued)

NAICS Code(s):	325180
Original schedule date:	Not reported
Schedule end date:	Not reported
EPA ID:	WVD005005079
EPA Region:	03
Area Name:	ENTIRE FACILITY
Actual Date:	20000830
Action:	CA800YE
NAICS Code(s):	325180
Original schedule date:	Not reported
Schedule end date:	Not reported
EPA ID:	WVD005005079
EPA Region:	03
Area Name:	ENTIRE FACILITY
Actual Date:	19880530
Action:	CA070YE - RFA Determination Of Need For An RFI, RFI is Necessary
NAICS Code(s):	325180
Original schedule date:	19870330
Schedule end date:	Not reported
EPA ID:	WVD005005079
EPA Region:	03
Area Name:	ENTIRE FACILITY
Actual Date:	19971031
Action:	CA150 - RFI Workplan Approved
NAICS Code(s):	325180
Original schedule date:	Not reported
Schedule end date:	Not reported
NY MANIFEST: EPA ID: Country: Location Address 1: Location Address 2: Location City: Location City: Location State: Location Zip Code: Location Zip Code 4:	WVD005005079 USA 3200 MACCORKLE Not reported SOUTH CHARLESTON WV 25303 Not reported
Mailing Info: Name: Contact: Address: City/State/Zip: Country: Phone:	FMC CORPORATION ROBERT G SMERING INDUSTRIAL CHEMICAL CO-BOX CHARLESTON, WV 25303 USA 304-744-1581
Manifest:	
Document ID:	NYA3503665
Manifest Status:	Completed copy
Trans1 State ID:	Not reported
Trans2 State ID:	87961GHNY
Generator Ship Date:	09/18/1986
Trans1 Recv Date:	09/18/1986

# Map ID Direction Distance Elevation Site

# MAP FINDINGS

Database(s)

EDR ID Number EPA ID Number

FMC CORP - HYDROGEN PER	OXIDE DIVISION (Continued)	1000108868
Trans2 Recv Date:	09/22/1986	
TSD Site Recv Date:	09/23/1986	
Part A Recv Date:	09/23/1986	
Part B Recy Date:	09/29/1986	
Generator EPA ID:	WVD005005079	
Trans1 EPA ID:	OHD087433744	
Trans2 EPA ID:	NYD080336241	
TSDF ID:	NYD080336241	
Waste Code:	U223 - TOLUENE DIISOCYANATE	
Quantity:	00010	
Units:	P - Pounds	
Number of Containers:	001	
Container Type:	DM - Metal drums, barrels	
Handling Method:	L Landfill.	
Specific Gravity:	100	
Year:	1986	
Document ID:	NYA5278545	
Manifest Status:	Completed after the designated time period for a TSDF to get	a copy to the DEC
Trans1 State ID:	Not reported	
Trans2 State ID:	Not reported	
Generator Ship Date:	12/28/1987	
Trans1 Recv Date:	12/28/1987	
Trans2 Recv Date:	//	
TSD Site Recv Date:	01/08/1988	
Part A Recv Date:	01/26/1988	
Part B Recv Date:	01/27/1988	
Generator EPA ID:	WVD005005079	
Trans1 EPA ID:	PAD084770023	
Trans2 EPA ID:	Not reported	
TSDF ID:	NYD080336241	
Waste Code:	F003 - UNKNOWN	
Quantity:	02000	
Units:	G - Gallons (liquids only)* (8.3 pounds)	
Number of Containers:	001	
Container Type:	TT - Cargo tank, tank trucks	
Handling Method:	T Chemical, physical, or biological treatment.	
Specific Gravity:	100	
Year:	1987	
Desument ID	NIVA 200 44 00	
Document ID:	NYA3984120	
Manifest Status:	Completed after the designated time period for a TSDF to get a	a copy to the DEC
Trans1 State ID:	Not reported	
Trans2 State ID:	236L13 OH	
Generator Ship Date:	02/24/1986	
Trans1 Recv Date: Trans2 Recv Date:	02/24/1986	
TSD Site Recy Date:	/ / 02/25/1986	
Part A Recv Date:		
Part B Recv Date:	03/31/1986 03/04/1986	
Generator EPA ID:	WVD005005079	
Trans1 EPA ID:		
Trans2 EPA ID:	OHD087433744 Not reported	
TSDF ID:	NYD080336241	
Nosta Cada:		

# D001 - NON-LISTED IGNITABLE WASTES

Waste Code:

TC4252288.1s Page 108

Database(s)

EDR ID Number EPA ID Number

Quantity:	07550
Units:	P - Pounds
Number of Containers:	075
Container Type:	DF - Fiberboard or plastic drums (glass)
Handling Method:	L Landfill.
Specific Gravity:	100
Year:	1986
Document ID:	NYA3503698
Manifest Status:	Completed copy
Trans1 State ID:	Not reported
Trans2 State ID:	87961GHNY
Generator Ship Date:	09/18/1986
Trans1 Recv Date:	09/18/1986
Trans2 Recv Date:	09/22/1986
TSD Site Recv Date:	09/23/1986
Part A Recv Date:	09/23/1986
Part B Recv Date:	09/29/1986
Generator EPA ID:	WVD005005079
Trans1 EPA ID:	OHD087433744
Trans2 EPA ID:	NYD080336241
TSDF ID:	
Waste Code:	D001 - NON-LISTED IGNITABLE WASTES
Quantity: Units:	00010 P - Pounds
Number of Containers:	001
Container Type:	DM - Metal drums, barrels
Handling Method:	L Landfill.
Specific Gravity:	100
Waste Code:	D001 - NON-LISTED IGNITABLE WASTES
Quantity:	01400
Units:	P - Pounds
Number of Containers:	007
Container Type:	DM - Metal drums, barrels
Handling Method:	L Landfill.
Specific Gravity:	100
Waste Code:	D003 - NON-LISTED REACTIVE WASTES
Quantity:	00500
Units:	P - Pounds
Number of Containers:	002
Container Type:	DM - Metal drums, barrels
Handling Method:	L Landfill.
Specific Gravity:	100
Waste Code:	D002 - NON-LISTED CORROSIVE WASTES
Quantity:	00400
Units:	P - Pounds
Number of Containers:	002
Container Type:	DM - Metal drums, barrels
Handling Method:	L Landfill.
Specific Gravity:	100
Year:	1986
020 COR ACTION:	
EPA ID:	WVD005005079
Region:	3
Action:	Remedy Constructed

Remedy Constructed

Action:

# 1000108868

TC4252288.1s Page 109

# MAP FINDINGS

EDR ID Number EPA ID Number

Database(s)

44 ENE	NORTHERN DIKE DAM		WV COAL ASH	S110324553 N/A
1/4-1/2 0.467 mi. 2468 ft.	KANAWHA (County), WV			
Relative:	COAL ASH:			
Higher	ld:	03931		
	Location:	South Charleston		
Actual:	Latitude Deg:	38		
756 ft.	Latitude Min:	21		
	Latitude Sec:	18		
	Longitude Deg:	81		
	Longitude Min:	42		
	Longitude Sec:	2		
	Type/Category:	waste disposal		
	Condition:	satisfactory		
	Latitude:	Not reported		
	Longitude:	Not reported		
	Permit #:	•		
	Status:	Not reported		
		Not reported Not reported		

# Count: 26 records.

#### ORPHAN SUMMARY

City	EDR ID	Site Name	Site Address	Zip	Database(s)
CHARLESTON	1015737416	UNION CARBIDE CORPORATION	35TH STREET AND 3RD AVENUE	25312	RCRA-TSDF, CERC-NFRAP, RCRA-S
	<b>.</b>				NY MANIFEST
CHARLESTON		WVDOH BRIDGE SITE-36TH STREET-KAN.	36TH STREET BRIDGE, KANAWHA CI		WV CDL
CHARLESTON	S109365727		57TH ST. & MACCORKLE AVE.		WV VCP
CHARLESTON		FORMER CHANDLER CAR WASH	CORNER W WASHINGTON & LEE ST		WV LUST, WV UST
CHARLESTON	S117235350				WV CDL
CHARLESTON		MINK SHOALS DRUG LAB DUMP	1 1/2 MINK SHOALS BRANCHE CO.		WV CDL
CHARLESTON	1007445379		MISSION HOLLOW ABNEY PARK		ODI
CHARLESTON	U000680663	REFUSE COLLECTION (LANDFILL)	OFF SOUTH PARK RD		WV LUST, WV UST, WV Financial
					Assurance
CHARLESTON		MARATHON TERMINAL - CHARLESTON	STANDARD AND MACCORKLE AVE.		WV VCP
CHARLESTON		CHARLESTON POLICE DEPARTMENT-DRUG	1599 WASHINGTON & ELIZABETH ST		WV CDL
CHARLESTON	S109613781	MDENT-DRUG BUST	4903 WASHINGTON AVENUE, APT. #		WV CDL
CHARLESTON		KANAWHA COUNTY SHERIFF DEPARTMENT-	4250 WEST WASHINGTON STREET (M		WV CDL
CHARLESTON		NATIONAL LINEN SERVICE	WASHINGTON STREET EAST	25312	WV DRYCLEANERS
CROSS LANES		KANAWHA COUNTY SHERIFF DEPARTMENT-	4792 WEST WASHINGTON ROAD		WV CDL
KANAWHA COUNTY	S113248475	PUMP STATION - WILLOW COURT ON JEF	WILLOW COURT ON JEFFERSON ROAD		WV SPILLS
NEAR SOUTH CHARLEST(	1000335796	UNION CARBIDE CORP HOLZ IMPOUNDMEN	ADJACENT WV STATE RT 214	25303	RCRA-TSDF, CORRACTS, RCRA Nor
					/ NLR, ICIS, FINDS
S CHARLESTON	1003866240	SOUTH CHARLESTON WASTE TRTMT WKS	MACCORKLE AVE SW	25303	CERC-NFRAP
SISSONVILLE	S108937813	KANAWHA COUNTY SHERIFF DEPARTMENT-	LOT #5 PINE VALLEY TRAILER PAR		WV CDL
SOU CHARLESTON	S109944031	MDENT-DRUG BUST	4978 H COLONIAL PARK DRIVE, S.	25303	WV CDL
SOUTH CHARLESTON	S107471225	MDENT	ROUTE 119 NORTH OF DAVIS CREEK		WV CDL
SOUTH CHARLESTON	U004065220	PAINT SHOP	2ND AVE W		WV LUST, WV UST
SOUTH CHARLESTON	U003760948	CHARLESTON WATERPROOFING	RT 8 ON OLD RT 119		WV LUST, WV UST
SOUTH CHARLESTON	S106906429	FMC - SPRING HILL	S. CHARLESTON ORDNANCE CENTER,		WV INST CONTROL, WV VCP
SOUTH CHARLESTON	1014202420	SOUTH CHARLESTON MUN LANDFILL	KANAWHA TURNPIKE ROUTE 7	25303	CERC-NFRAP
SOUTH CHARLESTON	S117235371		KANAWHA TURNPIKE & DENT STREET		WV CDL
SOUTH CHARLESTON	S106906432	UNION CARBIDE - GREENBELT	MACCORKLE AVE.		WV VCP

To maintain currency of the following federal and state databases, EDR contacts the appropriate governmental agency on a monthly or quarterly basis, as required.

**Number of Days to Update:** Provides confirmation that EDR is reporting records that have been updated within 90 days from the date the government agency made the information available to the public.

# STANDARD ENVIRONMENTAL RECORDS

# Federal NPL site list

#### NPL: National Priority List

National Priorities List (Superfund). The NPL is a subset of CERCLIS and identifies over 1,200 sites for priority cleanup under the Superfund Program. NPL sites may encompass relatively large areas. As such, EDR provides polygon coverage for over 1,000 NPL site boundaries produced by EPA's Environmental Photographic Interpretation Center (EPIC) and regional EPA offices.

Date of Government Version: 12/16/2014 Date Data Arrived at EDR: 01/08/2015 Date Made Active in Reports: 02/09/2015 Number of Days to Update: 32 Source: EPA Telephone: N/A Last EDR Contact: 01/08/2015 Next Scheduled EDR Contact: 04/20/2015 Data Release Frequency: Quarterly

NPL Site Boundaries

Sources:

EPA's Environmental Photographic Interpretation Center (EPIC) Telephone: 202-564-7333

EPA Region 1 Telephone 617-918-1143

EPA Region 3 Telephone 215-814-5418

EPA Region 4 Telephone 404-562-8033

EPA Region 5 Telephone 312-886-6686

EPA Region 10 Telephone 206-553-8665

### Proposed NPL: Proposed National Priority List Sites

A site that has been proposed for listing on the National Priorities List through the issuance of a proposed rule in the Federal Register. EPA then accepts public comments on the site, responds to the comments, and places on the NPL those sites that continue to meet the requirements for listing.

EPA Region 6

EPA Region 7

EPA Region 8

**EPA Region 9** 

Telephone: 214-655-6659

Telephone: 913-551-7247

Telephone: 303-312-6774

Telephone: 415-947-4246

Date of Government Version: 12/16/2014 Date Data Arrived at EDR: 01/08/2015 Date Made Active in Reports: 02/09/2015 Number of Days to Update: 32

Source: EPA Telephone: N/A Last EDR Contact: 01/08/2015 Next Scheduled EDR Contact: 04/20/2015 Data Release Frequency: Quarterly

# NPL LIENS: Federal Superfund Liens

Federal Superfund Liens. Under the authority granted the USEPA by CERCLA of 1980, the USEPA has the authority to file liens against real property in order to recover remedial action expenditures or when the property owner received notification of potential liability. USEPA compiles a listing of filed notices of Superfund Liens.

Date of Government Version: 10/15/1991 Date Data Arrived at EDR: 02/02/1994 Date Made Active in Reports: 03/30/1994 Number of Days to Update: 56 Source: EPA Telephone: 202-564-4267 Last EDR Contact: 08/15/2011 Next Scheduled EDR Contact: 11/28/2011 Data Release Frequency: No Update Planned

# Federal Delisted NPL site list

DELISTED NPL: National Priority List Deletions

The National Oil and Hazardous Substances Pollution Contingency Plan (NCP) establishes the criteria that the EPA uses to delete sites from the NPL. In accordance with 40 CFR 300.425.(e), sites may be deleted from the NPL where no further response is appropriate.

Date of Government Version: 12/16/2014 Date Data Arrived at EDR: 01/08/2015 Date Made Active in Reports: 02/09/2015 Number of Days to Update: 32 Source: EPA Telephone: N/A Last EDR Contact: 01/08/2015 Next Scheduled EDR Contact: 04/20/2015 Data Release Frequency: Quarterly

# Federal CERCLIS list

CERCLIS: Comprehensive Environmental Response, Compensation, and Liability Information System CERCLIS contains data on potentially hazardous waste sites that have been reported to the USEPA by states, municipalities, private companies and private persons, pursuant to Section 103 of the Comprehensive Environmental Response, Compensation, and Liability Act (CERCLA). CERCLIS contains sites which are either proposed to or on the National Priorities List (NPL) and sites which are in the screening and assessment phase for possible inclusion on the NPL.

Date of Government Version: 10/25/2013 Date Data Arrived at EDR: 11/11/2013 Date Made Active in Reports: 02/13/2014 Number of Days to Update: 94 Source: EPA Telephone: 703-412-9810 Last EDR Contact: 02/27/2015 Next Scheduled EDR Contact: 06/08/2015 Data Release Frequency: Quarterly

# FEDERAL FACILITY: Federal Facility Site Information listing

A listing of National Priority List (NPL) and Base Realignment and Closure (BRAC) sites found in the Comprehensive Environmental Response, Compensation and Liability Information System (CERCLIS) Database where EPA Federal Facilities Restoration and Reuse Office is involved in cleanup activities.

Date of Government Version: 07/21/2014 Date Data Arrived at EDR: 10/07/2014 Date Made Active in Reports: 10/20/2014 Number of Days to Update: 13 Source: Environmental Protection Agency Telephone: 703-603-8704 Last EDR Contact: 01/09/2015 Next Scheduled EDR Contact: 04/20/2015 Data Release Frequency: Varies

# Federal CERCLIS NFRAP site List

# CERCLIS-NFRAP: CERCLIS No Further Remedial Action Planned

Archived sites are sites that have been removed and archived from the inventory of CERCLIS sites. Archived status indicates that, to the best of EPA's knowledge, assessment at a site has been completed and that EPA has determined no further steps will be taken to list this site on the National Priorities List (NPL), unless information indicates this decision was not appropriate or other considerations require a recommendation for listing at a later time. This decision does not necessarily mean that there is no hazard associated with a given site; it only means that, based upon available information, the location is not judged to be a potential NPL site.

Date of Government Version: 10/25/2013 Date Data Arrived at EDR: 11/11/2013 Date Made Active in Reports: 02/13/2014 Number of Days to Update: 94 Source: EPA Telephone: 703-412-9810 Last EDR Contact: 02/27/2015 Next Scheduled EDR Contact: 06/08/2015 Data Release Frequency: Quarterly

# Federal RCRA CORRACTS facilities list

CORRACTS: Corrective Action Report

CORRACTS identifies hazardous waste handlers with RCRA corrective action activity.

Date of Government Version: 12/09/2014 Date Data Arrived at EDR: 12/29/2014 Date Made Active in Reports: 01/29/2015 Number of Days to Update: 31 Source: EPA Telephone: 800-424-9346 Last EDR Contact: 03/31/2015 Next Scheduled EDR Contact: 07/13/2015 Data Release Frequency: Quarterly

# Federal RCRA non-CORRACTS TSD facilities list

RCRA-TSDF: RCRA - Treatment, Storage and Disposal

RCRAInfo is EPA's comprehensive information system, providing access to data supporting the Resource Conservation and Recovery Act (RCRA) of 1976 and the Hazardous and Solid Waste Amendments (HSWA) of 1984. The database includes selective information on sites which generate, transport, store, treat and/or dispose of hazardous waste as defined by the Resource Conservation and Recovery Act (RCRA). Transporters are individuals or entities that move hazardous waste from the generator offsite to a facility that can recycle, treat, store, or dispose of the waste. TSDFs treat, store, or dispose of the waste.

Date of Government Version: 12/09/2014 Date Data Arrived at EDR: 12/29/2014 Date Made Active in Reports: 01/29/2015 Number of Days to Update: 31 Source: Environmental Protection Agency Telephone: 800-438-2474 Last EDR Contact: 03/31/2015 Next Scheduled EDR Contact: 07/13/2015 Data Release Frequency: Quarterly

# Federal RCRA generators list

# RCRA-LQG: RCRA - Large Quantity Generators

RCRAInfo is EPA's comprehensive information system, providing access to data supporting the Resource Conservation and Recovery Act (RCRA) of 1976 and the Hazardous and Solid Waste Amendments (HSWA) of 1984. The database includes selective information on sites which generate, transport, store, treat and/or dispose of hazardous waste as defined by the Resource Conservation and Recovery Act (RCRA). Large quantity generators (LQGs) generate over 1,000 kilograms (kg) of hazardous waste, or over 1 kg of acutely hazardous waste per month.

Date of Government Version: 12/09/2014 Date Data Arrived at EDR: 12/29/2014 Date Made Active in Reports: 01/29/2015 Number of Days to Update: 31 Source: Environmental Protection Agency Telephone: 800-438-2474 Last EDR Contact: 03/31/2015 Next Scheduled EDR Contact: 07/13/2015 Data Release Frequency: Quarterly

# RCRA-SQG: RCRA - Small Quantity Generators

RCRAInfo is EPA's comprehensive information system, providing access to data supporting the Resource Conservation and Recovery Act (RCRA) of 1976 and the Hazardous and Solid Waste Amendments (HSWA) of 1984. The database includes selective information on sites which generate, transport, store, treat and/or dispose of hazardous waste as defined by the Resource Conservation and Recovery Act (RCRA). Small quantity generators (SQGs) generate between 100 kg and 1,000 kg of hazardous waste per month.

Date of Government Version: 12/09/2014 Date Data Arrived at EDR: 12/29/2014 Date Made Active in Reports: 01/29/2015 Number of Days to Update: 31 Source: Environmental Protection Agency Telephone: 800-438-2474 Last EDR Contact: 03/31/2015 Next Scheduled EDR Contact: 07/13/2015 Data Release Frequency: Quarterly

# RCRA-CESQG: RCRA - Conditionally Exempt Small Quantity Generators

RCRAInfo is EPA's comprehensive information system, providing access to data supporting the Resource Conservation and Recovery Act (RCRA) of 1976 and the Hazardous and Solid Waste Amendments (HSWA) of 1984. The database includes selective information on sites which generate, transport, store, treat and/or dispose of hazardous waste as defined by the Resource Conservation and Recovery Act (RCRA). Conditionally exempt small quantity generators (CESQGs) generate less than 100 kg of hazardous waste, or less than 1 kg of acutely hazardous waste per month.

Date of Government Version: 12/09/2014 Date Data Arrived at EDR: 12/29/2014 Date Made Active in Reports: 01/29/2015 Number of Days to Update: 31 Source: Environmental Protection Agency Telephone: 800-438-2474 Last EDR Contact: 03/31/2015 Next Scheduled EDR Contact: 07/13/2015 Data Release Frequency: Varies

### Federal institutional controls / engineering controls registries

# US ENG CONTROLS: Engineering Controls Sites List

A listing of sites with engineering controls in place. Engineering controls include various forms of caps, building foundations, liners, and treatment methods to create pathway elimination for regulated substances to enter environmental media or effect human health.

Date of Government Version: 09/18/2014	Source: Environmental Protection Agency
Date Data Arrived at EDR: 09/19/2014	Telephone: 703-603-0695
Date Made Active in Reports: 10/20/2014	Last EDR Contact: 02/26/2015
Number of Days to Update: 31	Next Scheduled EDR Contact: 06/15/2015
	Data Release Frequency: Varies

# US INST CONTROL: Sites with Institutional Controls

A listing of sites with institutional controls in place. Institutional controls include administrative measures, such as groundwater use restrictions, construction restrictions, property use restrictions, and post remediation care requirements intended to prevent exposure to contaminants remaining on site. Deed restrictions are generally required as part of the institutional controls.

Date of Government Version: 09/18/2014 Date Data Arrived at EDR: 09/19/2014 Date Made Active in Reports: 10/20/2014 Number of Days to Update: 31 Source: Environmental Protection Agency Telephone: 703-603-0695 Last EDR Contact: 02/26/2015 Next Scheduled EDR Contact: 06/15/2015 Data Release Frequency: Varies

# LUCIS: Land Use Control Information System

LUCIS contains records of land use control information pertaining to the former Navy Base Realignment and Closure properties.

Date of Government Version: 12/03/2014 Date Data Arrived at EDR: 12/12/2014 Date Made Active in Reports: 01/29/2015 Number of Days to Update: 48 Source: Department of the Navy Telephone: 843-820-7326 Last EDR Contact: 02/16/2015 Next Scheduled EDR Contact: 06/01/2015 Data Release Frequency: Varies

# Federal ERNS list

ERNS: Emergency Response Notification System

Emergency Response Notification System. ERNS records and stores information on reported releases of oil and hazardous substances.

Source: National Response Center, United States Coast Guard
Telephone: 202-267-2180
Last EDR Contact: 03/31/2015
Next Scheduled EDR Contact: 07/13/2015
Data Release Frequency: Annually

# State- and tribal - equivalent CERCLIS

SHWS: This state does not maintain a SHWS list. See the Federal CERCLIS list and Federal NPL list.

State Hazardous Waste Sites. State hazardous waste site records are the states' equivalent to CERCLIS. These sites may or may not already be listed on the federal CERCLIS list. Priority sites planned for cleanup using state funds (state equivalent of Superfund) are identified along with sites where cleanup will be paid for by potentially responsible parties. Available information varies by state.

Date of Government Version: N/A	Source: Department of Environmental Protection
Date Data Arrived at EDR: N/A	Telephone: 304-926-0455
Date Made Active in Reports: N/A	Last EDR Contact: 02/23/2015
Number of Days to Update: N/A	Next Scheduled EDR Contact: 06/08/2015
	Data Release Frequency: N/A

#### State and tribal landfill and/or solid waste disposal site lists

# SWF/LF: List of M.S.W. Landfills/Transfer Station Listing

Solid Waste Facilities/Landfill Sites. SWF/LF type records typically contain an inventory of solid waste disposal facilities or landfills in a particular state. Depending on the state, these may be active or inactive facilities or open dumps that failed to meet RCRA Subtitle D Section 4004 criteria for solid waste landfills or disposal sites.

Date of Government Version: 01/16/2014	Source: Division of Environmental Protection
Date Data Arrived at EDR: 07/10/2014	Telephone: 304-926-0499
Date Made Active in Reports: 09/08/2014	Last EDR Contact: 03/30/2015
Number of Days to Update: 60	Next Scheduled EDR Contact: 07/13/2015
	Data Release Frequency: Varies

### LCP: Landfill Closure Program

The WV DEP's LCAP aids the owners/permittees of landfills that were required to cease operations because of certain statutory closure deadlines for non-composite lined facilities

Date of Government Version: 12/31/2013	Source: Department of Environmental Protection
Date Data Arrived at EDR: 03/21/2014	Telephone: 304-926-0499
Date Made Active in Reports: 04/08/2014	Last EDR Contact: 03/10/2015
Number of Days to Update: 18	Next Scheduled EDR Contact: 06/22/2015
	Data Release Frequency: Annually

# State and tribal leaking storage tank lists

#### LUST: Leaking Underground Storage Tanks

Leaking Underground Storage Tank Incident Reports. LUST records contain an inventory of reported leaking underground storage tank incidents. Not all states maintain these records, and the information stored varies by state.

Date of Government Version: 02/24/2015 Date Data Arrived at EDR: 03/05/2015 Date Made Active in Reports: 03/17/2015 Number of Days to Update: 12 Source: Division of Environmental Protection Telephone: 304-926-0455 Last EDR Contact: 03/05/2015 Next Scheduled EDR Contact: 06/15/2015 Data Release Frequency: Semi-Annually

INDIAN LUST R1: Leaking Underground Storage Tanks on Indian Land A listing of leaking underground storage tank locations on Indian Land.

Source: EPA Region 1 Telephone: 617-918-1313 Last EDR Contact: 01/30/2015 Next Scheduled EDR Contact: 05/11/2015
Data Release Frequency: Varies

INDIAN LUST R5: Leaking Underground Storage Tanks on Indian Land

Leaking underground storage tanks located on Indian Land in Michigan, Minnesota and Wisconsin.

Date of Government Version: 01/30/2015	Source: EPA, Region 5
Date Data Arrived at EDR: 02/05/2015	Telephone: 312-886-7439
Date Made Active in Reports: 03/09/2015	Last EDR Contact: 01/26/2015
Number of Days to Update: 32	Next Scheduled EDR Contact: 05/11/2015
	Data Release Frequency: Varies

INDIAN LUST R10: Leaking Underground Storage Tanks on Indian Land LUSTs on Indian land in Alaska, Idaho, Oregon and Washington.

Date of Government Version: 02/03/2015	Source: EPA Region 10
Date Data Arrived at EDR: 02/12/2015	Telephone: 206-553-2857
Date Made Active in Reports: 03/13/2015	Last EDR Contact: 01/26/2015
Number of Days to Update: 29	Next Scheduled EDR Contact: 05/11/2015
	Data Release Frequency: Quarterly

	INDIAN LUST R9: Leaking Underground Storage Tanks on Indian Land LUSTs on Indian land in Arizona, California, New Mexico and Nevada		
	Date of Government Version: 01/08/2015 Date Data Arrived at EDR: 01/08/2015 Date Made Active in Reports: 02/09/2015 Number of Days to Update: 32	Source: Environmental Protection Agency Telephone: 415-972-3372 Last EDR Contact: 01/08/2015 Next Scheduled EDR Contact: 05/11/2015 Data Release Frequency: Quarterly	
	INDIAN LUST R8: Leaking Underground Storage Tanks on Indian Land LUSTs on Indian land in Colorado, Montana, North Dakota, South Dakota, Utah and Wyoming.		
	Date of Government Version: 01/28/2015 Date Data Arrived at EDR: 01/30/2015 Date Made Active in Reports: 03/13/2015 Number of Days to Update: 42	Source: EPA Region 8 Telephone: 303-312-6271 Last EDR Contact: 01/26/2015 Next Scheduled EDR Contact: 05/11/2015 Data Release Frequency: Quarterly	
	INDIAN LUST R7: Leaking Underground Storage Tanks on Indian Land LUSTs on Indian land in Iowa, Kansas, and Nebraska		
	Date of Government Version: 09/23/2014 Date Data Arrived at EDR: 11/25/2014 Date Made Active in Reports: 01/29/2015 Number of Days to Update: 65	Source: EPA Region 7 Telephone: 913-551-7003 Last EDR Contact: 01/26/2015 Next Scheduled EDR Contact: 05/11/2015 Data Release Frequency: Varies	
	INDIAN LUST R6: Leaking Underground Storage Tanks on Indian Land LUSTs on Indian land in New Mexico and Oklahoma.		
	Date of Government Version: 01/23/2015 Date Data Arrived at EDR: 02/10/2015 Date Made Active in Reports: 03/13/2015 Number of Days to Update: 31	Source: EPA Region 6 Telephone: 214-665-6597 Last EDR Contact: 01/26/2015 Next Scheduled EDR Contact: 05/11/2015 Data Release Frequency: Varies	
	INDIAN LUST R4: Leaking Underground Storage Tanks on Indian Land LUSTs on Indian land in Florida, Mississippi and North Carolina.		
	Date of Government Version: 09/30/2014 Date Data Arrived at EDR: 03/03/2015 Date Made Active in Reports: 03/13/2015 Number of Days to Update: 10	Source: EPA Region 4 Telephone: 404-562-8677 Last EDR Contact: 01/26/2015 Next Scheduled EDR Contact: 05/11/2015 Data Release Frequency: Semi-Annually	
State and tribal registered storage tank lists			
	5 S S	's are regulated under Subtitle I of the Resource Conservation and Recovery tate department responsible for administering the UST program. Available	

Date of Government Version: 02/12/2015		
Date Data Arrived at EDR: 02/13/2015		
Date Made Active in Reports: 02/18/2015		
Number of Days to Update: 5		

Source: Division of Environmental Protection Telephone: 304-926-0495 Last EDR Contact: 02/13/2015 Next Scheduled EDR Contact: 06/15/2015 Data Release Frequency: Annually

INDIAN UST R9: Underground Storage Tanks on Indian Land

The Indian Underground Storage Tank (UST) database provides information about underground storage tanks on Indian land in EPA Region 9 (Arizona, California, Hawaii, Nevada, the Pacific Islands, and Tribal Nations).

Date of Government Version: 12/14/2014	
Date Data Arrived at EDR: 02/13/2015	
Date Made Active in Reports: 03/13/2015	
Number of Days to Update: 28	

Source: EPA Region 9 Telephone: 415-972-3368 Last EDR Contact: 01/26/2015 Next Scheduled EDR Contact: 05/11/2015 Data Release Frequency: Quarterly

INDIAN UST R1: Underground Storage Tanks on Indian Land

The Indian Underground Storage Tank (UST) database provides information about underground storage tanks on Indian land in EPA Region 1 (Connecticut, Maine, Massachusetts, New Hampshire, Rhode Island, Vermont and ten Tribal Nations).

Date of Government Version: 02/01/2013 Date Data Arrived at EDR: 05/01/2013 Date Made Active in Reports: 01/27/2014 Number of Days to Update: 271 Source: EPA, Region 1 Telephone: 617-918-1313 Last EDR Contact: 01/30/2015 Next Scheduled EDR Contact: 05/11/2015 Data Release Frequency: Varies

INDIAN UST R8: Underground Storage Tanks on Indian Land

The Indian Underground Storage Tank (UST) database provides information about underground storage tanks on Indian land in EPA Region 8 (Colorado, Montana, North Dakota, South Dakota, Utah, Wyoming and 27 Tribal Nations).

Date of Government Version: 01/29/2015	Source: EPA Region 8
Date Data Arrived at EDR: 01/30/2015	Telephone: 303-312-6137
Date Made Active in Reports: 03/13/2015	Last EDR Contact: 01/26/2015
Number of Days to Update: 42	Next Scheduled EDR Contact: 05/11/2015
	Data Release Frequency: Quarterly

# INDIAN UST R5: Underground Storage Tanks on Indian Land

The Indian Underground Storage Tank (UST) database provides information about underground storage tanks on Indian land in EPA Region 5 (Michigan, Minnesota and Wisconsin and Tribal Nations).

Date of Government Version: 01/30/2015 Date Data Arrived at EDR: 02/05/2015 Date Made Active in Reports: 03/13/2015 Number of Days to Update: 36 Source: EPA Region 5 Telephone: 312-886-6136 Last EDR Contact: 01/26/2015 Next Scheduled EDR Contact: 05/11/2015 Data Release Frequency: Varies

INDIAN UST R6: Underground Storage Tanks on Indian Land

The Indian Underground Storage Tank (UST) database provides information about underground storage tanks on Indian land in EPA Region 6 (Louisiana, Arkansas, Oklahoma, New Mexico, Texas and 65 Tribes).

Date of Government Version: 01/23/2015	Source: EPA Region 6
Date Data Arrived at EDR: 02/13/2015	Telephone: 214-665-7591
Date Made Active in Reports: 03/13/2015	Last EDR Contact: 01/26/2015
Number of Days to Update: 28	Next Scheduled EDR Contact: 05/11/2015
	Data Release Frequency: Semi-Annually

INDIAN UST R7: Underground Storage Tanks on Indian Land

The Indian Underground Storage Tank (UST) database provides information about underground storage tanks on Indian land in EPA Region 7 (Iowa, Kansas, Missouri, Nebraska, and 9 Tribal Nations).

Date of Government Version: 09/23/2014 Date Data Arrived at EDR: 11/25/2014 Date Made Active in Reports: 01/29/2015 Number of Days to Update: 65 Source: EPA Region 7 Telephone: 913-551-7003 Last EDR Contact: 01/26/2015 Next Scheduled EDR Contact: 05/11/2015 Data Release Frequency: Varies

INDIAN UST R10: Underground Storage Tanks on Indian Land

The Indian Underground Storage Tank (UST) database provides information about underground storage tanks on Indian land in EPA Region 10 (Alaska, Idaho, Oregon, Washington, and Tribal Nations).

Date of Government Version: 02/03/2015 Date Data Arrived at EDR: 02/12/2015 Date Made Active in Reports: 03/13/2015 Number of Days to Update: 29

Source: EPA Region 10 Telephone: 206-553-2857 Last EDR Contact: 01/26/2015 Next Scheduled EDR Contact: 05/11/2015 Data Release Frequency: Quarterly

INDIAN UST R4: Underground Storage Tanks on Indian Land

The Indian Underground Storage Tank (UST) database provides information about underground storage tanks on Indian land in EPA Region 4 (Alabama, Florida, Georgia, Kentucky, Mississippi, North Carolina, South Carolina, Tennessee and Tribal Nations)

Date of Government Version: 09/30/2014 Date Data Arrived at EDR: 03/03/2015 Date Made Active in Reports: 03/13/2015 Number of Days to Update: 10

Source: EPA Region 4 Telephone: 404-562-9424 Last EDR Contact: 01/26/2015 Next Scheduled EDR Contact: 05/11/2015 Data Release Frequency: Semi-Annually

FEMA UST: Underground Storage Tank Listing

A listing of all FEMA owned underground storage tanks.

Date of Government Version: 01/01/2010	Source: FEMA
Date Data Arrived at EDR: 02/16/2010	Telephone: 202-646-5797
Date Made Active in Reports: 04/12/2010	Last EDR Contact: 01/12/2015
Number of Days to Update: 55	Next Scheduled EDR Contact: 04/27/2015
	Data Release Frequency: Varies

# State and tribal institutional control / engineering control registries

INST CONTROL: Sites with Institutional Controls Sites that have institutional controls in place.	
Date of Government Version: 02/01/2015 Date Data Arrived at EDR: 03/03/2015	Source: Department of Environmental Protection Telephone: 304-558-2508
Date Made Active in Reports: 03/17/2015	Last EDR Contact: 02/24/2015
Number of Days to Update: 14	Next Scheduled EDR Contact: 06/08/2015
	Data Release Frequency: Varies

# State and tribal voluntary cleanup sites

INDIAN VCP R7: Voluntary Cleanup Priority Lisitng A listing of voluntary cleanup priority sites located on Indian Land located in Region 7.

Date of Government Version: 03/20/2008	Source: EPA, Region 7
Date Data Arrived at EDR: 04/22/2008	Telephone: 913-551-7365
Date Made Active in Reports: 05/19/2008	Last EDR Contact: 04/20/2009
Number of Days to Update: 27	Next Scheduled EDR Contact: 07
· ·	Data Release Frequency: Varies

INDIAN VCP R1: Voluntary Cleanup Priority Listing

A listing of voluntary cleanup priority sites located on Indian Land located in Region 1.

Date of Government Version: 09/29/2014 Date Data Arrived at EDR: 10/01/2014 Date Made Active in Reports: 11/06/2014 Number of Days to Update: 36

Source: EPA, Region 1 Telephone: 617-918-1102 Last EDR Contact: 12/31/2014 Next Scheduled EDR Contact: 04/13/2015 Data Release Frequency: Varies

07/20/2009

VCP: Voluntary Remediation Sites

Sites involved in the Voluntary Remediation Program.

Date of Government Version: 02/01/2015 Date Data Arrived at EDR: 03/03/2015 Date Made Active in Reports: 03/17/2015 Number of Days to Update: 14 Source: Department of Environmental Protection Telephone: 304-558-2745 Last EDR Contact: 02/24/2015 Next Scheduled EDR Contact: 06/08/2015 Data Release Frequency: Semi-Annually

# State and tribal Brownfields sites

BROWNFIELDS: Brownfields Sites Listing

Brownfields are abandoned, idle or underused commercial or industrial properties, where the expansion or redevelopment is hindered by real or perceived contamination. Brownfields vary in size, location, age, and past use -- they can be anything from a five-hundred acre automobile assembly plant to a small, abandoned corner gas station.

Date of Government Version: 05/14/2013 Date Data Arrived at EDR: 07/05/2013 Date Made Active in Reports: 08/15/2013 Number of Days to Update: 41 Source: Department of Environmental Protection Telephone: 304-926-0455 Last EDR Contact: 03/31/2015 Next Scheduled EDR Contact: 07/13/2015 Data Release Frequency: Varies

# ADDITIONAL ENVIRONMENTAL RECORDS

# Local Brownfield lists

US BROWNFIELDS: A Listing of Brownfields Sites

Brownfields are real property, the expansion, redevelopment, or reuse of which may be complicated by the presence or potential presence of a hazardous substance, pollutant, or contaminant. Cleaning up and reinvesting in these properties takes development pressures off of undeveloped, open land, and both improves and protects the environment. Assessment, Cleanup and Redevelopment Exchange System (ACRES) stores information reported by EPA Brownfields grant recipients on brownfields properties assessed or cleaned up with grant funding as well as information on Targeted Brownfields Assessments performed by EPA Regions. A listing of ACRES Brownfield sites is obtained from Cleanups in My Community. Cleanups in My Community provides information on Brownfields properties for which information is reported back to EPA, as well as areas served by Brownfields grant programs.

Date of Government Version: 12/22/2014 Date Data Arrived at EDR: 12/22/2014 Date Made Active in Reports: 01/29/2015 Number of Days to Update: 38 Source: Environmental Protection Agency Telephone: 202-566-2777 Last EDR Contact: 03/24/2015 Next Scheduled EDR Contact: 07/06/2015 Data Release Frequency: Semi-Annually

# Local Lists of Landfill / Solid Waste Disposal Sites

DEBRIS REGION 9: Torres Martinez Reservation Illegal Dump Site Locations A listing of illegal dump sites location on the Torres Martinez Indian Reservation located in eastern Riverside County and northern Imperial County, California.

Date of Government Version: 01/12/2009 Date Data Arrived at EDR: 05/07/2009 Date Made Active in Reports: 09/21/2009 Number of Days to Update: 137 Source: EPA, Region 9 Telephone: 415-947-4219 Last EDR Contact: 01/26/2015 Next Scheduled EDR Contact: 05/11/2015 Data Release Frequency: No Update Planned

# ODI: Open Dump Inventory

An open dump is defined as a disposal facility that does not comply with one or more of the Part 257 or Part 258 Subtitle D Criteria.

Date of Government Version: 06/30/1985 Date Data Arrived at EDR: 08/09/2004 Date Made Active in Reports: 09/17/2004 Number of Days to Update: 39 Source: Environmental Protection Agency Telephone: 800-424-9346 Last EDR Contact: 06/09/2004 Next Scheduled EDR Contact: N/A Data Release Frequency: No Update Planned

INDIAN ODI: Report on the Status of Open Dumps on Indian Lands Location of open dumps on Indian land.

Date of Government Version: 12/31/1998 Date Data Arrived at EDR: 12/03/2007 Date Made Active in Reports: 01/24/2008 Number of Days to Update: 52 Source: Environmental Protection Agency Telephone: 703-308-8245 Last EDR Contact: 02/02/2015 Next Scheduled EDR Contact: 05/18/2015 Data Release Frequency: Varies

### Local Lists of Hazardous waste / Contaminated Sites

### US CDL: Clandestine Drug Labs

A listing of clandestine drug lab locations. The U.S. Department of Justice ("the Department") provides this web site as a public service. It contains addresses of some locations where law enforcement agencies reported they found chemicals or other items that indicated the presence of either clandestine drug laboratories or dumpsites. In most cases, the source of the entries is not the Department, and the Department has not verified the entry and does not guarantee its accuracy. Members of the public must verify the accuracy of all entries by, for example, contacting local law enforcement and local health departments.

Date of Government Version: 02/25/2015	Source: Drug Enforcement Administration
Date Data Arrived at EDR: 03/10/2015	Telephone: 202-307-1000
Date Made Active in Reports: 03/25/2015	Last EDR Contact: 03/03/2015
Number of Days to Update: 15	Next Scheduled EDR Contact: 06/15/2015
	Data Release Frequency: Quarterly

# CDL: Drug Lab Site Locations

A listing of clandestine drug lab site locations.

Date of Government Version: 09/26/2014	Source: Department of Environmental Protection
Date Data Arrived at EDR: 10/02/2014	Telephone: 304-926-0499
Date Made Active in Reports: 10/30/2014	Last EDR Contact: 02/23/2015
Number of Days to Update: 28	Next Scheduled EDR Contact: 04/27/2015
	Data Release Frequency: Varies

# US HIST CDL: National Clandestine Laboratory Register

A listing of clandestine drug lab locations. The U.S. Department of Justice ("the Department") provides this web site as a public service. It contains addresses of some locations where law enforcement agencies reported they found chemicals or other items that indicated the presence of either clandestine drug laboratories or dumpsites. In most cases, the source of the entries is not the Department, and the Department has not verified the entry and does not guarantee its accuracy. Members of the public must verify the accuracy of all entries by, for example, contacting local law enforcement and local health departments.

Date of Government Version: 02/25/2015	Source: Drug Enforcement Administration
Date Data Arrived at EDR: 03/10/2015	Telephone: 202-307-1000
Date Made Active in Reports: 03/25/2015	Last EDR Contact: 03/03/2015
Number of Days to Update: 15	Next Scheduled EDR Contact: 06/15/2015
	Data Release Frequency: No Update Planned

# Local Land Records

### LIENS 2: CERCLA Lien Information

A Federal CERCLA ('Superfund') lien can exist by operation of law at any site or property at which EPA has spent Superfund monies. These monies are spent to investigate and address releases and threatened releases of contamination. CERCLIS provides information as to the identity of these sites and properties.

Date of Government Version: 02/18/2014	Source: Environmental Protection Agency
Date Data Arrived at EDR: 03/18/2014	Telephone: 202-564-6023
Date Made Active in Reports: 04/24/2014	Last EDR Contact: 01/30/2015
Number of Days to Update: 37	Next Scheduled EDR Contact: 05/11/2015
	Data Release Frequency: Varies

# **Records of Emergency Release Reports**

HMIRS: Hazardous Materials Information Reporting System Hazardous Materials Incident Report System. HMIRS contains hazardous material spill incidents reported to DOT.

Date of Government Version: 12/29/2014SDate Data Arrived at EDR: 12/30/2014SDate Made Active in Reports: 03/09/2015SNumber of Days to Update: 69S

Source: U.S. Department of Transportation Telephone: 202-366-4555 Last EDR Contact: 03/31/2015 Next Scheduled EDR Contact: 07/13/2015 Data Release Frequency: Annually

#### SPILLS: Spills Listing

A listing of spills and releases reported to the Office of Emergency Services, they do not include any TRI information.

Date of Government Version: 02/26/2015	Source: Office of Emergency Services
Date Data Arrived at EDR: 02/26/2015	Telephone: 304-558-5380
Date Made Active in Reports: 03/17/2015	Last EDR Contact: 02/23/2015
Number of Days to Update: 19	Next Scheduled EDR Contact: 05/11/2015
	Data Release Frequency: Varies

# Other Ascertainable Records

#### RCRA NonGen / NLR: RCRA - Non Generators

RCRAInfo is EPA's comprehensive information system, providing access to data supporting the Resource Conservation and Recovery Act (RCRA) of 1976 and the Hazardous and Solid Waste Amendments (HSWA) of 1984. The database includes selective information on sites which generate, transport, store, treat and/or dispose of hazardous waste as defined by the Resource Conservation and Recovery Act (RCRA). Non-Generators do not presently generate hazardous waste.

Date of Government Version: 12/09/2014 Date Data Arrived at EDR: 12/29/2014 Date Made Active in Reports: 01/29/2015 Number of Days to Update: 31 Source: Environmental Protection Agency Telephone: 800-438-2474 Last EDR Contact: 03/31/2015 Next Scheduled EDR Contact: 07/13/2015 Data Release Frequency: Varies

DOT OPS: Incident and Accident Data

Department of Transporation, Office of Pipeline Safety Incident and Accident data.

Date of Government Version: 07/31/2012	Source: Department of Transporation, Office of Pipeline Safety
Date Data Arrived at EDR: 08/07/2012	Telephone: 202-366-4595
Date Made Active in Reports: 09/18/2012	Last EDR Contact: 02/03/2015
Number of Days to Update: 42	Next Scheduled EDR Contact: 05/18/2015
	Data Release Frequency: Varies

#### DOD: Department of Defense Sites

This data set consists of federally owned or administered lands, administered by the Department of Defense, that have any area equal to or greater than 640 acres of the United States, Puerto Rico, and the U.S. Virgin Islands.

Date of Government Version: 12/31/2005 Date Data Arrived at EDR: 11/10/2006 Date Made Active in Reports: 01/11/2007 Number of Days to Update: 62 Source: USGS Telephone: 888-275-8747 Last EDR Contact: 01/15/2015 Next Scheduled EDR Contact: 04/27/2015 Data Release Frequency: Semi-Annually

### FUDS: Formerly Used Defense Sites

The listing includes locations of Formerly Used Defense Sites properties where the US Army Corps of Engineers is actively working or will take necessary cleanup actions.

Date of Government Version: 06/06/2014 Date Data Arrived at EDR: 09/10/2014 Date Made Active in Reports: 09/18/2014 Number of Days to Update: 8 Source: U.S. Army Corps of Engineers Telephone: 202-528-4285 Last EDR Contact: 03/13/2015 Next Scheduled EDR Contact: 06/22/2015 Data Release Frequency: Varies

# CONSENT: Superfund (CERCLA) Consent Decrees

Number of Days to Update: 14

Major legal settlements that establish responsibility and standards for cleanup at NPL (Superfund) sites. Released periodically by United States District Courts after settlement by parties to litigation matters.

periodically by United States District Courts at	fter settlement by parties to litigation matters.
Date of Government Version: 01/23/2015 Date Data Arrived at EDR: 02/13/2015 Date Made Active in Reports: 03/09/2015 Number of Days to Update: 24	Source: Department of Justice, Consent Decree Library Telephone: Varies Last EDR Contact: 03/30/2015 Next Scheduled EDR Contact: 07/13/2015 Data Release Frequency: Varies
ROD: Records Of Decision Record of Decision. ROD documents mandate and health information to aid in the cleanup.	e a permanent remedy at an NPL (Superfund) site containing technical
Date of Government Version: 11/25/2013 Date Data Arrived at EDR: 12/12/2013 Date Made Active in Reports: 02/24/2014 Number of Days to Update: 74	Source: EPA Telephone: 703-416-0223 Last EDR Contact: 03/10/2015 Next Scheduled EDR Contact: 06/22/2015 Data Release Frequency: Annually
shut down, large piles of the sand-like materia the ore. Levels of human exposure to radioad	o for federal government use in national defense programs. When the mills al (mill tailings) remain after uranium has been extracted from ctive materials from the piles are low; however, in some cases tailings e potential health hazards of the tailings were recognized.
Date of Government Version: 09/14/2010 Date Data Arrived at EDR: 10/07/2011 Date Made Active in Reports: 03/01/2012 Number of Days to Update: 146	Source: Department of Energy Telephone: 505-845-0011 Last EDR Contact: 02/27/2015 Next Scheduled EDR Contact: 06/08/2015 Data Release Frequency: Varies
US MINES: Mines Master Index File Contains all mine identification numbers issued for mines active or opened since 1971. The data also includes violation information.	
Date of Government Version: 12/30/2014 Date Data Arrived at EDR: 12/31/2014 Date Made Active in Reports: 01/29/2015 Number of Days to Update: 29	Source: Department of Labor, Mine Safety and Health Administration Telephone: 303-231-5959 Last EDR Contact: 03/06/2015 Next Scheduled EDR Contact: 06/15/2015 Data Release Frequency: Semi-Annually
TRIS: Toxic Chemical Release Inventory System Toxic Release Inventory System. TRIS identifies facilities which release toxic chemicals to the air, water and land in reportable quantities under SARA Title III Section 313.	
Date of Government Version: 12/31/2011 Date Data Arrived at EDR: 07/31/2013 Date Made Active in Reports: 09/13/2013 Number of Days to Update: 44	Source: EPA Telephone: 202-566-0250 Last EDR Contact: 01/29/2015 Next Scheduled EDR Contact: 06/08/2015 Data Release Frequency: Annually
TSCA: Toxic Substances Control Act Toxic Substances Control Act. TSCA identifies manufacturers and importers of chemical substances included on the TSCA Chemical Substance Inventory list. It includes data on the production volume of these substances by plant site.	
Date of Government Version: 12/31/2012 Date Data Arrived at EDR: 01/15/2015 Date Made Active in Reports: 01/29/2015	Source: EPA Telephone: 202-260-5521 Last EDR Contact: 03/27/2015

Next Scheduled EDR Contact: 07/06/2015 Data Release Frequency: Every 4 Years

FTTS: FIFRA/ TSCA Tracking System - FIFRA (Federal Insecticide, Fungicide, & Rodenticide Act)/TSCA (Toxic Substances Control Act) FTTS tracks administrative cases and pesticide enforcement actions and compliance activities related to FIFRA, TSCA and EPCRA (Emergency Planning and Community Right-to-Know Act). To maintain currency, EDR contacts the Agency on a quarterly basis.

Date of Government Version: 04/09/2009	Source: EPA/Office of Prevention, Pesticides and Toxic Substances
Date Data Arrived at EDR: 04/16/2009	Telephone: 202-566-1667
Date Made Active in Reports: 05/11/2009	Last EDR Contact: 02/23/2015
Number of Days to Update: 25	Next Scheduled EDR Contact: 06/08/2015
	Data Release Frequency: Quarterly

FTTS INSP: FIFRA/ TSCA Tracking System - FIFRA (Federal Insecticide, Fungicide, & Rodenticide Act)/TSCA (Toxic Substances Control Act) A listing of FIFRA/TSCA Tracking System (FTTS) inspections and enforcements.

Date of Government Version: 04/09/2009	Source: EPA
Date Data Arrived at EDR: 04/16/2009	Telephone: 202-566-1667
Date Made Active in Reports: 05/11/2009	Last EDR Contact: 02/23/2015
Number of Days to Update: 25	Next Scheduled EDR Contact: 06/08/2015
	Data Release Frequency: Quarterly

# HIST FTTS: FIFRA/TSCA Tracking System Administrative Case Listing

A complete administrative case listing from the FIFRA/TSCA Tracking System (FTTS) for all ten EPA regions. The information was obtained from the National Compliance Database (NCDB). NCDB supports the implementation of FIFRA (Federal Insecticide, Fungicide, and Rodenticide Act) and TSCA (Toxic Substances Control Act). Some EPA regions are now closing out records. Because of that, and the fact that some EPA regions are not providing EPA Headquarters with updated records, it was decided to create a HIST FTTS database. It included records that may not be included in the newer FTTS database updates. This database is no longer updated.

Date of Government Version: 10/19/2006 Date Data Arrived at EDR: 03/01/2007 Date Made Active in Reports: 04/10/2007 Number of Days to Update: 40 Source: Environmental Protection Agency Telephone: 202-564-2501 Last EDR Contact: 12/17/2007 Next Scheduled EDR Contact: 03/17/2008 Data Release Frequency: No Update Planned

# HIST FTTS INSP: FIFRA/TSCA Tracking System Inspection & Enforcement Case Listing

A complete inspection and enforcement case listing from the FIFRA/TSCA Tracking System (FTTS) for all ten EPA regions. The information was obtained from the National Compliance Database (NCDB). NCDB supports the implementation of FIFRA (Federal Insecticide, Fungicide, and Rodenticide Act) and TSCA (Toxic Substances Control Act). Some EPA regions are now closing out records. Because of that, and the fact that some EPA regions are not providing EPA Headquarters with updated records, it was decided to create a HIST FTTS database. It included records that may not be included in the newer FTTS database updates. This database is no longer updated.

Date of Government Version: 10/19/2006 Date Data Arrived at EDR: 03/01/2007 Date Made Active in Reports: 04/10/2007 Number of Days to Update: 40 Source: Environmental Protection Agency Telephone: 202-564-2501 Last EDR Contact: 12/17/2008 Next Scheduled EDR Contact: 03/17/2008 Data Release Frequency: No Update Planned

# SSTS: Section 7 Tracking Systems

Section 7 of the Federal Insecticide, Fungicide and Rodenticide Act, as amended (92 Stat. 829) requires all registered pesticide-producing establishments to submit a report to the Environmental Protection Agency by March 1st each year. Each establishment must report the types and amounts of pesticides, active ingredients and devices being produced, and those having been produced and sold or distributed in the past year.

Date of Government Version: 12/31/2009 Date Data Arrived at EDR: 12/10/2010 Date Made Active in Reports: 02/25/2011 Number of Days to Update: 77 Source: EPA Telephone: 202-564-4203 Last EDR Contact: 01/26/2015 Next Scheduled EDR Contact: 05/11/2015 Data Release Frequency: Annually

#### ICIS: Integrated Compliance Information System

The Integrated Compliance Information System (ICIS) supports the information needs of the national enforcement and compliance program as well as the unique needs of the National Pollutant Discharge Elimination System (NPDES) program.

Date of Government Version: 01/23/2015	Source: Environmental Protection Agency
Date Data Arrived at EDR: 02/06/2015	Telephone: 202-564-5088
Date Made Active in Reports: 03/09/2015	Last EDR Contact: 01/09/2015
Number of Days to Update: 31	Next Scheduled EDR Contact: 04/27/2015
	Data Release Frequency: Quarterly

#### PADS: PCB Activity Database System

PCB Activity Database. PADS Identifies generators, transporters, commercial storers and/or brokers and disposers of PCB's who are required to notify the EPA of such activities.

Date of Government Version: 07/01/2014	Source: EPA
Date Data Arrived at EDR: 10/15/2014	Telephone: 202-566-0500
Date Made Active in Reports: 11/17/2014	Last EDR Contact: 01/16/2015
Number of Days to Update: 33	Next Scheduled EDR Contact: 04/27/2015
	Data Release Frequency: Annually

#### MLTS: Material Licensing Tracking System

MLTS is maintained by the Nuclear Regulatory Commission and contains a list of approximately 8,100 sites which possess or use radioactive materials and which are subject to NRC licensing requirements. To maintain currency, EDR contacts the Agency on a quarterly basis.

Date of Government Version: 12/29/2014	So
Date Data Arrived at EDR: 01/08/2015	Te
Date Made Active in Reports: 01/29/2015	La
Number of Days to Update: 21	Ne
	_

Source: Nuclear Regulatory Commission Telephone: 301-415-7169 Last EDR Contact: 03/09/2015 Next Scheduled EDR Contact: 06/22/2015 Data Release Frequency: Quarterly

### RADINFO: Radiation Information Database

The Radiation Information Database (RADINFO) contains information about facilities that are regulated by U.S. Environmental Protection Agency (EPA) regulations for radiation and radioactivity.

Date of Government Version: 02/27/2015	Source: Environmental Protection Agency
Date Data Arrived at EDR: 02/27/2015	Telephone: 202-343-9775
Date Made Active in Reports: 03/25/2015	Last EDR Contact: 02/27/2015
Number of Days to Update: 26	Next Scheduled EDR Contact: 04/20/2015
	Data Release Frequency: Quarterly

### FINDS: Facility Index System/Facility Registry System

Facility Index System. FINDS contains both facility information and 'pointers' to other sources that contain more detail. EDR includes the following FINDS databases in this report: PCS (Permit Compliance System), AIRS (Aerometric Information Retrieval System), DOCKET (Enforcement Docket used to manage and track information on civil judicial enforcement cases for all environmental statutes), FURS (Federal Underground Injection Control), C-DOCKET (Criminal Docket System used to track criminal enforcement actions for all environmental statutes), FFIS (Federal Facilities Information System), STATE (State Environmental Laws and Statutes), and PADS (PCB Activity Data System).

Date of Government Version: 01/18/2015		
Date Data Arrived at EDR: 02/27/2015		
Date Made Active in Reports: 03/25/2015		
Number of Days to Update: 26		

Source: EPA Telephone: (215) 814-5000 Last EDR Contact: 03/09/2015 Next Scheduled EDR Contact: 06/22/2015 Data Release Frequency: Quarterly

#### RAATS: RCRA Administrative Action Tracking System

RCRA Administration Action Tracking System. RAATS contains records based on enforcement actions issued under RCRA pertaining to major violators and includes administrative and civil actions brought by the EPA. For administration actions after September 30, 1995, data entry in the RAATS database was discontinued. EPA will retain a copy of the database for historical records. It was necessary to terminate RAATS because a decrease in agency resources made it impossible to continue to update the information contained in the database.

Date of Government Version: 04/17/1995 Date Data Arrived at EDR: 07/03/1995 Date Made Active in Reports: 08/07/1995 Number of Days to Update: 35 Source: EPA Telephone: 202-564-4104 Last EDR Contact: 06/02/2008 Next Scheduled EDR Contact: 09/01/2008 Data Release Frequency: No Update Planned

#### RMP: Risk Management Plans

When Congress passed the Clean Air Act Amendments of 1990, it required EPA to publish regulations and guidance for chemical accident prevention at facilities using extremely hazardous substances. The Risk Management Program Rule (RMP Rule) was written to implement Section 112(r) of these amendments. The rule, which built upon existing industry codes and standards, requires companies of all sizes that use certain flammable and toxic substances to develop a Risk Management Program, which includes a(n): Hazard assessment that details the potential effects of an accidental release, an accident history of the last five years, and an evaluation of worst-case and alternative accidental releases; Prevention program that includes safety precautions and maintenance, monitoring, and employee training measures; and Emergency response program that spells out emergency health care, employee training measures and procedures for informing the public and response agencies (e.g the fire department) should an accident occur.

Date of Government Version: 02/01/2015 Date Data Arrived at EDR: 02/13/2015 Date Made Active in Reports: 03/25/2015 Number of Days to Update: 40 Source: Environmental Protection Agency Telephone: 202-564-8600 Last EDR Contact: 01/26/2015 Next Scheduled EDR Contact: 05/11/2015 Data Release Frequency: Varies

#### BRS: Biennial Reporting System

The Biennial Reporting System is a national system administered by the EPA that collects data on the generation and management of hazardous waste. BRS captures detailed data from two groups: Large Quantity Generators (LQG) and Treatment, Storage, and Disposal Facilities.

Date of Government Version: 12/31/2011 Date Data Arrived at EDR: 02/26/2013 Date Made Active in Reports: 04/19/2013 Number of Days to Update: 52 Source: EPA/NTIS Telephone: 800-424-9346 Last EDR Contact: 02/24/2015 Next Scheduled EDR Contact: 06/08/2015 Data Release Frequency: Biennially

UIC: Underground Injection Wells A listing of underground injection well locations.

> Date of Government Version: 01/13/2015 Date Data Arrived at EDR: 01/15/2015 Date Made Active in Reports: 02/23/2015 Number of Days to Update: 39

Source: Department of Environmental Protection Telephone: 304-926-0499 Last EDR Contact: 01/15/2015 Next Scheduled EDR Contact: 04/27/2015 Data Release Frequency: Varies

DRYCLEANERS: Listing of Drycleaner Locations A listing of drycleaners which use perchloroethylene.

Date of Government Version: 02/18/2015 Date Data Arrived at EDR: 02/20/2015 Date Made Active in Reports: 03/17/2015 Number of Days to Update: 25 Source: Department of Environmental Protection Telephone: 304-926-0475 Last EDR Contact: 02/16/2015 Next Scheduled EDR Contact: 06/01/2015 Data Release Frequency: Varies

NPDES: Wastewater Discharge Permits Listing A listing of wastewater discharge permits.

> Date of Government Version: 01/26/2015 Date Data Arrived at EDR: 01/27/2015 Date Made Active in Reports: 02/23/2015 Number of Days to Update: 27

Source: Department of Environmental Protection Telephone: 304-926-0495 Last EDR Contact: 01/19/2015 Next Scheduled EDR Contact: 05/04/2015 Data Release Frequency: Varies

AIRS: Permitted Facility and Emissions Listing Permitted facility and emissions information list	ting.	
Date of Government Version: 10/31/2014 Date Data Arrived at EDR: 11/14/2014 Date Made Active in Reports: 12/08/2014 Number of Days to Update: 24	Source: Department of Environmental Protection Telephone: 304-926-0499 Last EDR Contact: 01/26/2015 Next Scheduled EDR Contact: 05/11/2015 Data Release Frequency: Varies	
INDIAN RESERV: Indian Reservations This map layer portrays Indian administered la than 640 acres.	inds of the United States that have any area equal to or greater	
Date of Government Version: 12/31/2005 Date Data Arrived at EDR: 12/08/2006 Date Made Active in Reports: 01/11/2007 Number of Days to Update: 34	Source: USGS Telephone: 202-208-3710 Last EDR Contact: 01/15/2015 Next Scheduled EDR Contact: 04/27/2015 Data Release Frequency: Semi-Annually	
SCRD DRYCLEANERS: State Coalition for Remediation of Drycleaners Listing The State Coalition for Remediation of Drycleaners was established in 1998, with support from the U.S. EPA Office of Superfund Remediation and Technology Innovation. It is comprised of representatives of states with established drycleaner remediation programs. Currently the member states are Alabama, Connecticut, Florida, Illinois, Kansas, Minnesota, Missouri, North Carolina, Oregon, South Carolina, Tennessee, Texas, and Wisconsin.		
Date of Government Version: 03/07/2011 Date Data Arrived at EDR: 03/09/2011 Date Made Active in Reports: 05/02/2011 Number of Days to Update: 54	Source: Environmental Protection Agency Telephone: 615-532-8599 Last EDR Contact: 02/18/2015 Next Scheduled EDR Contact: 06/01/2015 Data Release Frequency: Varies	
US FIN ASSUR: Financial Assurance Information All owners and operators of facilities that treat, store, or dispose of hazardous waste are required to provide proof that they will have sufficient funds to pay for the clean up, closure, and post-closure care of their facilities.		
Date of Government Version: 03/09/2015 Date Data Arrived at EDR: 03/10/2015 Date Made Active in Reports: 03/25/2015 Number of Days to Update: 15	Source: Environmental Protection Agency Telephone: 202-566-1917 Last EDR Contact: 02/16/2015 Next Scheduled EDR Contact: 06/01/2015 Data Release Frequency: Quarterly	
COAL ASH EPA: Coal Combustion Residues Surface Impoundments List A listing of coal combustion residues surface impoundments with high hazard potential ratings.		
Date of Government Version: 07/01/2014 Date Data Arrived at EDR: 09/10/2014 Date Made Active in Reports: 10/20/2014 Number of Days to Update: 40	Source: Environmental Protection Agency Telephone: N/A Last EDR Contact: 03/13/2015 Next Scheduled EDR Contact: 06/22/2015 Data Release Frequency: Varies	
Financial Assurance: Financial Assurance Informtion Listing A listing of financial assurance information for underground storage tank facilities. Financial assurance is intended to ensure that resources are available to pay for the cost of closure, post-closure care, and corrective measures if the owner or operator of a regulated facility is unable or unwilling to pay.		
Date of Government Version: 03/05/2013 Date Data Arrived at EDR: 03/07/2013 Date Made Active in Reports: 04/05/2013 Number of Days to Update: 29	Source: Department of Environmental Protection Telephone: 304-926-0499 Last EDR Contact: 02/27/2015 Next Scheduled EDR Contact: 06/15/2015 Data Release Frequency: Varies	

### PCB TRANSFORMER: PCB Transformer Registration Database The database of PCB transformer registrations that includes all PCB registration submittals.

Date of Government Version: 02/01/2011 Date Data Arrived at EDR: 10/19/2011 Date Made Active in Reports: 01/10/2012 Number of Days to Update: 83 Source: Environmental Protection Agency Telephone: 202-566-0517 Last EDR Contact: 01/30/2015 Next Scheduled EDR Contact: 05/11/2015 Data Release Frequency: Varies

### COAL ASH: Coal Ash Landills

A listing of coal ash landfill site locations.

Date of Government Version: 04/07/2011 Date Data Arrived at EDR: 04/27/2011 Date Made Active in Reports: 06/02/2011 Number of Days to Update: 36 Source: Department of Environmental Protection Telephone: 304-926-0499 Last EDR Contact: 10/14/2014 Next Scheduled EDR Contact: 01/26/2015 Data Release Frequency: Varies

### EPA WATCH LIST: EPA WATCH LIST

EPA maintains a "Watch List" to facilitate dialogue between EPA, state and local environmental agencies on enforcement matters relating to facilities with alleged violations identified as either significant or high priority. Being on the Watch List does not mean that the facility has actually violated the law only that an investigation by EPA or a state or local environmental agency has led those organizations to allege that an unproven violation has in fact occurred. Being on the Watch List does not represent a higher level of concern regarding the alleged violations that were detected, but instead indicates cases requiring additional dialogue between EPA, state and local agencies - primarily because of the length of time the alleged violation has gone unaddressed or unresolved.

Date of Government Version: 08/30/2013 Date Data Arrived at EDR: 03/21/2014 Date Made Active in Reports: 06/17/2014 Number of Days to Update: 88 Source: Environmental Protection Agency Telephone: 617-520-3000 Last EDR Contact: 02/09/2015 Next Scheduled EDR Contact: 05/25/2015 Data Release Frequency: Quarterly

### 2020 COR ACTION: 2020 Corrective Action Program List

The EPA has set ambitious goals for the RCRA Corrective Action program by creating the 2020 Corrective Action Universe. This RCRA cleanup baseline includes facilities expected to need corrective action. The 2020 universe contains a wide variety of sites. Some properties are heavily contaminated while others were contaminated but have since been cleaned up. Still others have not been fully investigated yet, and may require little or no remediation. Inclusion in the 2020 Universe does not necessarily imply failure on the part of a facility to meet its RCRA obligations.

Date of Government Version: 04/22/2013 Date Data Arrived at EDR: 03/03/2015 Date Made Active in Reports: 03/09/2015 Number of Days to Update: 6 Source: Environmental Protection Agency Telephone: 703-308-4044 Last EDR Contact: 02/13/2015 Next Scheduled EDR Contact: 05/25/2015 Data Release Frequency: Varies

### PRP: Potentially Responsible Parties

A listing of verified Potentially Responsible Parties

Date of Government Version: 10/25/2013 Date Data Arrived at EDR: 10/17/2014 Date Made Active in Reports: 10/20/2014 Number of Days to Update: 3 Source: EPA Telephone: 202-564-6023 Last EDR Contact: 02/13/2015 Next Scheduled EDR Contact: 05/25/2015 Data Release Frequency: Quarterly

LEAD SMELTER 1: Lead Smelter Sites A listing of former lead smelter site locations.

> Date of Government Version: 11/25/2014 Date Data Arrived at EDR: 11/26/2014 Date Made Active in Reports: 01/29/2015 Number of Days to Update: 64

Source: Environmental Protection Agency Telephone: 703-603-8787 Last EDR Contact: 01/05/2015 Next Scheduled EDR Contact: 04/20/2015 Data Release Frequency: Varies

#### LEAD SMELTER 2: Lead Smelter Sites

A list of several hundred sites in the U.S. where secondary lead smelting was done from 1931and 1964. These sites may pose a threat to public health through ingestion or inhalation of contaminated soil or dust

Date of Government Version: 04/05/2001	Source: American Journal of Public Health
Date Data Arrived at EDR: 10/27/2010	Telephone: 703-305-6451
Date Made Active in Reports: 12/02/2010	Last EDR Contact: 12/02/2009
Number of Days to Update: 36	Next Scheduled EDR Contact: N/A
	Data Release Frequency: No Update Planned

FEDLAND: Federal and Indian Lands

Federally and Indian administrated lands of the United States. Lands included are administrated by: Army Corps of Engineers, Bureau of Reclamation, National Wild and Scenic River, National Wildlife Refuge, Public Domain Land, Wilderness, Wilderness Study Area, Wildlife Management Area, Bureau of Indian Affairs, Bureau of Land Management, Department of Justice, Forest Service, Fish and Wildlife Service, National Park Service.

Date of Government Version: 12/31/2005 Date Data Arrived at EDR: 02/06/2006 Date Made Active in Reports: 01/11/2007 Number of Days to Update: 339 Source: U.S. Geological Survey Telephone: 888-275-8747 Last EDR Contact: 01/15/2015 Next Scheduled EDR Contact: 04/27/2015 Data Release Frequency: N/A

### COAL ASH DOE: Steam-Electric Plant Operation Data

A listing of power plants that store ash in surface ponds.

Date of Government Version: 12/31/2005	Source: Department of Energy
Date Data Arrived at EDR: 08/07/2009	Telephone: 202-586-8719
Date Made Active in Reports: 10/22/2009	Last EDR Contact: 01/15/2015
Number of Days to Update: 76	Next Scheduled EDR Contact: 04/27/2015
	Data Release Frequency: Varies

### US AIRS (AFS): Aerometric Information Retrieval System Facility Subsystem (AFS)

The database is a sub-system of Aerometric Information Retrieval System (AIRS). AFS contains compliance data on air pollution point sources regulated by the U.S. EPA and/or state and local air regulatory agencies. This information comes from source reports by various stationary sources of air pollution, such as electric power plants, steel mills, factories, and universities, and provides information about the air pollutants they produce. Action, air program, air program pollutant, and general level plant data. It is used to track emissions and compliance data from industrial plants.

Date of Government Version: 10/16/2014 Date Data Arrived at EDR: 10/31/2014 Date Made Active in Reports: 11/17/2014 Number of Days to Update: 17	Source: EPA Telephone: 202-564-2496 Last EDR Contact: 03/30/2015 Next Scheduled EDR Contact: 07/13/2015 Data Release Frequency: Annually
US AIRS MINOR: Air Facility System Data A listing of minor source facilities.	
Date of Government Version: 10/16/2014 Date Data Arrived at EDR: 10/31/2014 Date Made Active in Reports: 11/17/2014 Number of Days to Update: 17	Source: EPA Telephone: 202-564-2496 Last EDR Contact: 03/30/2015 Next Scheduled EDR Contact: 07/13/2015

#### EDR HIGH RISK HISTORICAL RECORDS

#### EDR Exclusive Records

EDR MGP: EDR Proprietary Manufactured Gas Plants

The EDR Proprietary Manufactured Gas Plant Database includes records of coal gas plants (manufactured gas plants) compiled by EDR's researchers. Manufactured gas sites were used in the United States from the 1800's to 1950's to produce a gas that could be distributed and used as fuel. These plants used whale oil, rosin, coal, or a mixture of coal, oil, and water that also produced a significant amount of waste. Many of the byproducts of the gas production, such as coal tar (oily waste containing volatile and non-volatile chemicals), sludges, oils and other compounds are potentially hazardous to human health and the environment. The byproduct from this process was frequently disposed of directly at the plant site and can remain or spread slowly, serving as a continuous source of soil and groundwater contamination.

Data Release Frequency: Annually

Date of Government Version: N/A Date Data Arrived at EDR: N/A Date Made Active in Reports: N/A Number of Days to Update: N/A Source: EDR, Inc. Telephone: N/A Last EDR Contact: N/A Next Scheduled EDR Contact: N/A Data Release Frequency: No Update Planned

#### EDR US Hist Auto Stat: EDR Exclusive Historic Gas Stations

EDR has searched selected national collections of business directories and has collected listings of potential gas station/filling station/service station sites that were available to EDR researchers. EDR's review was limited to those categories of sources that might, in EDR's opinion, include gas station/filling station/service station establishments. The categories reviewed included, but were not limited to gas, gas station, gasoline station, filling station, auto, automobile repair, auto service station, service station, etc. This database falls within a category of information EDR classifies as "High Risk Historical Records", or HRHR. EDR's HRHR effort presents unique and sometimes proprietary data about past sites and operations that typically create environmental concerns, but may not show up in current government records searches.

Date of Government Version: N/A Date Data Arrived at EDR: N/A Date Made Active in Reports: N/A Number of Days to Update: N/A Source: EDR, Inc. Telephone: N/A Last EDR Contact: N/A Next Scheduled EDR Contact: N/A Data Release Frequency: Varies

### EDR US Hist Cleaners: EDR Exclusive Historic Dry Cleaners

EDR has searched selected national collections of business directories and has collected listings of potential dry cleaner sites that were available to EDR researchers. EDR's review was limited to those categories of sources that might, in EDR's opinion, include dry cleaning establishments. The categories reviewed included, but were not limited to dry cleaners, cleaners, laundry, laundromat, cleaning/laundry, wash & dry etc. This database falls within a category of information EDR classifies as "High Risk Historical Records", or HRHR. EDR's HRHR effort presents unique and sometimes proprietary data about past sites and operations that typically create environmental concerns, but may not show up in current government records searches.

Date of Government Version: N/A Date Data Arrived at EDR: N/A Date Made Active in Reports: N/A Number of Days to Update: N/A Source: EDR, Inc. Telephone: N/A Last EDR Contact: N/A Next Scheduled EDR Contact: N/A Data Release Frequency: Varies

### EDR RECOVERED GOVERNMENT ARCHIVES

#### **Exclusive Recovered Govt. Archives**

RGA LUST: Recovered Government Archive Leaking Underground Storage Tank The EDR Recovered Government Archive Leaking Underground Storage Tank database provides a list of LUST incidents derived from historical databases and includes many records that no longer appear in current government lists. Compiled from Records formerly available from the Division of Environmental Protection in West Virgina.

Date of Government Version: N/A Date Data Arrived at EDR: 07/01/2013 Date Made Active in Reports: 12/30/2013 Number of Days to Update: 182

Source: Division of Environmental Protection Telephone: N/A Last EDR Contact: 06/01/2012 Next Scheduled EDR Contact: N/A Data Release Frequency: Varies

### RGA LF: Recovered Government Archive Solid Waste Facilities List

The EDR Recovered Government Archive Landfill database provides a list of landfills derived from historical databases and includes many records that no longer appear in current government lists. Compiled from Records formerly available from the Division of Environmental Protection in West Virgina.

Date of Government Version: N/A	Source: Division of Environmental Protection
Date Data Arrived at EDR: 07/01/2013	Telephone: N/A
Date Made Active in Reports: 01/20/2014	Last EDR Contact: 06/01/2012
Number of Days to Update: 203	Next Scheduled EDR Contact: N/A
	Data Release Frequency: Varies

### OTHER DATABASE(S)

Depending on the geographic area covered by this report, the data provided in these specialty databases may or may not be complete. For example, the existence of wetlands information data in a specific report does not mean that all wetlands in the area covered by the report are included. Moreover, the absence of any reported wetlands information does not necessarily mean that wetlands do not exist in the area covered by the report.

NJ MANIFEST: Manifest Information Hazardous waste manifest information.	
Date of Government Version: 12/31/2011 Date Data Arrived at EDR: 07/19/2012 Date Made Active in Reports: 08/28/2012 Number of Days to Update: 40	Source: Department of Environmental Protection Telephone: N/A Last EDR Contact: 01/12/2015 Next Scheduled EDR Contact: 04/27/2015 Data Release Frequency: Annually
NY MANIFEST: Facility and Manifest Data Manifest is a document that lists and tracks ha facility.	azardous waste from the generator through transporters to a TSD
Date of Government Version: 01/01/2015 Date Data Arrived at EDR: 02/04/2015 Date Made Active in Reports: 02/27/2015 Number of Days to Update: 23	Source: Department of Environmental Conservation Telephone: 518-402-8651 Last EDR Contact: 02/04/2015 Next Scheduled EDR Contact: 05/18/2015 Data Release Frequency: Annually
PA MANIFEST: Manifest Information Hazardous waste manifest information.	
Date of Government Version: 12/31/2013 Date Data Arrived at EDR: 07/21/2014 Date Made Active in Reports: 08/25/2014 Number of Days to Update: 35	Source: Department of Environmental Protection Telephone: 717-783-8990 Last EDR Contact: 01/19/2015 Next Scheduled EDR Contact: 05/04/2015 Data Release Frequency: Annually
RI MANIFEST: Manifest information Hazardous waste manifest information	
Date of Government Version: 12/31/2013 Date Data Arrived at EDR: 07/15/2014 Date Made Active in Reports: 08/13/2014 Number of Days to Update: 29	Source: Department of Environmental Management Telephone: 401-222-2797 Last EDR Contact: 02/23/2015 Next Scheduled EDR Contact: 06/08/2015 Data Release Frequency: Annually
WI MANIFEST: Manifest Information Hazardous waste manifest information.	
Date of Government Version: 12/31/2013 Date Data Arrived at EDR: 06/20/2014 Date Made Active in Reports: 08/07/2014 Number of Days to Update: 48	Source: Department of Natural Resources Telephone: N/A Last EDR Contact: 03/13/2015 Next Scheduled EDR Contact: 06/29/2015 Data Release Frequency: Annually

Oil/Gas Pipelines: This data was obtained by EDR from the USGS in 1994. It is referred to by USGS as GeoData Digital Line Graphs from 1:100,000-Scale Maps. It was extracted from the transportation category including some oil, but primarily gas pipelines.

Sensitive Receptors: There are individuals deemed sensitive receptors due to their fragile immune systems and special sensitivity to environmental discharges. These sensitive receptors typically include the elderly, the sick, and children. While the location of all sensitive receptors cannot be determined, EDR indicates those buildings and facilities - schools, daycares, hospitals, medical centers, and nursing homes - where individuals who are sensitive receptors are likely to be located.

AHA Hospitals:

Source: American Hospital Association, Inc.

Telephone: 312-280-5991

The database includes a listing of hospitals based on the American Hospital Association's annual survey of hospitals.

Medical Centers: Provider of Services Listing Source: Centers for Medicare & Medicaid Services Telephone: 410-786-3000 A listing of hospitals with Medicare provider number, produced by Centers of Medicare & Medicaid Services, a federal agency within the U.S. Department of Health and Human Services. Nursing Homes Source: National Institutes of Health Telephone: 301-594-6248 Information on Medicare and Medicaid certified nursing homes in the United States. **Public Schools** Source: National Center for Education Statistics Telephone: 202-502-7300 The National Center for Education Statistics' primary database on elementary and secondary public education in the United States. It is a comprehensive, annual, national statistical database of all public elementary and secondary schools and school districts, which contains data that are comparable across all states. **Private Schools** Source: National Center for Education Statistics Telephone: 202-502-7300 The National Center for Education Statistics' primary database on private school locations in the United States. Daycare Centers: Day Care Center List Source: Office of Social Services Telephone: 304-558-7980

Flood Zone Data: This data, available in select counties across the country, was obtained by EDR in 2003 & 2011 from the Federal Emergency Management Agency (FEMA). Data depicts 100-year and 500-year flood zones as defined by FEMA.

NWI: National Wetlands Inventory. This data, available in select counties across the country, was obtained by EDR in 2002, 2005 and 2010 from the U.S. Fish and Wildlife Service.

Scanned Digital USGS 7.5' Topographic Map (DRG)

Source: United States Geologic Survey

A digital raster graphic (DRG) is a scanned image of a U.S. Geological Survey topographic map. The map images are made by scanning published paper maps on high-resolution scanners. The raster image is georeferenced and fit to the Universal Transverse Mercator (UTM) projection.

### STREET AND ADDRESS INFORMATION

© 2010 Tele Atlas North America, Inc. All rights reserved. This material is proprietary and the subject of copyright protection and other intellectual property rights owned by or licensed to Tele Atlas North America, Inc. The use of this material is subject to the terms of a license agreement. You will be held liable for any unauthorized copying or disclosure of this material.

## **GEOCHECK ®- PHYSICAL SETTING SOURCE ADDENDUM**

### TARGET PROPERTY ADDRESS

WVDOT JEFFERSON ROAD STUDY WVDOT JEFFERSON ROAD STUDY CHARLESTON, WV 25303

### TARGET PROPERTY COORDINATES

Latitude (North):	38.3496 - 38° 20' 58.56''
Longitude (West):	81.7109 - 81° 42' 39.24''
Universal Tranverse Mercator:	Zone 17
UTM X (Meters):	437880.4
UTM Y (Meters):	4244637.5
Elevation:	674 ft. above sea level

### USGS TOPOGRAPHIC MAP

Target Property Map:	38081-C6 CHARLESTON WEST, WV
Most Recent Revision:	1996

EDR's GeoCheck Physical Setting Source Addendum is provided to assist the environmental professional in forming an opinion about the impact of potential contaminant migration.

Assessment of the impact of contaminant migration generally has two principal investigative components:

- 1. Groundwater flow direction, and
- 2. Groundwater flow velocity.

Groundwater flow direction may be impacted by surface topography, hydrology, hydrogeology, characteristics of the soil, and nearby wells. Groundwater flow velocity is generally impacted by the nature of the geologic strata.

### **GROUNDWATER FLOW DIRECTION INFORMATION**

Groundwater flow direction for a particular site is best determined by a qualified environmental professional using site-specific well data. If such data is not reasonably ascertainable, it may be necessary to rely on other sources of information, such as surface topographic information, hydrologic information, hydrogeologic data collected on nearby properties, and regional groundwater flow information (from deep aquifers).

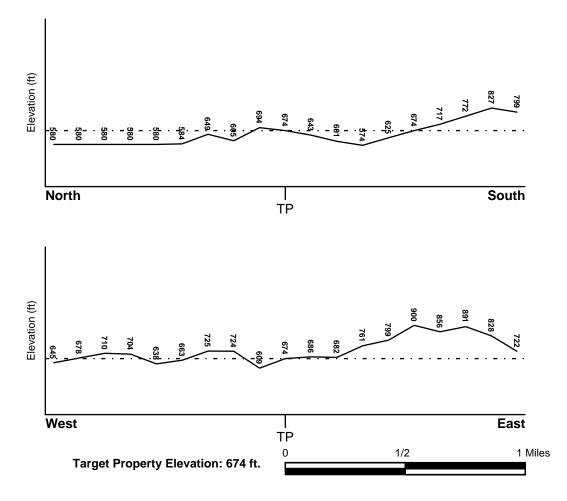
### **TOPOGRAPHIC INFORMATION**

Surface topography may be indicative of the direction of surficial groundwater flow. This information can be used to assist the environmental professional in forming an opinion about the impact of nearby contaminated properties or, should contamination exist on the target property, what downgradient sites might be impacted.

### TARGET PROPERTY TOPOGRAPHY

General Topographic Gradient: General SE

### SURROUNDING TOPOGRAPHY: ELEVATION PROFILES



Source: Topography has been determined from the USGS 7.5' Digital Elevation Model and should be evaluated on a relative (not an absolute) basis. Relative elevation information between sites of close proximity should be field verified.

### HYDROLOGIC INFORMATION

Surface water can act as a hydrologic barrier to groundwater flow. Such hydrologic information can be used to assist the environmental professional in forming an opinion about the impact of nearby contaminated properties or, should contamination exist on the target property, what downgradient sites might be impacted.

Refer to the Physical Setting Source Map following this summary for hydrologic information (major waterways and bodies of water).

#### FEMA FLOOD ZONE

Ν

Target Property County KANAWHA, WV	FEMA Flood <u>Electronic Data</u> YES - refer to the Overview Map and Detail Map
Flood Plain Panel at Target Property:	54039C - FEMA DFIRM Flood data
Additional Panels in search area:	Not Reported
NATIONAL WETLAND INVENTORY	NWI Electronic
NWI Quad at Target Property CHARLESTON WEST	Data Coverage YES - refer to the Overview Map and Detail Map

### HYDROGEOLOGIC INFORMATION

Hydrogeologic information obtained by installation of wells on a specific site can often be an indicator of groundwater flow direction in the immediate area. Such hydrogeologic information can be used to assist the environmental professional in forming an opinion about the impact of nearby contaminated properties or, should contamination exist on the target property, what downgradient sites might be impacted.

### **AQUIFLOW**®

Search Radius: 1.000 Mile.

EDR has developed the AQUIFLOW Information System to provide data on the general direction of groundwater flow at specific points. EDR has reviewed reports submitted by environmental professionals to regulatory authorities at select sites and has extracted the date of the report, groundwater flow direction as determined hydrogeologically, and the depth to water table.

MAP ID Not Reported LOCATION FROM TP GENERAL DIRECTION GROUNDWATER FLOW

### **GROUNDWATER FLOW VELOCITY INFORMATION**

Groundwater flow velocity information for a particular site is best determined by a qualified environmental professional using site specific geologic and soil strata data. If such data are not reasonably ascertainable, it may be necessary to rely on other sources of information, including geologic age identification, rock stratigraphic unit and soil characteristics data collected on nearby properties and regional soil information. In general, contaminant plumes move more quickly through sandy-gravelly types of soils than silty-clayey types of soils.

### **GEOLOGIC INFORMATION IN GENERAL AREA OF TARGET PROPERTY**

Geologic information can be used by the environmental professional in forming an opinion about the relative speed at which contaminant migration may be occurring.

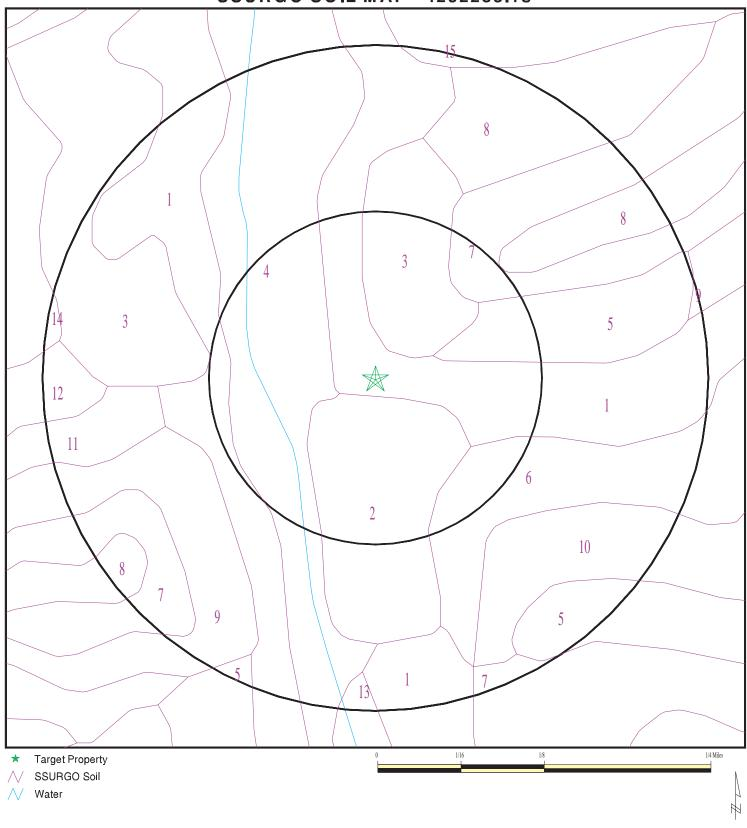
### **ROCK STRATIGRAPHIC UNIT**

### **GEOLOGIC AGE IDENTIFICATION**

Era:	Paleozoic	Category:	Stratifed Sequence
System:	Pennsylvanian		
Series:	Missourian Series		
Code:	PP3 (decoded above as Era, System of	& Series)	

Geologic Age and Rock Stratigraphic Unit Source: P.G. Schruben, R.E. Arndt and W.J. Bawiec, Geology of the Conterminous U.S. at 1:2,500,000 Scale - a digital representation of the 1974 P.B. King and H.M. Beikman Map, USGS Digital Data Series DDS - 11 (1994).

SSURGO SOIL MAP - 4252288.1s



SITE NAME: ADDBESS:	WVDOT Jefferson Road Study WVDOT Jefferson Road Study
ADDRESS.	Charleston WV 25303
LAT/LONG:	38.3496 / 81.7109
LAT/LONG:	

### DOMINANT SOIL COMPOSITION IN GENERAL AREA OF TARGET PROPERTY

The U.S. Department of Agriculture's (USDA) Soil Conservation Service (SCS) leads the National Cooperative Soil Survey (NCSS) and is responsible for collecting, storing, maintaining and distributing soil survey information for privately owned lands in the United States. A soil map in a soil survey is a representation of soil patterns in a landscape. The following information is based on Soil Conservation Service SSURGO data.

Soil Map ID: 1	
Soil Component Name:	Clymer
Soil Surface Texture:	channery loam
Hydrologic Group:	Class B - Moderate infiltration rates. Deep and moderately deep, moderately well and well drained soils with moderately coarse textures.
Soil Drainage Class:	Well drained
Hydric Status: Not hydric	
Corrosion Potential - Uncoated Steel:	Low
Depth to Bedrock Min:	> 76 inches
Depth to Watertable Min:	> 0 inches

	Soil Layer Information						
	Boundary		Boundary Classifica		fication	Saturated hydraulic conductivity micro m/sec	
Layer Upper Lower		Soil Texture Class	AASHTO Group	Unified Soil			
1	0 inches	11 inches	channery loam	Not reported	Not reported	Max: 14 Min: 4	Max: 5.5 Min: 3.6
2	11 inches	37 inches	channery clay loam	Not reported	Not reported	Max: 14 Min: 4	Max: 5.5 Min: 3.6
3	37 inches	51 inches	very channery loam	Not reported	Not reported	Max: 14 Min: 4	Max: 5.5 Min: 3.6
4	51 inches	55 inches	weathered bedrock	Not reported	Not reported	Max: 4 Min: 1.4	Max: Min:

Soil Map ID: 2	
Soil Component Name:	Quarries
Soil Surface Texture:	channery loam
Hydrologic Group:	Class B - Moderate infiltration rates. Deep and moderately deep, moderately well and well drained soils with moderately coarse textures.

Soil Drainage Class:

Hydric Status: Unknown	
Corrosion Potential - Uncoated Steel:	Not Reported
Depth to Bedrock Min:	> 0 inches
Depth to Watertable Min:	> 0 inches
No Layer Information available.	

Soil Map ID: 3	
Soil Component Name:	Monongahela
Soil Surface Texture:	silt loam
Hydrologic Group:	Class C - Slow infiltration rates. Soils with layers impeding downward movement of water, or soils with moderately fine or fine textures.
Soil Drainage Class:	Moderately well drained
Hydric Status: Not hydric	
Corrosion Potential - Uncoated Steel:	High
Depth to Bedrock Min:	> 0 inches
Depth to Watertable Min:	> 50 inches

	Soil Layer Information								
	Bou	Indary		Classi	fication	Saturated hydraulic			
Layer	Upper	Lower	Soil Texture Class	AASHTO Group	Unified Soil	conductivity micro m/sec	Soil Reaction (pH)		
1	0 inches	9 inches	silt loam	Not reported	FINE-GRAINED SOILS, Silts and Clays (liquid limit less than 50%), silt.	Max: 14 Min: 4	Max: 5.5 Min: 4.5		
2	9 inches	25 inches	silt loam	Not reported	Not reported	Max: 14 Min: 4	Max: 5.5 Min: 4.5		
3	25 inches	59 inches	silt loam	Not reported	Not reported	Max: 4 Min: 0.42	Max: 5.5 Min: 4.5		
4	59 inches	63 inches	silt loam	Not reported	Not reported	Max: 4 Min: 1.4	Max: 5.5 Min: 4.5		

### Soil Map ID: 4

Soil Component Name:	Laidig
Soil Surface Texture:	channery sandy loam
Hydrologic Group:	Class C - Slow infiltration rates. Soils with layers impeding downward movement of water, or soils with moderately fine or fine textures.
Soil Drainage Class:	Well drained
Hydric Status: Not hydric	
Corrosion Potential - Uncoated Steel:	Moderate
Depth to Bedrock Min:	> 0 inches
Depth to Watertable Min:	> 63 inches

	Soil Layer Information							
	Boundary			Classi	ication	Saturated hydraulic		
Layer	Upper	Lower	Soil Texture Class	AASHTO Group	Unified Soil	conductivity micro m/sec		
1	0 inches	9 inches	channery sandy Ioam	Not reported	FINE-GRAINED SOILS, Silts and Clays (liquid limit less than 50%), silt.	Max: 42 Min: 4	Max: 5.5 Min: 3.6	
2	9 inches	44 inches	channery loam	Not reported	Not reported	Max: 42 Min: 4	Max: 5.5 Min: 3.6	
3	44 inches	81 inches	very channery loam	Not reported	Not reported	Max: 4 Min: 0.42	Max: 5.5 Min: 3.6	

### Soil Map ID: 5

Soil Component Name:	Gilpin
Soil Surface Texture:	silt loam
Hydrologic Group:	Class D - Very slow infiltration rates. Soils are clayey, have a high water table, or are shallow to an impervious layer.
Soil Drainage Class:	Well drained
Hydric Status: Not hydric	
Corrosion Potential - Uncoated Steel:	Low
Depth to Bedrock Min:	> 0 inches
Depth to Watertable Min:	> 0 inches

	Soil Layer Information						
Bound		Boundary		Classification		Saturated hydraulic	
Layer	Upper	Lower	Soil Texture Class	AASHTO Group	Unified Soil	conductivity micro m/sec	Soil Reaction (pH)
1	0 inches	11 inches	silt loam	Not reported	Not reported	Max: 14 Min: 4	Max: 5.5 Min: 3.6
2	11 inches	29 inches	channery silty clay loam	Not reported	Not reported	Max: 14 Min: 4	Max: 5.5 Min: 3.6
3	29 inches	35 inches	very channery silt loam	Not reported	Not reported	Max: 14 Min: 4	Max: 5.5 Min: 3.6
4	35 inches	38 inches	unweathered bedrock	Not reported	Not reported	Max: 4 Min: 1.4	Max: Min:

Soil Map ID: 6	
Soil Component Name:	Gilpin
Soil Surface Texture:	silt loam
Hydrologic Group:	Class C - Slow infiltration rates. Soils with layers impeding downward movement of water, or soils with moderately fine or fine textures.
Soil Drainage Class:	Well drained
Hydric Status: Not hydric	
Corrosion Potential - Uncoated Steel:	Low
Depth to Bedrock Min:	> 0 inches
Depth to Watertable Min:	> 0 inches

	Soil Layer Information						
	Boundary			Classification		Saturated hydraulic	
Layer	Upper	Lower	Soil Texture Class	AASHTO Group	Unified Soil	conductivity micro m/sec	Soil Reaction (pH)
1	0 inches	11 inches	silt loam	Not reported	Not reported	Max: 14 Min: 4	Max: 5.5 Min: 3.6
2	11 inches	29 inches	channery silty clay loam	Not reported	Not reported	Max: 14 Min: 4	Max: 5.5 Min: 3.6
3	29 inches	35 inches	very channery silt loam	Not reported	Not reported	Max: 14 Min: 4	Max: 5.5 Min: 3.6
4	35 inches	38 inches	unweathered bedrock	Not reported	Not reported	Max: 4 Min: 1.4	Max: Min:

## Soil Map ID: 7

Soil Component Name:	Gilpin
Soil Surface Texture:	silt loam
Hydrologic Group:	Class C - Slow infiltration rates. Soils with layers impeding downward movement of water, or soils with moderately fine or fine textures.
Soil Drainage Class:	Well drained
Hydric Status: Not hydric	
Corrosion Potential - Uncoated Steel:	Low
Depth to Bedrock Min:	> 0 inches
Depth to Watertable Min:	> 0 inches

	Soil Layer Information						
	Boundary			Classification		Saturated hydraulic	
Layer	Upper	Lower	Soil Texture Class	AASHTO Group	Unified Soil	conductivity micro m/sec	Soil Reaction (pH)
1	0 inches	11 inches	silt loam	Not reported	Not reported	Max: 14 Min: 4	Max: 5.5 Min: 3.6
2	11 inches	29 inches	channery silty clay loam	Not reported	Not reported	Max: 14 Min: 4	Max: 5.5 Min: 3.6
3	29 inches	35 inches	very channery silt loam	Not reported	Not reported	Max: 14 Min: 4	Max: 5.5 Min: 3.6
4	35 inches	38 inches	unweathered bedrock	Not reported	Not reported	Max: 4 Min: 1.4	Max: Min:

Soil Component Name:	Gilpin
Soil Surface Texture:	silt loam
Hydrologic Group:	Class D - Very slow infiltration rates. Soils are clayey, have a high water table, or are shallow to an impervious layer.
Soil Drainage Class:	Well drained
Hydric Status: Not hydric	
Corrosion Potential - Uncoated Steel:	Low
Depth to Bedrock Min:	> 0 inches
Depth to Watertable Min:	> 0 inches

	Soil Layer Information						
Bound		Boundary		Classification		Saturated hydraulic	
Layer	Upper	Lower	Soil Texture Class	AASHTO Group	Unified Soil	conductivity micro m/sec	Soil Reaction (pH)
1	0 inches	11 inches	silt loam	Not reported	Not reported	Max: 14 Min: 4	Max: 5.5 Min: 3.6
2	11 inches	29 inches	channery silty clay loam	Not reported	Not reported	Max: 14 Min: 4	Max: 5.5 Min: 3.6
3	29 inches	35 inches	very channery silt loam	Not reported	Not reported	Max: 14 Min: 4	Max: 5.5 Min: 3.6
4	35 inches	38 inches	unweathered bedrock	Not reported	Not reported	Max: 4 Min: 1.4	Max: Min:

Soil Map ID: 9	
Soil Component Name:	Gilpin
Soil Surface Texture:	silt loam
Hydrologic Group:	Class C - Slow infiltration rates. Soils with layers impeding downward movement of water, or soils with moderately fine or fine textures.
Soil Drainage Class:	Well drained
Hydric Status: Not hydric	
Corrosion Potential - Uncoated Steel:	Low
Depth to Bedrock Min:	> 0 inches
Depth to Watertable Min:	> 0 inches

	Soil Layer Information						
	Boundary			Classification		Saturated hydraulic	
Layer	Upper	Lower	Soil Texture Class	AASHTO Group	Unified Soil	conductivity micro m/sec	Soil Reaction (pH)
1	0 inches	11 inches	silt loam	Not reported	Not reported	Max: 14 Min: 4	Max: 5.5 Min: 3.6
2	11 inches	29 inches	channery silty clay loam	Not reported	Not reported	Max: 14 Min: 4	Max: 5.5 Min: 3.6
3	29 inches	35 inches	very channery silt loam	Not reported	Not reported	Max: 14 Min: 4	Max: 5.5 Min: 3.6
4	35 inches	38 inches	unweathered bedrock	Not reported	Not reported	Max: 4 Min: 1.4	Max: Min:

Soil Map ID: 10	
Soil Component Name:	Gilpin
Soil Surface Texture:	silt loam
Hydrologic Group:	Class C - Slow infiltration rates. Soils with layers impeding downward movement of water, or soils with moderately fine or fine textures.
Soil Drainage Class:	Well drained
Hydric Status: Not hydric	
Corrosion Potential - Uncoated Steel:	Low
Depth to Bedrock Min:	> 0 inches
Depth to Watertable Min:	> 0 inches

			Soil Layer	Information			
	Bou	Indary		Classi	fication	Saturated hydraulic	
Layer	Upper	Lower	Soil Texture Class	AASHTO Group	Unified Soil	conductivity micro m/sec	Soil Reaction (pH)
1	0 inches	11 inches	silt loam	Not reported	Not reported	Max: 14 Min: 4	Max: 5.5 Min: 3.6
2	11 inches	29 inches	channery silty clay loam	Not reported	Not reported	Max: 14 Min: 4	Max: 5.5 Min: 3.6
3	29 inches	35 inches	very channery silt loam	Not reported	Not reported	Max: 14 Min: 4	Max: 5.5 Min: 3.6
4	35 inches	38 inches	unweathered bedrock	Not reported	Not reported	Max: 4 Min: 1.4	Max: Min:

Soil Map ID: 11	
Soil Component Name:	Gilpin
Soil Surface Texture:	silt loam
Hydrologic Group:	Class C - Slow infiltration rates. Soils with layers impeding downward movement of water, or soils with moderately fine or fine textures.
Soil Drainage Class:	Well drained
Hydric Status: Not hydric	
Corrosion Potential - Uncoated Steel:	Low
Depth to Bedrock Min:	> 0 inches
Depth to Watertable Min:	> 0 inches

Soil Layer Information							
	Boundary		Classi	Classification			
Layer	Upper	Lower	Soil Texture Class	AASHTO Group	Unified Soil	hydraulic conductivity micro m/sec	Soil Reaction (pH)
1	0 inches	11 inches	silt loam	Not reported	Not reported	Max: 14 Min: 4	Max: 5.5 Min: 3.6
2	11 inches	29 inches	channery silty clay loam	Not reported	Not reported	Max: 14 Min: 4	Max: 5.5 Min: 3.6
3	29 inches	35 inches	very channery silt loam	Not reported	Not reported	Max: 14 Min: 4	Max: 5.5 Min: 3.6
4	35 inches	38 inches	unweathered bedrock	Not reported	Not reported	Max: 4 Min: 1.4	Max: Min:

	Soil Map ID: 12
	Soil Component Name:
	Soil Surface Texture:
ils with layers impeding downward noderately fine or fine textures.	Hydrologic Group:
	Soil Drainage Class:
	Hydric Status: Not hydric
	Corrosion Potential - Uncoated Steel:
	Depth to Bedrock Min:
	Depth to Watertable Min:
	Soil Surface Texture: Hydrologic Group: Soil Drainage Class: Hydric Status: Not hydric Corrosion Potential - Uncoated Steel: Depth to Bedrock Min:

	Soil Layer Information						
	Bou	Indary		Classi	fication	Saturated hydraulic	
Layer	Upper	Lower	Soil Texture Class	AASHTO Group	Unified Soil	conductivity micro m/sec	Soil Reaction (pH)
1	0 inches	12 inches	silt loam	Not reported	Not reported	Max: 14 Min: 0.42	Max: 7.3 Min: 5.1
2	12 inches	48 inches	silty clay	Not reported	Not reported	Max: 1.4 Min: 0.42	Max: 7.3 Min: 4.5
3	48 inches	63 inches	silty clay	Not reported	Not reported	Max: 1.4 Min: 0.42	Max: 7.8 Min: 5.6

Soil Map ID: 13	
Soil Component Name:	Udifluvents
Soil Surface Texture:	silt loam
Hydrologic Group:	Class C - Slow infiltration rates. Soils with layers impeding downward movement of water, or soils with moderately fine or fine textures.
Soil Drainage Class: Hydric Status: Unknown	
Corrosion Potential - Uncoated Steel:	Not Reported
Depth to Bedrock Min:	> 0 inches
Depth to Watertable Min:	> 0 inches
No Layer Information available.	

Soil Map ID: 14	
Soil Component Name:	Vincent
Soil Surface Texture:	silt loam
Hydrologic Group:	Class C - Slow infiltration rates. Soils with layers impeding downward movement of water, or soils with moderately fine or fine textures.
Soil Drainage Class:	Moderately well drained
Hydric Status: Not hydric	
Corrosion Potential - Uncoated Steel:	High
Depth to Bedrock Min:	> 0 inches
Depth to Watertable Min:	> 85 inches

			Soil Layer	Information			
	Bou	ndary		Classif	ication	Saturated hydraulic	
Layer	Upper	Lower	Soil Texture Class	AASHTO Group	Unified Soil	conductivity micro m/sec	Soil Reaction (pH)
1	0 inches	12 inches	silt loam	Not reported	Not reported	Max: 14 Min: 0.42	Max: 7.3 Min: 5.1

			Soil Layer	Information			
	Bou	ndary		Classi	fication	Saturated hydraulic	
Layer	Upper	Lower	Soil Texture Class	AASHTO Group	Unified Soil	· · · · · ·	
2	12 inches	48 inches	silty clay	Not reported	Not reported	Max: 1.4 Min: 0.42	Max: 7.3 Min: 4.5
3	48 inches	63 inches	silty clay	Not reported	Not reported	Max: 1.4 Min: 0.42	Max: 7.8 Min: 5.6

Soil Map ID: 15	
Soil Component Name:	Udorthents, smoothed
Soil Surface Texture:	silt loam
Hydrologic Group:	Class C - Slow infiltration rates. Soils with layers impeding downward movement of water, or soils with moderately fine or fine textures.
Soil Drainage Class: Hydric Status: Unknown	
Corrosion Potential - Uncoated Steel:	Not Reported
Depth to Bedrock Min:	> 0 inches
Depth to Watertable Min:	> 0 inches
No Layer Information available.	

### LOCAL / REGIONAL WATER AGENCY RECORDS

EDR Local/Regional Water Agency records provide water well information to assist the environmental professional in assessing sources that may impact ground water flow direction, and in forming an opinion about the impact of contaminant migration on nearby drinking water wells.

### WELL SEARCH DISTANCE INFORMATION

DATABASE	SEARCH DISTANCE (miles)
Federal USGS	1.000
Federal FRDS PWS	Nearest PWS within 1 mile
State Database	1.000

### FEDERAL USGS WELL INFORMATION

MAP ID	WELL ID	LOCATION FROM TP
1	USGS40001296702	1/2 - 1 Mile WSW
2	USGS40001296820	1/2 - 1 Mile North
3	USGS40001296858	1/2 - 1 Mile North

### FEDERAL FRDS PUBLIC WATER SUPPLY SYSTEM INFORMATION

		LOCATION
MAP ID	WELL ID	FROM TP

No PWS System Found

Note: PWS System location is not always the same as well location.

### STATE DATABASE WELL INFORMATION

		LOCATION
MAP ID	WELL ID	FROM TP
No Wells Found		

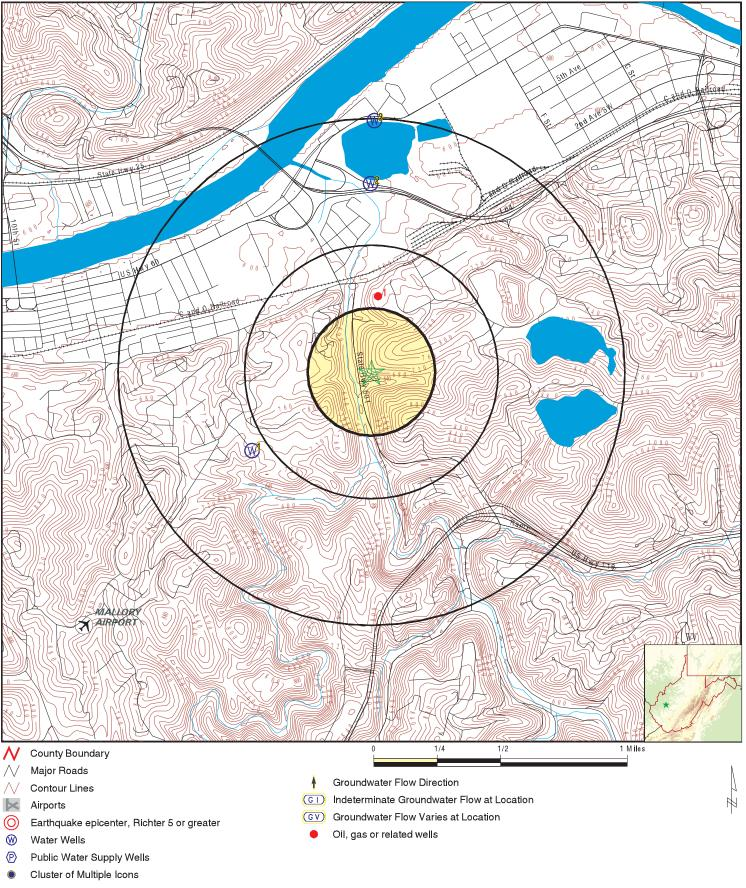
## OTHER STATE DATABASE INFORMATION

### STATE OIL/GAS WELL INFORMATION

MAP ID	
1	

WELL ID WVOG80000017592 LOCATION FROM TP 1/4 - 1/2 Mile North

## **PHYSICAL SETTING SOURCE MAP - 4252288.1s**



ADDRESS: WVDOT Jefferson Road Study Charleston WV 25303	
LAT/LONG: 38.3496 / 81.7109	

## **GEOCHECK®- PHYSICAL SETTING SOURCE MAP FINDINGS**

Distance Elevation			Database	EDR ID Number
1 WSW 1/2 - 1 Mile Higher			FED USGS	USGS40001296702
Org. Identifier:	USGS-WV			
Formal name:	USGS West Virginia Water Scie	ence Center		
Monloc Identifier:	USGS-382042081431101			
Monloc name:	Kan-0254			
Monloc type:	Well			
Monloc desc:	Original station name was 40-9	-31 C H PRICE		
Huc code:	05050008	Drainagearea value:	Not Reported	
Drainagearea Units:	Not Reported	Contrib drainagearea:	Not Reported	
Contrib drainagearea units:	Not Reported	Latitude:	38.3450959	
Longitude:	-81.71957	Sourcemap scale:	Not Reported	
Horiz Acc measure:	1	Horiz Acc measure units:	seconds	
Horiz Collection method:	Interpolated from map			
Horiz coord refsys:	NAD83	Vert measure val:	725.00	
Vert measure units:	feet	Vertacc measure val:	20	
Vert accmeasure units:	feet			
Vertcollection method:	Interpolated from topographic m			
Vert coord refsys:	NGVD29	Countrycode:	US	
Aquifername:	Pennsylvanian aquifers			
Formation type:	Conemaugh Formation			
Aquifer type:	Not Reported			
Construction date:	19370101	Welldepth:	85	
Welldepth units:	ft	Wellholedepth:	Not Reported	
Wellholedepth units:	Not Reported			
Ground-water levels, Numb	er of Measurements: 0		FED USGS	USGS40001296820
1/2 - 1 Mile Lower				000040001200020
Org. Identifier:	USGS-WV			
	USGS West Virginia Water Scie	ence Center		
Formal name:				
Formal name: Monloc Identifier:	USGS-382137081424001			
Monloc Identifier:	USGS-382137081424001			
Monloc Identifier: Monloc name:	USGS-382137081424001 Kan-0867			
Monloc Identifier: Monloc name: Monloc type:	USGS-382137081424001 Kan-0867 Well		Not Reported	
Monloc Identifier: Monloc name: Monloc type: Monloc desc:	USGS-382137081424001 Kan-0867 Well Orig staname was MS015 FMC	CORPORATION NO. 7	Not Reported Not Reported	
Monloc Identifier: Monloc name: Monloc type: Monloc desc: Huc code:	USGS-382137081424001 Kan-0867 Well Orig staname was MS015 FMC 05050008 Not Reported	CORPORATION NO. 7 Drainagearea value:	•	
Monloc Identifier: Monloc name: Monloc type: Monloc desc: Huc code: Drainagearea Units:	USGS-382137081424001 Kan-0867 Well Orig staname was MS015 FMC 05050008 Not Reported	CORPORATION NO. 7 Drainagearea value: Contrib drainagearea:	Not Reported	
Monloc Identifier: Monloc name: Monloc type: Monloc desc: Huc code: Drainagearea Units: Contrib drainagearea units:	USGS-382137081424001 Kan-0867 Well Orig staname was MS015 FMC 05050008 Not Reported Not Reported	CORPORATION NO. 7 Drainagearea value: Contrib drainagearea: Latitude:	Not Reported 38.3603735	
Monloc Identifier: Monloc name: Monloc type: Monloc desc: Huc code: Drainagearea Units: Contrib drainagearea units: Longitude: Horiz Acc measure: Horiz Collection method:	USGS-382137081424001 Kan-0867 Well Orig staname was MS015 FMC 05050008 Not Reported Not Reported -81.710959	CORPORATION NO. 7 Drainagearea value: Contrib drainagearea: Latitude: Sourcemap scale: Horiz Acc measure units:	Not Reported 38.3603735 24000	
Monloc Identifier: Monloc name: Monloc type: Monloc desc: Huc code: Drainagearea Units: Contrib drainagearea units: Longitude: Horiz Acc measure: Horiz Collection method: Horiz coord refsys:	USGS-382137081424001 Kan-0867 Well Orig staname was MS015 FMC 05050008 Not Reported Not Reported -81.710959 5 Interpolated from map NAD83	CORPORATION NO. 7 Drainagearea value: Contrib drainagearea: Latitude: Sourcemap scale: Horiz Acc measure units: Vert measure val:	Not Reported 38.3603735 24000 seconds 580.00	
Monloc Identifier: Monloc name: Monloc type: Monloc desc: Huc code: Drainagearea Units: Contrib drainagearea units: Longitude: Horiz Acc measure: Horiz Collection method: Horiz coord refsys: Vert measure units:	USGS-382137081424001 Kan-0867 Well Orig staname was MS015 FMC 05050008 Not Reported Not Reported -81.710959 5 Interpolated from map NAD83 feet	CORPORATION NO. 7 Drainagearea value: Contrib drainagearea: Latitude: Sourcemap scale: Horiz Acc measure units:	Not Reported 38.3603735 24000 seconds	
Monloc Identifier: Monloc name: Monloc type: Monloc desc: Huc code: Drainagearea Units: Contrib drainagearea units: Longitude: Horiz Acc measure: Horiz Collection method: Horiz coord refsys: Vert measure units: Vert accmeasure units:	USGS-382137081424001 Kan-0867 Well Orig staname was MS015 FMC 05050008 Not Reported Not Reported -81.710959 5 Interpolated from map NAD83 feet feet	CORPORATION NO. 7 Drainagearea value: Contrib drainagearea: Latitude: Sourcemap scale: Horiz Acc measure units: Vert measure val: Vertacc measure val:	Not Reported 38.3603735 24000 seconds 580.00	
Monloc Identifier: Monloc name: Monloc type: Monloc desc: Huc code: Drainagearea Units: Contrib drainagearea units: Longitude: Horiz Acc measure: Horiz Collection method: Horiz coord refsys: Vert measure units: Vert accmeasure units: Vert accmeasure units:	USGS-382137081424001 Kan-0867 Well Orig staname was MS015 FMC 05050008 Not Reported Not Reported -81.710959 5 Interpolated from map NAD83 feet feet Interpolated from topographic m	CORPORATION NO. 7 Drainagearea value: Contrib drainagearea: Latitude: Sourcemap scale: Horiz Acc measure units: Vert measure val: Vertacc measure val:	Not Reported 38.3603735 24000 seconds 580.00 10	
Monloc Identifier: Monloc name: Monloc type: Monloc desc: Huc code: Drainagearea Units: Contrib drainagearea units: Longitude: Horiz Acc measure: Horiz Collection method: Horiz coord refsys: Vert measure units: Vert accmeasure units: Vert accmeasure units: Vert coord refsys:	USGS-382137081424001 Kan-0867 Well Orig staname was MS015 FMC 05050008 Not Reported Not Reported -81.710959 5 Interpolated from map NAD83 feet feet Interpolated from topographic m NGVD29	CORPORATION NO. 7 Drainagearea value: Contrib drainagearea: Latitude: Sourcemap scale: Horiz Acc measure units: Vert measure val: Vertacc measure val:	Not Reported 38.3603735 24000 seconds 580.00	
Monloc Identifier: Monloc name: Monloc type: Monloc desc: Huc code: Drainagearea Units: Contrib drainagearea units: Longitude: Horiz Acc measure: Horiz Collection method: Horiz coord refsys: Vert measure units: Vert accmeasure units: Vert accmeasure units:	USGS-382137081424001 Kan-0867 Well Orig staname was MS015 FMC 05050008 Not Reported Not Reported -81.710959 5 Interpolated from map NAD83 feet feet Interpolated from topographic m	CORPORATION NO. 7 Drainagearea value: Contrib drainagearea: Latitude: Sourcemap scale: Horiz Acc measure units: Vert measure val: Vertacc measure val:	Not Reported 38.3603735 24000 seconds 580.00 10	

## **GEOCHECK®- PHYSICAL SETTING SOURCE MAP FINDINGS**

Aquifer type: Construction		Not Reported 19790523	Welldepth:	38.5	
Welldepth un		ft	Wellholedepth:	38.5	
Wellholedepth units:		ft			
Ground-wate	r levels, Numb	er of Measurements: 1			
Date	Feet below Surface	Feet to Sealevel			
1979-07-12	25.90				
orth '2 - 1 Mile ower				FED USGS	USGS40001296858
Org. Identifie	r:	USGS-WV			
Formal name		USGS West Virginia Wa	ter Science Center		
Monloc Ident		USGS-38215008142390			
		Kan-0868			
Monloc type: Well					
Monloc desc:		Orig staname was MS016 FMC CORPORATION NO. 8			
Huc code:		05050008	Drainagearea value:	Not Reported	
Drainagearea	l Inite:	Not Reported	Contrib drainagearea:	Not Reported	
0		Not Reported	Latitude:	38.3639845	
Longitude:	agearea units.	-81.7106813	Sourcemap scale:	24000	
Horiz Acc me	acuro.	5	Horiz Acc measure units:	seconds	
Horiz Collecti		Interpolated from map	TIONZ ACCINEASURE UNITS.	3000103	
Horiz coord r		NAD83	Vert measure val:	580.00	
Vert measure	-	feet	Vertacc measure val:	10	
Vert accmeas		feet	vendeo medodro vel.		
Vertcollection		Interpolated from topogra	aphic map		
Vert coord re		NGVD29	Countrycode:	US	
Aquifername		Alluvial aguifers	country occo.		
Formation typ		Holocene Alluvium			
Aquifer type:		Not Reported			
Construction	date:	19790523	Welldepth:	29	
Welldepth un		ft	Wellholedepth:	29	
Wellholedepth units: ft vellholedepth:					

Feet below Feet to

Date Surface Sealevel

1979-07-12 21.60

## **GEOCHECK®- PHYSICAL SETTING SOURCE MAP FINDINGS**

Map ID
Direction
Distance

Direction Distance			Database	EDR ID Number
1 North 1/4 - 1/2 Mile			OIL_GAS	WVOG80000017592
Well x: Well y: Geosource: Type: Depth: Farm name: Well numbr: Resp party: Api: County: Permit:	437927.9 4245324.3 ERIS-LL Not Available Not Available JONES A6 BASE PETROLEUM, INC. 039-00903 39 903	Status: Use: Rig type:	Plugged NA NA	
Recvd date: Permitid: Site id:	Unknown 3900903 WVOG80000017592	Issue date: Permit id:	19680912 Not Reported	

### AREA RADON INFORMATION

EPA Region 3 Statistical Summary Readings for Zip Code: 25303

Number of sites tested: 70.

Maximum Radon Level: 33.0 pCi/L. Minimum Radon Level: 0.1 pCi/L.

pCi/L	pCi/L	pCi/L	pCi/L	pCi/L	pCi/L
<4	4-10	10-20	20-50	50-100	>100
60 (85.71%)	7 (10.00%)	1 (1.43%)	2 (2.86%)	0 (0.00%)	0 (0.00%)

## PHYSICAL SETTING SOURCE RECORDS SEARCHED

#### **TOPOGRAPHIC INFORMATION**

USGS 7.5' Digital Elevation Model (DEM)

Source: United States Geologic Survey

EDR acquired the USGS 7.5' Digital Elevation Model in 2002 and updated it in 2006. The 7.5 minute DEM corresponds to the USGS 1:24,000- and 1:25,000-scale topographic quadrangle maps. The DEM provides elevation data with consistent elevation units and projection.

Scanned Digital USGS 7.5' Topographic Map (DRG)

Source: United States Geologic Survey

A digital raster graphic (DRG) is a scanned image of a U.S. Geological Survey topographic map. The map images are made by scanning published paper maps on high-resolution scanners. The raster image is georeferenced and fit to the Universal Transverse Mercator (UTM) projection.

#### HYDROLOGIC INFORMATION

Flood Zone Data: This data, available in select counties across the country, was obtained by EDR in 2003 & 2011 from the Federal Emergency Management Agency (FEMA). Data depicts 100-year and 500-year flood zones as defined by FEMA.

NWI: National Wetlands Inventory. This data, available in select counties across the country, was obtained by EDR in 2002, 2005 and 2010 from the U.S. Fish and Wildlife Service.

#### HYDROGEOLOGIC INFORMATION

AQUIFLOW<sup>R</sup> Information System

Source: EDR proprietary database of groundwater flow information

EDR has developed the AQUIFLOW Information System (AIS) to provide data on the general direction of groundwater flow at specific points. EDR has reviewed reports submitted to regulatory authorities at select sites and has extracted the date of the report, hydrogeologically determined groundwater flow direction and depth to water table information.

### **GEOLOGIC INFORMATION**

Geologic Age and Rock Stratigraphic Unit

Source: P.G. Schruben, R.E. Arndt and W.J. Bawiec, Geology of the Conterminous U.S. at 1:2,500,000 Scale - A digital representation of the 1974 P.B. King and H.M. Beikman Map, USGS Digital Data Series DDS - 11 (1994).

#### STATSGO: State Soil Geographic Database

Source: Department of Agriculture, Natural Resources Conservation Services

The U.S. Department of Agriculture's (USDA) Natural Resources Conservation Service (NRCS) leads the national Conservation Soil Survey (NCSS) and is responsible for collecting, storing, maintaining and distributing soil survey information for privately owned lands in the United States. A soil map in a soil survey is a representation of soil patterns in a landscape. Soil maps for STATSGO are compiled by generalizing more detailed (SSURGO) soil survey maps.

SSURGO: Soil Survey Geographic Database

Source: Department of Agriculture, Natural Resources Conservation Services (NRCS) Telephone: 800-672-5559

SSURGO is the most detailed level of mapping done by the Natural Resources Conservation Services, mapping scales generally range from 1:12,000 to 1:63,360. Field mapping methods using national standards are used to construct the soil maps in the Soil Survey Geographic (SSURGO) database. SSURGO digitizing duplicates the original soil survey maps. This level of mapping is designed for use by landowners, townships and county natural resource planning and management.

## PHYSICAL SETTING SOURCE RECORDS SEARCHED

#### LOCAL / REGIONAL WATER AGENCY RECORDS

FEDERAL WATER WELLS

PWS: Public Water Systems

Source: EPA/Office of Drinking Water

Telephone: 202-564-3750

Public Water System data from the Federal Reporting Data System. A PWS is any water system which provides water to at least 25 people for at least 60 days annually. PWSs provide water from wells, rivers and other sources.

PWS ENF: Public Water Systems Violation and Enforcement Data

Source: EPA/Office of Drinking Water

Telephone: 202-564-3750

Violation and Enforcement data for Public Water Systems from the Safe Drinking Water Information System (SDWIS) after August 1995. Prior to August 1995, the data came from the Federal Reporting Data System (FRDS).

USGS Water Wells: USGS National Water Inventory System (NWIS)

This database contains descriptive information on sites where the USGS collects or has collected data on surface water and/or groundwater. The groundwater data includes information on wells, springs, and other sources of groundwater.

#### **OTHER STATE DATABASE INFORMATION**

#### RADON

Area Radon Information

Source: USGS

Telephone: 703-356-4020

The National Radon Database has been developed by the U.S. Environmental Protection Agency (USEPA) and is a compilation of the EPA/State Residential Radon Survey and the National Residential Radon Survey.

The study covers the years 1986 - 1992. Where necessary data has been supplemented by information collected at private sources such as universities and research institutions.

EPA Radon Zones Source: EPA Telephone: 703-356-4020 Sections 307 & 309 of IRAA directed EPA to list and identify areas of U.S. with the potential for elevated indoor radon levels.

EPA Region 3 Statistical Summary Readings
 Source: Region 3 EPA
 Telephone: 215-814-2082
 Radon readings for Delaware, D.C., Maryland, Pennsylvania, Virginia and West Virginia.

### OTHER

Airport Landing Facilities: Private and public use landing facilities Source: Federal Aviation Administration, 800-457-6656

Epicenters: World earthquake epicenters, Richter 5 or greater Source: Department of Commerce, National Oceanic and Atmospheric Administration

Earthquake Fault Lines: The fault lines displayed on EDR's Topographic map are digitized quaternary faultlines, prepared in 1975 by the United State Geological Survey

## PHYSICAL SETTING SOURCE RECORDS SEARCHED

### STREET AND ADDRESS INFORMATION

© 2010 Tele Atlas North America, Inc. All rights reserved. This material is proprietary and the subject of copyright protection and other intellectual property rights owned by or licensed to Tele Atlas North America, Inc. The use of this material is subject to the terms of a license agreement. You will be held liable for any unauthorized copying or disclosure of this material.

## WVDOT Jefferson Road Study

WVDOT Jefferson Road Study Charleston, WV 25303

Inquiry Number: 3992231.5 July 02, 2014

# The EDR-City Directory Image Report



6 Armstrong Road Shelton, CT 06484 800.352.0050 www.edrnet.com

## **TABLE OF CONTENTS**

### **SECTION**

**Executive Summary** 

Findings

**City Directory Images** 

*Thank you for your business.* Please contact EDR at 1-800-352-0050 with any questions or comments.

### **Disclaimer - Copyright and Trademark Notice**

This Report contains certain information obtained from a variety of public and other sources reasonably available to Environmental Data Resources, Inc. It cannot be concluded from this Report that coverage information for the target and surrounding properties does not exist from other sources. NO WARRANTY EXPRESSED OR IMPLIED, IS MADE WHATSOEVER IN CONNECTION WITH THIS REPORT. ENVIRONMENTAL DATA RESOURCES, INC. SPECIFICALLY DISCLAIMS THE MAKING OF ANY SUCH WARRANTIES, INCLUDING WITHOUT LIMITATION, MERCHANTABILITY OR FITNESS FOR A PARTICULAR USE OR PURPOSE. ALL RISK IS ASSUMED BY THE USER. IN NO EVENT SHALL ENVIRONMENTAL DATA RESOURCES, INC. BE LIABLE TO ANYONE, WHETHER ARISING OUT OF ERRORS OR OMISSIONS, NEGLIGENCE, ACCIDENT OR ANY OTHER CAUSE, FOR ANY LOSS OR DAMAGE, INCLUDING. WITHOUT LIMITATION, SPECIAL, INCIDENTAL, CONSEQUENTIAL, OR EXEMPLARY DAMAGES. ANY LIABILITY ON THE PART OF ENVIRONMENTAL DATA RESOURCES, INC. IS STRICTLY LIMITED TO A REFUND OF THE AMOUNT PAID FOR THIS REPORT. Purchaser accepts this Report "AS IS". Any analyses, estimates, ratings, environmental risk levels or risk codes provided in this Report are provided for illustrative purposes only, and are not intended to provide, nor should they be interpreted as providing any facts regarding, or prediction orforecast of, any environmental risk for any property. Only a Phase I Environmental Site Assessment performed by an environmental professional can provide information regarding the environmental risk for any property. Additionally, the information provided in this Report is not to be construed as legal advice.

Copyright 2013 by Environmental Data Resources, Inc. All rights reserved. Reproduction in any media or format, in whole or in part, of any report or map of Environmental Data Resources, Inc. or its affiliates is prohibited without prior written permission.

EDR and its logos (including Sanborn and Sanborn Map) are trademarks of Environmental Data Resources, Inc. or its affiliates. All other trademarks used herein are the property of their respective owners.

## **EXECUTIVE SUMMARY**

### DESCRIPTION

Environmental Data Resources, Inc.'s (EDR) City Directory Report is a screening tool designed to assist environmental professionals in evaluating potential liability on a target property resulting from past activities. EDR's City Directory Report includes a search of available city directory data at 5 year intervals.

### **RESEARCH SUMMARY**

The following research sources were consulted in the preparation of this report. A check mark indicates where information was identified in the source and provided in this report.

<u>Year</u>	<u>Target Street</u>	<u>Cross Street</u>	<u>Source</u>
2013	$\checkmark$	$\checkmark$	Cole Information Services
2008	$\checkmark$	$\checkmark$	Cole Information Services
2003	$\checkmark$	$\checkmark$	Cole Information Services
1999	$\checkmark$		Cole Information Services
1994	$\checkmark$		Polk's City Directory
1988	$\checkmark$		Polk's City Directory
1983	$\checkmark$		Polk's City Directory
1978	$\checkmark$		Polk's City Directory
1973	$\checkmark$		Polk's City Directory
1967	$\checkmark$		Polk's City Directory
1963	$\checkmark$		Polk's City Directory

### **RECORD SOURCES**

EDR is licensed to reproduce certain City Directory works by the copyright holders of those works. The purchaser of this EDR City Directory Report may include it in report(s) delivered to a customer. Reproduction of City Directories without permission of the publisher or licensed vendor may be a violation of copyright.

## **FINDINGS**

### TARGET PROPERTY STREET

WVDOT Jefferson Road Study Charleston, WV 25303

<u>Year</u>	<u>CD Image</u>	<u>Source</u>
<u>JEFFERSC</u>	<u>DN RD</u>	
2013	pg A1	Cole Information Services
2008	pg A3	Cole Information Services
2003	pg A5	Cole Information Services
1999	pg A7	Cole Information Services
1994	pg A8	Polk's City Directory
1988	pg A9	Polk's City Directory
1983	pg A10	Polk's City Directory
1978	pg A11	Polk's City Directory
1973	pg A12	Polk's City Directory
1967	pg A13	Polk's City Directory
1963	pg A14	Polk's City Directory

#### FINDINGS

#### **CROSS STREETS**

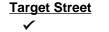
<u>CD Image</u>

<u>Year</u>

DAPPLEW	OOD RD		
2013	pg. A2	Cole Information Services	
2008	pg. A4	Cole Information Services	
2003	pg. A6	Cole Information Services	
1999	-	Cole Information Services	Street not listed in Source
1994	-	Polk's City Directory	Street not listed in Source
1988	-	Polk's City Directory	Street not listed in Source
1983	-	Polk's City Directory	Street not listed in Source
1978	-	Polk's City Directory	Street not listed in Source
1973	-	Polk's City Directory	Street not listed in Source
1967	-	Polk's City Directory	Street not listed in Source
1963	-	Polk's City Directory	Street not listed in Source

<u>Source</u>

**City Directory Images** 



-

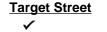
802	OCCUPANT UNKNOWN
808	DEBORAH THORNTON
814	LARUE CAUSEY
822	SUSAN CARROW
824	CHARLES TANNER
826	OCCUPANT UNKNOWN
885	ERICA FERREBEE
902	ERIC COMER
908	RONNIE BOARDMAN
922	ROB HAYNES
926	JEREMY SCHULZ
932	DAVID GRAY
934	CARL CROZIER
938	MATTHEW MCFARLAND
940	DAVID SAULS AUTO SALES
1002	DEBORAH ELLIOTT
1009	R ALBAUGH
1012	RANDY CHIVERS
1017	FRANKLIN JOHNSTON
1021	JOHN DUNKLE
1090	VITA HOFFMAN
<mark>1103</mark>	CITY OF SOUTH CHARLESTON
1105	SALAMIE DAN
1109	3 P A TRANSCRIPTION INC
	ARMONIA SALON & BOUTIQUE LLC
	BLUES BBQ
	J ELIZABETH CONRAD MA
	PROFORMA
	SOUTHLAND BILLLIARD
	STRZ A SALON
	STYLE 2000
1111	
1113	FUJI REEF SHOP
	N BURKHAMMER
1119	B STANLEY GILL
4404	GARCIE MARKER & SONS INC
1121	OCCUPANT UNKNOWN
1130	RECURRY
1201	
1203	ALMOST HEAVEN MASSAGE CHARLESTON DENTAL ARTS ST
	GHAREEB DENTAL GROUP
	GHAREED DENTAL GROUP

## DAPPLEWOOD RD 2013

- 1 ROBIN CROWDER
- 2 JILL JOHNSON
- 3 O STENNETT
- 4 DOROTHY HULL
- 5 OCCUPANT UNKNOWN

-

- 6 OCCUPANT UNKNOWN
- 7 ROBERT PEPPER
- 8 OCCUPANT UNKNOWN
- 9 MITCHELL RASHID
- 11 WILLIAM CROUCH
- 12 ANTOINETTE CAPPELLANTI



-

Source Cole Information Services

808 814 822 824 826 885 902 908 922 926 932 934 938	OCCUPANT UNKNOWN OCCUPANT UNKNOWN SUSAN CARROW RETA LLOYD OCCUPANT UNKNOWN ERICA FERREBEE OCCUPANT UNKNOWN RONNIE BOARDMAN FRED HAYNES JERJEMY SCHULLZ DAVID GRAY CARL CROZIER DENNIS MOLES
<mark>940</mark>	WACO SCAFFOLDING & EQUIPMENT
	DEBORAH ELLIOTT
	LARRY WILLS
1009	
1012	RANDY CHIVERS
1017 1021	FRANKLIN JOHNSTON JOHN DUNKLE
1021	
1090	COMPUTERS PLUS INC
1101	SHARP ASSOCIATES INC
	SJB FOODS INC
1103	
1105	LOUDON PREFERRED STORAGE
1109	BLUES BBQ
	BRANNON OIL
	KATHYS THERAPEAUTIC MASSAGE & SPA
	KATHYS THERAPEUTIC MASSAGE & SPA
	PROFORMA
	SECOND DEBUT TROPICAL TAN II
	SECOND DEBUT TROPICAL TAN TOO
	STYLE 2000
1113	ADT SECURITY SYSTEMS
1110	CYTEC INDUSTRIES INC
1119	B STANLEY GILL INC GARCIE R MARKER & SONS INC
1121	ROBERT HARMON
1121	BILLY SEXTON
1201	GHAREEB DENTAL GROUP
1200	PAMELA J SKAFF DDS

\_

## DAPPLEWOOD RD 2008

- 1 ROBIN CROWDER
- ROBIN K HULL CPA
- 2 NANCY SMITH
- 3 ROBERT STENNETT
- 4 DOROTHY HULL
- 12 ANTOINETTE CAPPELLANTI

✓

Cross Street

-

Source Cole Information Services

802	
808	H & O CONSTRUCTION CO JEFFREY SMITH
814	LARUE CAUSEY
822	SUSAN CARROW
824	CHARLES TANNER
826	DONALD LANIER
902	JOHN WILSON
904	OCCUPANT UNKNOWN
908	RONNIE BOARDMAN
922	FRED HAYNES
926	ROBERT HAYNES
932	DAVID GRAY
934	MARY SHUFF
938	LAWRENCE BELL
940	WACO SCAFFOLDING & EQUIPMENT
1090	VITA HOFFMAN
1101	COMPUTERS PLUS INC
	CREATIVE TRADITIONS
	PHILLIP SHARP
<mark>1103</mark>	SOUTH CHRLSTN CITY OF PBLC WOR
1109	BLUES BBQ LLC
	DONNA GREENE
	PROFORMA
	PROFORMA BUSINESS ESSENTIALS
	SECOND DEBUT CONSIGNMENT SHOP
	STYLE 2000
	TROPICAL TAN
1111	CLARA PERRY
	TIGER MART
1113	CYTEC INDUSTRIES
	OCCUPANT UNKNOWN
1119	B GILL
	B STANLEY GILL INC
1121	ROBERT HARMON
1201	GENE PAULEY
1203	PAMELA J SKAFF DDS INC
	RINGEISEN & WORRELL PA


\_

Cross Street

Source Cole Information Services

# DAPPLEWOOD RD 2003

- 1 R CROWDER
- 2 CAROL BREWER
- 4 DOROTHY HULL



-

Source Cole Information Services

802	
907	H & O CONSTRUCTION COMPANY OCCUPANT UNKNOWN
807 808	JEFF SMITH
814	
815	
040	
<mark>819</mark> 820	JEFFERSON CLEANERS
	•••••
822	
824	
826	
829	
902	
904	RUPERT SALISBURY
908	
922	FRANK HAYNES
926	ROB HAYNES
932	DAVID GRAY
934	MARY SHUFF
<mark>940</mark>	WACO SCAFFOLDING EQUIPMENT OFFICE
	WACO SCAFFOLDING EQUIPMENT SALES
1101	COMPUTERS PLUS INCORPORATED
	CREATIVE TRADITIONS
	SHARP INCORPORATED
<mark>1103</mark>	SOUTH CHARLESTON CITY OF PUBLIC WORKS DEPARTMENT
	SOUTH CHARLESTON CITY OF SANITARY BOARD
1109	AMWAY PRODUCTS DISTRIBUTORS
	LASTING IMPRESSIONS INCORPORATED
	STYLE 2000
1119	B GILL
	B STANLEY GILL INCORPORATED
	GILL B STANLEY INCORPORATED OFFICE FURNITURE & SYSTEMS
1121	BARBARA SHAW
1201	OCCUPANT UNKNOWN
1203	BECKER GEORGE F DDS
	BRENDA MILAM



Target Street Cross Street

-

Source Polk's City Directory

JEFFERSON RD (SC)-Contd
702 HOUSE OF DAVID beauty shop 744-5896
702a J & J BARBER SHOP 744-5501
702b Vacant
704 Not Verified
706 Hager Mitchell L & Dollie I 3 @
744-4810
708 Devrick Pauline 9 + @ 744-3902
710 Jones Jackson H & Barbara D 9+ @
744-0858
711 STATE POLICE (S CHASN
DETACHMENT) 746-2222
PENNSYLVANIA AV INTERSECTS
712 Miller Chas E Jr & Jean A 9+ @
744-1204
714 Wilson John C & Mattie S 9+ @
744-8454
718 Not Verified
720 Glazier Donald L & Phyllis D 9+ @
744-0867
722 Reynolds Wm S & Clara N 9+ @
744-8266
724 Harrah Jos R & June N 9+ @ 744-8379
725 STATE POLICE COMPANY B 746-2100
732 Vacant
102 Vacant
31-C
C S X TRANS CROSSES
KANAWHA TPKE INTERSECTS
800 Oakes Richd F 9+ @ 744-6155
Oakes Richd F Jr 744-6155
802 H & O CONSTRUCTION CO 744-6180
Oakes Gene R & Barbara J 9+ @
744-6180
808 Not Verified
814 Causey Larue & Cheryl J 2 @ 744-0003
• MC CUME HOLLOW INTERSECTS
902 Scmitt Debbie L 2 774-9230
904 Salisbury Royce E B @ 744-0230
Salisbury Ruper R 744-0230
922 Haynes Franklin F & Renie C 9+ ©
744-5260
Haynes Robbie 744-5260 926 Doughty Lucy O 9+ @ 744-1028
932 Gray David D & Sarah L 🗐 + @ 744-1028
024 Shuff Mary 1 9 + @ 744 5910
934 Shuff Mary L 9 +
20 HOUSEHOLDS
20 HOUSEHOLDS



Cross Street

-

#### Source Polk's City Directory

JANET PL (SC)-Contd	824 Vacant
1614 Wookey Richd L @ 744-9514	826 Lanier Donald E @ 744-8805
1616 Vacant	902*Dolin Wilbur W @ 744-4675
1617 Higginbotham Mary A @ 744-0377	904 Salisbury Rupert R @ 744-0230
1619 Yetter Greyson T @ 744-4460	922 Haynes Franklin F @ 744-5260
1621 Harriston Arnold M @ 744-3831	926 Doughty Lucy O Mrs @ 744-1028
1623 Latterner Robt A @ 744-7896	932 Gray David D 744-0009
TOTO DALICITICI RODE A W (44.1030	932 Gray David D 744-0009 934 Shuff Mary L Mrs @ 744-5810
18	
JARRETT CT -FROM 210 W LEE	CITI LIMIT
NORTHEAST	
HORTHERDI	JEFFERSON ST -FROM 2010
ZIP CODE 25302	QUARRIER NORTH 1 EAST OF
2#Stanley Terrance W 346-7429	CALIFORNIA AV
3 Austin Cleo Mrs @ 344-2770	CABIT OMITIA AT
11 Vacant	ZIP CODE 25311
11 vacant	WASHINGTON INTERSECTS
113	305 Marshall Gary 346-2260
JASMINE LA -FROM 509 SHERIDAN	310 Coleman Mary F Mrs 346-7587
CIR SOUTH	311 Charleston Light Opera Guild
CIR BOUTH	Workshop 342-9312
ZIP CODE 25314	Charleston Children's Theatre
2 Vidal Jose 345-8466	Workshop 342-9312
2 Vidal Jose 345-8406 3 Thrush L Blair @ 343-7091	312 Harris Derrita E 344-3889
4 Gokcen Uner M @ 346-3736	314 Vacant
5 Vacant	315a Sandoe Jackie 342-2589
	315b Gibson Joan 345-5735
	315c Vacant
JEAN ST -FROM ROSALIE DR	317a Vacant
NORTH 1 EAST OF MARKET DR	317b Vacant
	317c Patel Thakor 346-8726
ZIP CODE 25302	317d Vacant
600 Judy Fred M @ 342-6904	317e Vacant
603 Wetherholt Barbara A Mrs @ 342-6837	318 Shawver Alton D @ 343-0847
	319a Parcelli Frank
	319b Vacant
609 Webb Paul E @ 343-7114	319½a Vacant
611 Craft Woodrow A Jr @ 345-9483	
614 Vacant	INFINITION OF CONTRACT
615 Seabolt Mike @ 345-8911	JEFFERSON ST (SOUTH
622 Curney G 342-0267	CHARLESTON)-FROM
626 Knauff Henry A @ 343-4735	WASHINGTON SOUTHEAST 1
627#Morgan Brett W 344-2477	NORTHEAST OF PARK ST
37 JEFFERSON RD (SOUTH CHARLESTON-FROM 4000 MAC	601 Mc Graw Charlene M Mrs @ 744-4395
JEFFERSON RD (SOUTH CHARLESTON)-FROM 4000 MAC CORKLE AV SOUTH 2 EAST OF	601 Mc Graw Charlene M Mrs © 744-4395 603 Withrow Charles D © 744-6176 604 Sheet Randall W © 744-9379
JEFFERSON RD (SOUTH CHARLESTON)-FROM 4000 MAC	601 Mc Graw Charlene M Mrs @ 744-4395 603 Withrow Charles D @ 744-6176
JEFFERSON RD (SOUTH CHARLESTON)-FROM 4000 MAC CORKLE AV SOUTH 2 EAST OF KENNA DR	601 Mc Graw Charlene M Mrs © 744-4395 603 Withrow Charles D © 744-6176 604 Sheet Randall W © 744-9379 605 Coleman Walter © 744-9094 606 Dolan Charles E © 744-8407
JEFFERSON RD (SOUTH CHARLESTON)-FROM 4000 MAC CORKLE AV SOUTH 2 EAST OF KENNA DR ZIP CODE 25309	601 Mc Graw Charlene M Mrs © 744-4395 603 Withrow Charles D © 744-6176 604 Sheet Randall W © 744-9379 605 Coleman Walter © 744-9094 606 Dolan Charles E © 744-8407 608 Peck K Denver © 744-0068
JEFFERSON RD (SOUTH CHARLESTON)-FROM 4000 MAC CORKLE AV SOUTH 2 EAST OF KENNA DR ZIP CODE 25309 601 South Charleston Community Center	601 Mc Graw Charlene M Mrs © 744-4395 603 Withrow Charles D © 744-6176 604 Sheet Randall W © 744-9379 605 Coleman Walter © 744-9094 606 Dolan Charles E © 744-8407 608 Peck K Denver © 744-0068 WASHINGTON INTERSECTS
JEFFERSON RD (SOUTH CHARLESTON)-FROM 4000 MAC CORKLE AV SOUTH 2 EAST OF KENNA DR ZIP CODE 25309 601 South Charleston Community Center 744-4731	601 Mc Graw Charlene M Mrs © 744-4395 603 Withrow Charles D © 744-6176 604 Sheet Randall W © 744-9379 605 Coleman Walter © 744-9094 606 Dolan Charles E © 744-9094 608 Peck K Denver © 744-0068 WASHINGTON INTERSECTS 704 Mc Ellhinny Wayne H © 744-5984
JEFFERSON RD (SOUTH CHARLESTON)-FROM 4000 MAC CORKLE AV SOUTH 2 EAST OF KENNA DR ZIP CODE 25309 601 South Charleston Community Center 744-4731 700 Nationwide Insurance 744-4796	601 Mc Graw Charlene M Mrs © 744-4395 603 Withrow Charles D © 744-6176 604 Sheet Randall W © 744-9379 605 Coleman Walter © 744-9094 606 Dolan Charles E © 744-9094 606 Dolan Charles E © 744-9068 WASHINGTON INTERSECTS 704 Mc Elhinny Wayne H © 744-5984 706 Erwin Minnie B Mrs ©
JEFFERSON RD (SOUTH CHARLESTON)-FROM 4000 MAC CORKLE AV SOUTH 2 EAST OF KENNA DR ZIP CODE 25309 601 South Charleston Community Center 744-4731 700 Nationwide Insurance 744-4796 Jackson Richd D Insurance Agency	601 Mc Graw Charlene M Mrs © 744-4395 603 Withrow Charles D © 744-6176 604 Sheet Randall W © 744-9379 605 Coleman Walter © 744-9094 606 Dolan Charles E © 744-9094 608 Peck K Denver © 744-9068 WASHINGTON INTERSECTS 704 Mc Elhinny Wayne H © 744-5984 706 Erwin Minnie B Mrs © 707 Acree Charles O © 744-2076
JEFFERSON RD (SOUTH CHARLESTON)-FROM 4000 MAC CORKLE AV SOUTH 2 EAST OF KENNA DR ZIP CODE 25309 601 South Charleston Community Center 744-4731 700 Nationwide Insurance 744-4796 Jackson Richd D Insurance Agency 744-4796	601 Mc Graw Charlene M Mrs © 744-4395 603 Withrow Charles D © 744-6176 604 Sheet Randall W © 744-9379 605 Coleman Walter © 744-9094 606 Dolan Charles E © 744-9407 608 Peck K Denver © 744-0068 WASHINGTON INTERSECTS 704 Mc Elhinny Wayne H © 744-5984 706 Erwin Minnie B Mrs © 707 Acree Charles O © 744-2076 708 Frame Michl E 744-6259
JEFFERSON RD (SOUTH CHARLESTON)-FROM 4000 MAC CORKLE AV SOUTH 2 EAST OF KENNA DR ZIP CODE 25309 601 South Charleston Community Center 744-4731 700 Nationwide Insurance 744-4796 Jackson Richd D Insurance Agency 744-4796 701 State Chief Medical Examiner 348-3920	601 Mc Graw Charlene M Mrs © 744-4395 603 Withrow Charles D © 744-6176 604 Sheet Randall W © 744-9079 605 Coleman Walter © 744-9094 606 Dolan Charles E © 744-9094 606 Dolan Charles E © 744-9068 WASHINGTON INTERSECTS 704 Mc Elhinny Wayne H © 744-5984 706 Erwin Minnie B Mrs © 707 Acree Charles O © 744-2076 708 Frame Michl E 744-6259 709 Pardue Donald H
JEFFERSON RD (SOUTH CHARLESTON)-FROM 4000 MAC CORKLE AV SOUTH 2 EAST OF KENNA DR ZIP CODE 25309 601 South Charleston Community Center 744-4731 700 Nationwide Insurance 744-4796 Jackson Richd D Insurance Agency 744-4796 701 State Chief Medical Examiner 348-3920 702 House Of David beauty shop 744-5896	601 Mc Graw Charlene M Mrs © 744-4395 603 Withrow Charles D © 744-6176 604 Sheet Randall W © 744-9379 605 Coleman Walter © 744-9094 606 Dolan Charles E © 744-9094 606 Dolan Charles E © 744-9068 WASHINGTON INTERSECTS 704 Mc Elhinny Wayne H © 744-5984 706 Erwin Minnie B Mrs © 707 Acree Charles O © 744-2076 708 Frame Michl E 744-6259 709 Pardue Donald H 710 Frame Harry © 744-3196
JEFFERSON RD (SOUTH CHARLESTON)-FROM 4000 MAC CORKLE AV SOUTH 2 EAST OF KENNA DR ZIP CODE 25309 601 South Charleston Community Center 744-4731 700 Nationwide Insurance 744-4796 Jackson Richd D Insurance Agency 744-4796 701 State Chief Medical Examiner 348-3920 702 House Of David beauty shop 744-5501	601 Mc Graw Charlene M Mrs © 744-4395 603 Withrow Charles D © 744-6176 604 Sheet Randall W © 744-9379 605 Coleman Walter © 744-9094 606 Dolan Charles E © 744-9094 608 Peck K Denver © 744-9068 WASHINGTON INTERSECTS 704 Mc Elhinny Wayne H © 744-5984 706 Erwin Minnie B Mrs © 707 Acree Charles O © 744-2076 708 Frame Michl E 744-6259 709 Pardue Donald H 710 Frame Harry © 744-3196 711 Forrest Susan P © 744-6212
JEFFERSON RD (SOUTH CHARLESTON)-FROM 4000 MAC CORKLE AV SOUTH 2 EAST OF KENNA DR ZIP CODE 25309 601 South Charleston Community Center 744-4731 700 Nationwide Insurance 744-4796 Jackson Richd D Insurance Agency 744-4796 701 State Chief Medical Examiner 348-3920 702 House Of David beauty shop 744-5896 702a J & J Barber Shop 744-5501 702b Withrow Lucille Mrs	601 Mc Graw Charlene M Mrs © 744-4395 603 Withrow Charles D © 744-6176 604 Sheet Randall W © 744-9379 605 Coleman Walter © 744-9094 606 Dolan Charles E © 744-9094 608 Peck K Denver © 744-9068 WASHINGTON INTERSECTS 704 Mc Elhinny Wayne H © 744-5984 706 Erwin Minnie B Mrs © 707 Acree Charles O © 744-2076 708 Frame Michl E 744-6259 709 Pardue Donald H 710 Frame Harry © 744-3196 711 Forrest Susan P © 744-6212 712 Neale Donna G Mrs © 744-6292
JEFFERSON RD (SOUTH CHARLESTON)-FROM 4000 MAC CORKLE AV SOUTH 2 EAST OF KENNA DR ZIP CODE 25309 601 South Charleston Community Center 744-4731 700 Nationwide Insurance 744-4796 Jackson Richd D Insurance Agency 744-4796 701 State Chief Medical Examiner 348-3920 702 House Of David beauty shop 744-5896 702a J & J Barber Shop 744-5501 702b Withrow Lucille Mrs 704 Ashwell Tamara A Mrs 744-0545	601 Mc Graw Charlene M Mrs © 744-4395 603 Withrow Charles D © 744-6176 604 Sheet Randall W © 744-9079 605 Coleman Walter © 744-9094 606 Dolan Charles E © 744-9094 606 Dolan Charles E © 744-9094 608 Peck K Denver © 744-9068 WASHINGTON INTERSECTS 704 Mc Elhinny Wayne H © 744-5984 706 Erwin Minnie B Mrs © 707 Acree Charles O © 744-2076 708 Frame Michl E 744-6259 709 Pardue Donald H 710 Frame Harry © 744-3196 711 Forrest Susan P © 744-6212 712 Neale Donna G Mrs © 744-6292 713#Crouser Rex © 346-3714
JEFFERSON RD (SOUTH CHARLESTON)-FROM 4000 MAC CORKLE AV SOUTH 2 EAST OF KENNA DR ZIP CODE 25309 601 South Charleston Community Center 744-4731 700 Nationwide Insurance 744-4796 Jackson Richd D Insurance Agency 744-4796 701 State Chief Medical Examiner 348-3920 702 House Of David beauty shop 744-5896 702a J & J Barber Shop 744-5501 702b Withrow Lucille Mrs 704 Ashwell Tamara A Mrs 744-0545 706 Vacant	601 Mc Graw Charlene M Mrs © 744-4395 603 Withrow Charles D © 744-6176 604 Sheet Randall W © 744-9379 605 Coleman Walter © 744-9094 606 Dolan Charles E © 744-9094 606 Dolan Charles E © 744-9094 606 Dolan Charles E © 744-9068 WASHINGTON INTERSECTS 704 Mc Elhinny Wayne H © 744-5984 706 Erwin Minnie B Mrs © 707 Acree Charles O © 744-2076 708 Frame Michl E 744-6259 709 Pardue Donald H 710 Frame Harry © 744-3196 711 Forrest Susan P © 744-6212 712 Neale Donna G Mrs © 744-6292 713★Crouser Rex © 346-3714 714 Cook Gustella M Mrs © 744-9700
JEFFERSON RD (SOUTH CHARLESTON)-FROM 4000 MAC CORKLE AV SOUTH 2 EAST OF KENNA DR ZIP CODE 25309 601 South Charleston Community Center 744-4731 700 Nationwide Insurance 744-4796 Jackson Richd D Insurance Agency 744-4796 701 State Chief Medical Examiner 348-3920 702 House Of David beauty shop 744-5896 702a J & J Barber Shop 744-5501 702b Withrow Lucille Mrs 704 Ashwell Tamara A Mrs 744-0545 706 Vacant 708 Devrick Eug J © 744-3902	601 Mc Graw Charlene M Mrs © 744-4395 603 Withrow Charles D © 744-6176 604 Sheet Randall W © 744-9079 605 Coleman Walter © 744-9094 606 Dolan Charles E © 744-9094 606 Dolan Charles E © 744-9094 608 Peck K Denver © 744-9068 WASHINGTON INTERSECTS 704 Mc Elhinny Wayne H © 744-5984 706 Erwin Minnie B Mrs © 707 Acree Charles O © 744-2076 708 Frame Michl E 744-6259 709 Pardue Donald H 710 Frame Harry © 744-3196 711 Forrest Susan P © 744-6212 712 Neale Donna G Mrs © 744-6292 713★Crouser Rex © 346-3714 714 Cook Gustella M Mrs © 744-9700 715 Bowles Laura Z Mrs © 744-5250
JEFFERSON RD (SOUTH CHARLESTON)-FROM 4000 MAC CORKLE AV SOUTH 2 EAST OF KENNA DR ZIP CODE 25309 601 South Charleston Community Center 744-4731 700 Nationwide Insurance 744-4796 Jackson Richd D Insurance Agency 744-4796 701 State Chief Medical Examiner 348-3920 702 House Of David beauty shop 744-5896 702a J & J Barber Shop 744-5501 702b Withrow Lucille Mrs 704 Ashwell Tamara A Mrs 744-0545 706 Vacant 708 Devrick Eug J © 744-3902 710 Jones Jackson H © 744-0858	601 Mc Graw Charlene M Mrs © 744-4395 603 Withrow Charles D © 744-6176 604 Sheet Randall W © 744-9079 605 Coleman Walter © 744-9094 606 Dolan Charles E © 744-9094 606 Dolan Charles E © 744-9084 608 Peck K Denver © 744-0068 WASHINGTON INTERSECTS 704 Mc Elhinny Wayne H © 744-5984 706 Erwin Minnie B Mrs © 707 Acree Charles O © 744-2076 708 Frame Michl E 744-6259 709 Pardue Donald H 710 Frame Harry © 744-3196 711 Forrest Susan P © 744-6212 712 Neale Donna G Mrs © 744-6292 713★Crouser Rex © 346-3714 714 Cook Gustella M Mrs © 744-5250 716 Clark Macel A Mrs © 744-7363
JEFFERSON RD (SOUTH CHARLESTON)-FROM 4000 MAC CORKLE AV SOUTH 2 EAST OF KENNA DR ZIP CODE 25309 601 South Charleston Community Center 744-4731 700 Nationwide Insurance 744-4796 Jackson Richd D Insurance Agency 744-4796 701 State Chief Medical Examiner 348-3920 702 House Of David beauty shop 744-5896 702a J & J Barber Shop 744-5501 702b Withrow Lucille Mrs 704 Ashwell Tamara A Mrs 744-0545 706 Vacant 708 Devrick Eug J © 744-3902 710 Jones Jackson H © 744-0588 711 State Dept Public Safety (Co B	601 Mc Graw Charlene M Mrs © 744-4395 603 Withrow Charles D © 744-6176 604 Sheet Randall W © 744-9079 605 Coleman Walter © 744-9094 606 Dolan Charles E © 744-9094 606 Dolan Charles E © 744-9094 608 Peck K Denver © 744-9068 WASHINGTON INTERSECTS 704 Mc Elhinny Wayne H © 744-5984 706 Erwin Minnie B Mrs © 707 Acree Charles O © 744-2076 708 Frame Michl E 744-6259 709 Pardue Donald H 710 Frame Harry © 744-3196 711 Forrest Susan P © 744-6212 712 Neale Donna G Mrs © 744-6292 713#Crouser Rex © 346-3714 714 Cook Gustella M Mrs © 744-9700 715 Bowles Laura Z Mrs © 744-7363 717 Gill Rondal M © 744-4854
JEFFERSON RD (SOUTH CHARLESTON)-FROM 4000 MAC CORKLE AV SOUTH 2 EAST OF KENNA DR ZIP CODE 25309 601 South Charleston Community Center 744-4731 700 Nationwide Insurance 744-4796 Jackson Richd D Insurance Agency 744-4796 701 State Chief Medical Examiner 348-3920 702 House Of David beauty shop 744-5896 702a J & J Barber Shop 744-5501 702b Withrow Lucille Mrs 704 Ashwell Tamara A Mrs 744-0545 706 Vacant 708 Devrick Eug J © 744-3902 710 Jones Jackson H © 744-3858 711 State Dept Public Safety (Co B) Headqtrs) 746-2222	601 Mc Graw Charlene M Mrs © 744-4395 603 Withrow Charles D © 744-6176 604 Sheet Randall W © 744-9079 605 Coleman Walter © 744-9094 606 Dolan Charles E © 744-9094 606 Dolan Charles E © 744-9084 608 Peck K Denver © 744-0068 WASHINGTON INTERSECTS 704 Mc Elhinny Wayne H © 744-5984 706 Erwin Minnie B Mrs © 707 Acree Charles O © 744-2076 708 Frame Michl E 744-6259 709 Pardue Donald H 710 Frame Harry © 744-3196 711 Forrest Susan P © 744-6212 712 Neale Donna G Mrs © 744-6292 713★Crouser Rex © 346-3714 714 Cook Gustella M Mrs © 744-5250 716 Clark Macel A Mrs © 744-7363
JEFFERSON RD (SOUTH CHARLESTON)-FROM 4000 MAC CORKLE AV SOUTH 2 EAST OF KENNA DR ZIP CODE 25309 601 South Charleston Community Center 744-4731 700 Nationwide Insurance 744-4796 Jackson Richd D Insurance Agency 744-4796 701 State Chief Medical Examiner 348-3920 702 House Of David beauty shop 744-5896 702a J & J Barber Shop 744-5501 702b Withrow Lucille Mrs 704 Ashwell Tamara A Mrs 744-0545 706 Vacant 708 Devrick Eug J © 744-3902 710 Jones Jackson H © 744-0588 711 State Dept Public Safety (Co B Headqtrs) 746-2222 712 Miller Evelyn J Mrs © 744-1204	601 Mc Graw Charlene M Mrs © 744-4395 603 Withrow Charles D © 744-6176 604 Sheet Randall W © 744-9079 605 Coleman Walter © 744-9094 606 Dolan Charles E © 744-9094 606 Dolan Charles E © 744-9094 608 Peck K Denver © 744-9068 WASHINGTON INTERSECTS 704 Mc Elhinny Wayne H © 744-5984 706 Erwin Minnie B Mrs © 707 Acree Charles O © 744-2076 708 Frame Michl E 744-6259 709 Pardue Donald H 710 Frame Harry © 744-3196 711 Forrest Susan P © 744-6212 712 Neale Donna G Mrs © 744-6292 713#Crouser Rex © 346-3714 714 Cook Gustella M Mrs © 744-9700 715 Bowles Laura Z Mrs © 744-7363 717 Gill Rondal M © 744-4854
JEFFERSON RD (SOUTH CHARLESTON)-FROM 4000 MAC CORKLE AV SOUTH 2 EAST OF KENNA DR ZIP CODE 25309 601 South Charleston Community Center 744-4731 700 Nationwide Insurance 744-4796 Jackson Richd D Insurance Agency 744-4796 701 State Chief Medical Examiner 348-3920 702 House Of David beauty shop 744-5896 702a J & J Barber Shop 744-5501 702b Withrow Lucille Mrs 704 Ashwell Tamara A Mrs 744-0545 706 Vacant 708 Devrick Eug J © 744-3902 710 Jones Jackson H © 744-0588 711 State Dept Public Safety (Co B Headqtrs) 746-2222 712 Miller Evelyn J Mrs © 744-1204 714 Wilson John C © 744-8454	601 Mc Graw Charlene M Mrs © 744-4395 603 Withrow Charles D © 744-6176 604 Sheet Randall W © 744-9079 605 Coleman Walter © 744-9094 606 Dolan Charles E © 744-9094 606 Dolan Charles E © 744-9084 608 Peck K Denver © 744-9068 WASHINGTON INTERSECTS 704 Mc Elhinny Wayne H © 744-5984 706 Erwin Minnie B Mrs © 707 Acree Charles O © 744-2076 708 Frame Michl E 744-6259 709 Pardue Donald H 710 Frame Harry © 744-3196 711 Forrest Susan P © 744-6212 712 Neale Donan G Mrs © 744-6292 713#Crouser Rex © 346-3714 714 Cook Gustella M Mrs © 744-7363 717 Gill Rondal M © 744-4854 PENNSYLVANIA AV INTERSECTS
JEFFERSON RD (SOUTH CHARLESTON)-FROM 4000 MAC CORKLE AV SOUTH 2 EAST OF KENNA DR ZIP CODE 25309 601 South Charleston Community Center 744-4731 700 Nationwide Insurance 744-4796 Jackson Richd D Insurance Agency 744-4796 701 State Chief Medical Examiner 348-3920 702 House Of David beauty shop 744-5896 702a J & J Barber Shop 744-5501 702b Withrow Lucille Mrs 704 Ashwell Tamara A Mrs 744-0545 706 Vacant 708 Devrick Eug J © 744-3902 710 Jones Jackson H © 744-0558 711 State Dept Public Safety (Co B Headqtrs) 746-2222 712 Miller Evelyn J Mrs © 744-1204 714 Wilson John C © 744-8454 718 Waldon Earnest F 744-0534	601 Mc Graw Charlene M Mrs © 744-4395 603 Withrow Charles D © 744-6176 604 Sheet Randall W © 744-9079 605 Coleman Walter © 744-9094 606 Dolan Charles E © 744-9094 606 Dolan Charles E © 744-9094 608 Peck K Denver © 744-9068 WASHINGTON INTERSECTS 704 Mc Elhinny Wayne H © 744-5984 706 Erwin Minnie B Mrs © 707 Acree Charles O © 744-2076 708 Frame Michl E 744-6259 709 Pardue Donald H 710 Frame Harry © 744-3196 711 Forrest Susan P © 744-6212 712 Neale Donna G Mrs © 744-6292 713#Crouser Rex © 346-3714 714 Cook Gustella M Mrs © 744-9700 715 Bowles Laura Z Mrs © 744-7363 717 Gill Rondal M © 744-4854 PENNSYLVANIA AV INTERSECTS JEFFRIES CT (WASHINGTON
JEFFERSON RD (SOUTH CHARLESTON)-FROM 4000 MAC CORKLE AV SOUTH 2 EAST OF KENNA DR ZIP CODE 25309 601 South Charleston Community Center 744-4731 700 Nationwide Insurance 744-4796 Jackson Richd D Insurance Agency 744-4796 701 State Chief Medical Examiner 348-3920 702 House Of David beauty shop 744-5896 702a J & J Barber Shop 744-5501 702b Withrow Lucille Mrs 704 Ashwell Tamara A Mrs 744-0545 706 Vacant 708 Devrick Eug J © 744-3902 710 Jones Jackson H © 744-0588 711 State Dept Public Safety (Co B) Headqtrs) 746-2222 712 Miller Evelyn J Mrs © 744-1204 714 Wilson John C © 744-8454 718 Waldon Earnest F 744-0534 720 Glazier Donald L © 744-0867	601 Mc Graw Charlene M Mrs © 744-4395 603 Withrow Charles D © 744-6176 604 Sheet Randall W © 744-9079 605 Coleman Walter © 744-9094 606 Dolan Charles E © 744-9094 606 Dolan Charles E © 744-9094 606 Dolan Charles E © 744-9084 WASHINGTON INTERSECTS 704 Mc Elhinny Wayne H © 744-5984 706 Erwin Minnie B Mrs © 707 Acree Charles O © 744-2076 708 Frame Michl E 744-6259 709 Pardue Donald H 710 Frame Harry © 744-3196 711 Forrest Susan P © 744-6212 712 Neale Donna G Mrs © 744-6292 713#Crouser Rex © 346-3714 714 Cook Gustella M Mrs © 744-9700 715 Bowles Laura Z Mrs © 744-7363 717 Gill Rondal M © 744-4854 PENNSYLVANIA AV INTERSECTS JEFFRIES CT (WASHINGTON MANOR)-FROM 213 CLARK DR
JEFFERSON RD (SOUTH CHARLESTON)-FROM 4000 MAC CORKLE AV SOUTH 2 EAST OF KENNA DR ZIP CODE 25309 601 South Charleston Community Center 744-4731 700 Nationwide Insurance 744-4796 Jackson Richd D Insurance Agency 744-4796 701 State Chief Medical Examiner 348-3920 702 House Of David beauty shop 744-5896 702a J & J Barber Shop 744-5501 702b Withrow Lucille Mrs 704 Ashwell Tamara A Mrs 744-0545 704 Ashwell Tamara A Mrs 744-0545 705 Vacant 708 Devrick Eug J © 744-3902 710 Jones Jackson H © 744-0588 711 State Dept Public Safety (Co B) Headqtrs) 746-2222 712 Miller Evelyn J Mrs © 744-1204 714 Wilson John C © 744-8454 718 Waldon Earnest F 744-0534 720 Glazier Donald L © 744-0867 722 Reynolds Wm S © 744-8266	601 Mc Graw Charlene M Mrs © 744-4395 603 Withrow Charles D © 744-6176 604 Sheet Randall W © 744-9079 605 Coleman Walter © 744-9094 606 Dolan Charles E © 744-9094 606 Dolan Charles E © 744-9094 608 Peck K Denver © 744-9068 WASHINGTON INTERSECTS 704 Mc Elhinny Wayne H © 744-5984 706 Erwin Minnie B Mrs © 707 Acree Charles O © 744-2076 708 Frame Michl E 744-6259 709 Pardue Donald H 710 Frame Harry © 744-3196 711 Forrest Susan P © 744-6212 712 Neale Donna G Mrs © 744-6292 713#Crouser Rex © 346-3714 714 Cook Gustella M Mrs © 744-9700 715 Bowles Laura Z Mrs © 744-7363 717 Gill Rondal M © 744-4854 PENNSYLVANIA AV INTERSECTS JEFFRIES CT (WASHINGTON
JEFFERSON RD (SOUTH CHARLESTON)-FROM 4000 MAC CORKLE AV SOUTH 2 EAST OF KENNA DR ZIP CODE 25309 601 South Charleston Community Center 744-4731 700 Nationwide Insurance 744-4796 Jackson Richd D Insurance Agency 744-4796 701 State Chief Medical Examiner 348-3920 702 House Of David beauty shop 744-5896 702a J & J Barber Shop 744-5501 702b Withrow Lucille Mrs 704 Ashwell Tamara A Mrs 744-0545 706 Vacant 708 Devrick Eug J © 744-3902 710 Jones Jackson H © 744-0588 711 State Dept Public Safety (Co B Headqtrs) 746-2222 712 Miller Evelyn J Mrs © 744-1204 714 Wilson John C © 744-8454 718 Waldon Earnest F 744-0534 720 Glazier Donald L © 744-0867 722 Reynolds Wn S © 744-8266 724 Harrah Jos R © 744-8279	601 Mc Graw Charlene M Mrs © 744-4395 603 Withrow Charles D © 744-6176 604 Sheet Randall W © 744-9079 605 Coleman Walter © 744-9094 606 Dolan Charles E © 744-9094 606 Dolan Charles E © 744-9094 608 Peck K Denver © 744-9068 WASHINGTON INTERSECTS 704 Mc Elhinny Wayne H © 744-5984 706 Erwin Minnie B Mrs © 707 Acree Charles O © 744-2076 708 Frame Michl E 744-6259 709 Pardue Donald H 710 Frame Harry © 744-3196 711 Forrest Susan P © 744-6212 712 Neale Donang Mrs © 744-6292 713*Crouser Rex © 346-3714 714 Cook Gustella M Mrs © 744-7363 716 Gill Rondal M © 744-4854 PENNSYLVANIA AV INTERSECTS JEFFRIES CT (WASHINGTON MANOR)-FROM 213 CLARK DR EAST
JEFFERSON RD (SOUTH CHARLESTON)-FROM 4000 MAC CORKLE AV SOUTH 2 EAST OF KENNA DR ZIP CODE 25309 601 South Charleston Community Center 744-4731 700 Nationwide Insurance 744-4796 Jackson Richd D Insurance Agency 744-4796 701 State Chief Medical Examiner 348-3920 702 House Of David beauty shop 744-5896 702a J & J Barber Shop 744-5501 702b Withrow Lucille Mrs 704 Ashwell Tamara A Mrs 744-0545 706 Vacant 708 Devrick Eug J © 744-3902 710 Jones Jackson H © 744-0545 716 Vacant 718 Waldon Earnest F 744-0534 718 Waldon Earnest F 744-0534 720 Glazier Donald L © 744-8266 721 Agent Agent Agent Agent 722 Reynolds Wm S © 744-8266 724 Harrah Jos R © 744-8379 725 State Dept Public Safety Supt 746-2105	601 Mc Graw Charlene M Mrs © 744-4395 603 Withrow Charles D © 744-6176 604 Sheet Randall W © 744-9079 605 Coleman Walter © 744-9094 606 Dolan Charles E © 744-9094 606 Dolan Charles E © 744-9094 608 Peck K Denver © 744-9068 WASHINGTON INTERSECTS 704 Mc Elhinny Wayne H © 744-5984 706 Erwin Minnie B Mrs © 707 Acree Charles O © 744-2076 708 Frame Michl E 744-6259 709 Pardue Donald H 710 Frame Harry © 744-3196 711 Forrest Susan P © 744-6212 712 Neale Donna G Mrs © 744-6212 713#Crouser Rex © 346-3714 714 Cook Gustella M Mrs © 744-9700 715 Bowles Laura Z Mrs © 744-7363 717 Gill Rondal M © 744-4854 PENNSYLVANIA AV INTERSECTS <b>JEFFRIES CT (WASHINGTON</b> MANOR)-FROM 213 CLARK DR EAST ZIP CODE 25301
JEFFERSON RD (SOUTH CHARLESTON)-FROM 4000 MAC CORKLE AV SOUTH 2 EAST OF KENNA DR ZIP CODE 25309 601 South Charleston Community Center 744-4731 700 Nationwide Insurance 744-4796 Jackson Richd D Insurance Agency 744-4796 701 State Chief Medical Examiner 348-3920 702 House Of David beauty shop 744-5896 702a J & J Barber Shop 744-5501 702b Withrow Lucille Mrs 704 Ashwell Tamara A Mrs 744-0545 706 Vacant 708 Devrick Eug J © 744-3902 710 Jones Jackson H © 744-0588 711 State Dept Public Safety (Co B Headqtrs) 746-2222 712 Miller Evelyn J Mrs © 744-1204 714 Wilson John C © 744-8454 718 Waldon Earnest F 744-0534 720 Glazier Donald L © 744-0867 722 Reynolds Wn S © 744-8266 724 Harrah Jos R © 744-8279	601 Mc Graw Charlene M Mrs © 744-4395 603 Withrow Charles D © 744-6176 604 Sheet Randall W © 744-9379 605 Coleman Walter © 744-9094 606 Dolan Charles E © 744-9094 606 Dolan Charles E © 744-9094 606 Dolan Charles E © 744-9068 WASHINGTON INTERSECTS 704 Mc Elhinny Wayne H © 744-5984 706 Erwin Minnie B Mrs © 707 Acree Charles O © 744-2076 708 Frame Michl E 744-6259 709 Pardue Donald H 710 Frame Harry © 744-3196 711 Forrest Susan P © 744-6212 712 Neale Donna G Mrs © 744-6292 713#Crouser Rex © 346-3714 714 Cook Gustella M Mrs © 744-9700 715 Bowles Laura Z Mrs © 744-7363 717 Gill Rondal M © 744-4854 PENNSYLVANIA AV INTERSECTS JEFFRIES CT (WASHINGTON MANOR)-FROM 213 CLARK DR EAST ZIP CODE 25301 601#Barksdale A M Mrs 345-0404
JEFFERSON RD (SOUTH CHARLESTON)-FROM 4000 MAC CORKLE AV SOUTH 2 EAST OF KENNA DR ZIP CODE 25309 601 South Charleston Community Center 744-4731 700 Nationwide Insurance 744-4796 Jackson Richd D Insurance Agency 744-4796 701 State Chief Medical Examiner 348-3920 702 House Of David beauty shop 744-5896 702a J & J Barber Shop 744-5501 702b Withrow Lucille Mrs 704 Ashwell Tamara A Mrs 744-0545 706 Vacant 708 Devrick Eug J © 744-3902 710 Jones Jackson H © 744-0588 711 State Dept Public Safety (Co B) Headqtrs) 746-2222 712 Miller Evelyn J Mrs © 744-1204 714 Wilson John C © 744-8454 718 Waldon Earnest F 744-0534 720 Glazier Donald L © 744-8266 724 Harrah Jos R © 744-8379 725 State Dept Public Safety Supt 746-2105 732 Chafin David T	601 Mc Graw Charlene M Mrs © 744-4395 603 Withrow Charles D © 744-6176 604 Sheet Randall W © 744-9079 605 Coleman Walter © 744-9094 606 Dolan Charles E © 744-9094 606 Dolan Charles E © 744-9084 608 Peck K Denver © 744-9084 708 MarkingToN INTERSECTS 704 Mc Elhinny Wayne H © 744-5984 706 Erwin Minnie B Mrs © 707 Acree Charles O © 744-2076 708 Frame Michl E 744-6259 709 Pardue Donald H 710 Frame Harry © 744-3196 711 Forrest Susan P © 744-6212 712 Neale Donna G Mrs © 744-6292 713★Crouser Rex © 346-3714 714 Cook Gustella M Mrs © 744-6292 715 Bowles Laura Z Mrs © 744-5250 716 Clark Macel A Mrs © 744-7363 717 Gill Rondal M © 744-4854 PENNSYLVANIA AV INTERSECTS JEFFRIES CT (WASHINGTON MANOR)-FROM 213 CLARK DR EAST ZIP CODE 25301 601★Barksdale A M Mrs 345-0404 602 Williams Harry
JEFFERSON RD (SOUTH CHARLESTON)-FROM 4000 MAC CORKLE AV SOUTH 2 EAST OF KENNA DR ZIP CODE 25309 601 South Charleston Community Center 744-4731 700 Nationwide Insurance 744-4796 Jackson Richd D Insurance Agency 744-4796 701 State Chief Medical Examiner 348-3920 702 House Of David beauty shop 744-5896 702a J & J Barber Shop 744-5501 702b Withrow Lucille Mrs 704 Ashwell Tamara A Mrs 744-0545 706 Vacant 708 Devrick Eug J © 744-3902 710 Jones Jackson H © 744-0588 711 State Dept Public Safety (Co B) Headqtrs) 746-2222 712 Miller Evelyn J Mrs © 744-1204 714 Wilson John C © 744-8454 718 Waldon Earnest F 744-0534 720 Glazier Donald L © 744-0867 722 Reynolds Wm S © 744-8206 724 Harrah Jos R © 744-8279 725 State Dept Public Safety Supt 746-2105 732 Chafin David T	601 Mc Graw Charlene M Mrs © 744-4395 603 Withrow Charles D © 744-6176 604 Sheet Randall W © 744-9079 605 Coleman Walter © 744-9094 606 Dolan Charles E © 744-9094 606 Dolan Charles E © 744-9094 606 Dolan Charles E © 744-9094 608 Peck K Denver © 744-9068 WASHINGTON INTERSECTS 704 Mc Elhinny Wayne H © 744-5984 706 Erwin Minnie B Mrs © 707 Acree Charles O © 744-2076 708 Frame Michl E 744-6259 709 Pardue Donald H 710 Frame Harry © 744-3196 711 Forrest Susan P © 744-6212 713★Crouser Rex © 346-3714 714 Cook Gustella M Mrs © 744-6292 713★Crouser Rex © 346-3714 714 Cook Gustella M Mrs © 744-6283 717 Gill Rondal M © 744-4854 PENNSYLVANIA AV INTERSECTS JEFFRIES CT (WASHINGTON MANOR)-FROM 213 CLARK DR EAST ZIP CODE 25301 601#Barksdale A M Mrs 345-0404 602 Williams Harry 603 Grubb Dorothy 344-0989
JEFFERSON RD (SOUTH CHARLESTON)-FROM 4000 MAC CORKLE AV SOUTH 2 EAST OF KENNA DR ZIP CODE 25309 601 South Charleston Community Center 744-4731 700 Nationwide Insurance 744-4796 Jackson Richd D Insurance Agency 744-4796 701 State Chief Medical Examiner 348-3920 702 House Of David beauty shop 744-5896 702a J & J Barber Shop 744-5501 702b Withrow Lucille Mrs 704 Ashwell Tamara A Mrs 744-0545 706 Vacant 708 Devrick Eug J © 744-3902 710 Jones Jackson H © 744-0545 711 State Dept Public Safety (Co B Headqtrs) 746-2222 712 Miller Evelyn J Mrs © 744-1204 714 Wilson John C © 744-8454 718 Waldon Earnest F 744-0534 720 Glazier Donald L © 744-0867 722 Reynolds Wm S © 744-8276 724 Harrah Jos R © 744-8276 725 State Dept Public Safety Supt 746-2105 732 Chafin David T	601 Mc Graw Charlene M Mrs © 744-4395 603 Withrow Charles D © 744-6176 604 Sheet Randall W © 744-9079 605 Coleman Walter © 744-9094 606 Dolan Charles E © 744-9094 606 Dolan Charles E © 744-9094 606 Dolan Charles E © 744-9088 WASHINGTON INTERSECTS 704 Mc Elhinny Wayne H © 744-5984 706 Erwin Minnie B Mrs © 707 Acree Charles O © 744-2076 708 Frame Michl E 744-6259 709 Pardue Donald H 710 Frame Harry © 744-3196 711 Forrest Susan P © 744-6212 712 Neale Donna G Mrs © 744-6212 713 wCrouser Rex © 346-3714 714 Cook Gustella M Mrs © 744-9700 715 Bowles Laura Z Mrs © 744-9700 716 Clark Macel A Mrs © 744-7363 717 Gill Rondal M © 744-4854 PENNSYLVANIA AV INTERSECTS JEFFRIES CT (WASHINGTON MANOR)-FROM 213 CLARK DR EAST ZIP CODE 25301 601*Barksdale A M Mrs 345-0404 602 Williams Harry 603 Grubb Dorothy 344-0989 604 Neails Gwen
JEFFERSON RD (SOUTH CHARLESTON)-FROM 4000 MAC CORKLE AV SOUTH 2 EAST OF KENNA DR ZIP CODE 25309 601 South Charleston Community Center 744-4731 700 Nationwide Insurance 744-4796 Jackson Richd D Insurance Agency 744-4796 701 State Chief Medical Examiner 348-3920 702 House Of David beauty shop 744-5896 702a J & J Barber Shop 744-5501 702b Withrow Lucille Mrs 704 Ashwell Tamara A Mrs 744-0545 706 Vacant 708 Devrick Eug J © 744-3902 710 Jones Jackson H © 744-0548 711 State Dept Public Safety (Co B) Headqtrs) 746-2222 712 Miller Evelyn J Mrs © 744-8268 713 Rate Dept Public Safety (Co B) Headqtrs) 746-2222 714 Wilson John C © 744-8454 720 Glazier Donald L © 744-8367 722 Reynolds Wm S © 744-8379 725 State Dept Public Safety Supt 746-2105 732 Chafin David T 31 C & D R R CROSSES KANAWHA TPKE INTERSECTS	601 Mc Graw Charlene M Mrs © 744-4395 603 Withrow Charles D © 744-6176 604 Sheet Randall W © 744-9379 605 Coleman Walter © 744-9094 606 Dolan Charles E © 744-9094 606 Dolan Charles E © 744-9094 606 Dolan Charles E © 744-9084 706 WASHINGTON INTERSECTS 704 Mc Elhinny Wayne H © 744-5984 706 Erwin Minnie B Mrs © 707 Acree Charles O © 744-2076 708 Frame Michl E 744-6259 709 Pardue Donald H 710 Frame Harry © 744-3196 711 Forrest Susan P © 744-6212 712 Neale Donna G Mrs © 744-6292 713#Crouser Rex © 346-3714 714 Cook Gustella M Mrs © 744-9700 715 Bowles Laura Z Mrs © 744-7363 717 Gill Rondal M © 744-4854 PENNSYLVANIA AV INTERSECTS JEFFRIES CT (WASHINGTON MANOR)-FROM 213 CLARK DR EAST ZIP CODE 25301 601★Barksdale A M Mrs 345-0404 602 Williams Harry 603 Grubb Dorothy 344-0989 604 Neails Gwen 605 Knox Austin R 345-0019
JEFFERSON RD (SOUTH CHARLESTON)-FROM 4000 MAC CORKLE AV SOUTH 2 EAST OF KENNA DR ZIP CODE 25309 601 South Charleston Community Center 744-4731 700 Nationwide Insurance 744-4796 Jackson Richd D Insurance Agency 744-4796 701 State Chief Medical Examiner 348-3920 702 House Of David beauty shop 744-5896 702a J & J Barber Shop 744-5501 702b Withrow Lucille Mrs 704 Ashwell Tamara A Mrs 744-0545 706 Vacant 708 Devrick Eug J © 744-3902 711 State Dept Public Safety (Co B) Headqtrs) 746-2222 712 Miller Evelyn J Mrs © 744-1204 714 Wilson John C © 744-8454 718 Waldon Earnest F 744-0534 720 Glazier Donald L © 744-0867 722 Reynolds Wm S © 744-8266 724 Harrah Jos R © 744-8266 724 Harrah Jos R © 744-8379 725 State Dept Public Safety Supt 746-2105 732 Chafin David T 31 C & D R R CROSSES KANAWHA TPKE INTERSECTS 800 Oakes Richd F © 744-6155	601 Mc Graw Charlene M Mrs © 744-4395 603 Withrow Charles D © 744-6176 604 Sheet Randall W © 744-9379 605 Coleman Walter © 744-9094 606 Dolan Charles E © 744-9094 606 Dolan Charles E © 744-9084 608 Peck K Denver © 744-9084 708 Frank Minnie B Mrs © 707 Acree Charles O © 744-2076 708 Frame Michl E 744-6259 709 Pardue Donald H 710 Frame Harry © 744-3196 711 Forrest Susan P © 744-6212 712 Neale Donna G Mrs © 744-6292 713★Crouser Rex © 346-3714 714 Cook Gustella M Mrs © 744-6292 713★Crouser Rex © 346-3714 714 Cook Gustella M Mrs © 744-7363 717 Gill Rondal M © 744-4854 PENNSYLVANIA AV INTERSECTS <b>JEFFRIES CT (WASHINGTON</b> MANOR)-FROM 213 CLARK DR EAST ZIP CODE 25301 601★Barksdale A M Mrs 345-0404 602 Williams Harry 603 Grubb Dorothy 344-0989 604 Neails Gwen 605 Knox Austin R 345-0019 606 Hamlet Mary 342-6620
JEFFERSON RD (SOUTH CHARLESTON)-FROM 4000 MAC CORKLE AV SOUTH 2 EAST OF KENNA DR ZIP CODE 25309 601 South Charleston Community Center 744-4731 700 Nationwide Insurance 744-4796 Jackson Richd D Insurance Agency 744-4796 701 State Chief Medical Examiner 348-3920 702 House Of David beauty shop 744-5896 702a J & J Barber Shop 744-5501 702b Withrow Lucille Mrs 704 Ashwell Tamara A Mrs 744-0545 706 Vacant 708 Devrick Eug J © 744-3902 711 State Dept Public Safety (Co B) Headqtrs) 746-2222 712 Miller Evelyn J Mrs © 744-1204 714 Wilson John C © 744-8454 718 Waldon Earnest F 744-0534 720 Glazier Donald L © 744-0867 722 Reynolds Wn S © 744-8266 724 Harrah Jos R © 744-8266 725 State Dept Public Safety Supt 746-2105 732 Chafin David T <b>31</b> C & D R R CROSSES KANAWHA TPKE INTERSECTS 800 Dakes Richd F © 744-6155 802 H & O Construction Co 744-6180	601 Mc Graw Charlene M Mrs © 744-4395 603 Withrow Charles D © 744-6176 604 Sheet Randall W © 744-9079 605 Coleman Walter © 744-9094 606 Dolan Charles E © 744-9094 606 Dolan Charles E © 744-9094 608 Peck K Denver © 744-9068 WASHINGTON INTERSECTS 704 Mc Elhinny Wayne H © 744-5984 706 Erwin Minnie B Mrs © 707 Acree Charles O © 744-2076 708 Frame Michl E 744-6259 709 Pardue Donald H 710 Frame Harry © 744-3196 711 Forrest Susan P © 744-6212 713★Crouser Rex © 346-3714 714 Cook Gustella M Mrs © 744-6292 713★Crouser Rex © 346-3714 714 Cook Gustella M Mrs © 744-6292 713★Crouser Rex © 346-3714 714 Cook Gustella M Mrs © 744-633 717 Gill Rondal M © 744-4854 PENNSYLVANIA AV INTERSECTS JEFFRIES CT (WASHINGTON MANOR)-FROM 213 CLARK DR EAST ZIP CODE 25301 601#Barksdale A M Mrs 345-0404 602 Williams Harry 603 Grubb Dorothy 344-0889 604 Neails Gwen 605 Knox Austin R 345-0019 606 Hamilet Mary 342-6620 607 Huffman Helen L
JEFFERSON RD (SOUTH CHARLESTON)-FROM 4000 MAC CORKLE AV SOUTH 2 EAST OF KENNA DR ZIP CODE 25309 601 South Charleston Community Center 744-4731 700 Nationwide Insurance 744-4796 Jackson Richd D Insurance Agency 744-4796 701 State Chief Medical Examiner 348-3920 702 House Of David beauty shop 744-5896 702a J & J Barber Shop 744-5501 702b Withrow Lucille Mrs 704 Ashwell Tamara A Mrs 744-0545 706 Vacant 708 Devrick Eug J © 744-3902 711 State Dept Public Safety (Co B) Headqtrs) 746-2222 712 Miller Evelyn J Mrs © 744-1204 714 Wilson John C © 744-8454 718 Waldon Earnest F 744-0534 720 Glazier Donald L © 744-0867 722 Reynolds Wm S © 744-8266 724 Harrah Jos R © 744-8266 724 Harrah Jos R © 744-8379 725 State Dept Public Safety Supt 746-2105 732 Chafin David T 31 C & D R R CROSSES KANAWHA TPKE INTERSECTS 800 Oakes Richd F © 744-6155	601 Mc Graw Charlene M Mrs © 744-4395 603 Withrow Charles D © 744-6176 604 Sheet Randall W © 744-9079 605 Coleman Walter © 744-9094 606 Dolan Charles E © 744-9094 606 Dolan Charles E © 744-9094 606 Dolan Charles E © 744-9068 WASHINGTON INTERSECTS 704 Mc Elhinny Wayne H © 744-5984 706 Erwin Minnie B Mrs © 707 Acree Charles O © 744-2076 708 Frame Michl E 744-6259 709 Pardue Donald H 710 Frame Harry © 744-3196 711 Forrest Susan P © 744-6212 712 Neale Donna G Mrs © 744-6292 713#Crouser Rex © 346-3714 714 Cook Gustella M Mrs © 744-9700 715 Bowles Laura Z Mrs © 744-5250 716 Clark Macel A Mrs © 744-7363 717 Gill Rondal M © 744-4854 PENNSYLVANIA AV INTERSECTS JEFFRIES CT (WASHINGTON MANOR)-FROM 213 CLARK DR EAST ZIP CODE 25301 601★Barksdale A M Mrs 345-0404 602 Williams Harry 603 Grubb Dorothy 344-0989 604 Neails Gwen 605 Knox Austin R 345-0019 608 Hamlet Mary 342-6620 607 Huffman Helen L 608#Mason Sidney R 343-1691
JEFFERSON RD (SOUTH CHARLESTON)-FROM 4000 MAC CORKLE AV SOUTH 2 EAST OF KENNA DR ZIP CODE 25309 601 South Charleston Community Center 744-4731 700 Nationwide Insurance 744-4796 Jackson Richd D Insurance Agency 744-4796 701 State Chief Medical Examiner 348-3920 702 House Of David beauty shop 744-5896 702a J & J Barber Shop 744-5501 702b Withrow Lucille Mrs 704 Ashwell Tamara A Mrs 744-0545 706 Vacant 708 Devrick Eug J © 744-3902 710 Jones Jackson H © 744-0545 710 State Dept Public Safety (Co B) Headqtrs) 746-2222 712 Miller Evelyn J Mrs © 744-1204 714 Wilson John C © 744-8454 718 Waldon Earnest F 744-0534 720 Glazier Donald L © 744-0867 722 Reynolds Wm S © 744-8266 724 Harrah Jos R © 744-8379 725 State Dept Public Safety Supt 746-2105 732 Chafin David T 31 C & D R R CROSSES KANAWHA TPKE INTERSECTS 800 Oakes Richd F © 744-6180 Oakes Gene R © 744-6180 Oakes Gene R © 744-6180 814 Moore Everett E © 744-5167	601 Mc Graw Charlene M Mrs © 744-4395 603 Withrow Charles D © 744-6176 604 Sheet Randall W © 744-9379 605 Coleman Walter © 744-9094 606 Dolan Charles E © 744-9094 606 Dolan Charles E © 744-9094 606 Dolan Charles E © 744-9068 WASHINGTON INTERSECTS 704 Mc Elhinny Wayne H © 744-5984 706 Erwin Minnie B Mrs © 707 Acree Charles O © 744-2076 708 Frame Michl E 744-6259 709 Pardue Donald H 710 Frame Harry © 744-3196 711 Forrest Susan P © 744-6212 712 Neale Donna G Mrs © 744-6292 713#Crouser Rex © 346-3714 714 Cook Gustella M Mrs © 744-9700 715 Bowles Laura Z Mrs © 744-5250 716 Clark Macel A Mrs © 744-7363 717 Gill Rondal M © 744-4854 PENNSYLVANIA AV INTERSECTS JEFFRIES CT (WASHINGTON MANOR)-FROM 213 CLARK DR EAST ZIP CODE 25301 601★Barksdale A M Mrs 345-0404 602 Williams Harry 603 Grubb Dorothy 344-0989 604 Neails Gwen 605 Knox Austin R 345-0019 606 Hamlet Mary 342-6620 607 Huffman Helen L 608★Mason Sidney R 343-1691 609 Greene Ruth E 345-3038
JEFFERSON RD (SOUTH CHARLESTON)-FROM 4000 MAC CORKLE AV SOUTH 2 EAST OF KENNA DR ZIP CODE 25309 601 South Charleston Community Center 744-4731 700 Nationwide Insurance 744-4796 Jackson Richd D Insurance Agency 744-4796 701 State Chief Medical Examiner 348-3920 702 House Of David beauty shop 744-5896 702a J & J Barber Shop 744-5501 702b Withrow Lucille Mrs 704 Ashwell Tamara A Mrs 744-0545 706 Vacant 708 Devrick Eug J © 744-3902 711 State Dept Public Safety (Co B) Headqtrs) 746-2222 712 Miller Evelyn J Mrs © 744-8266 724 Revelyn J Mrs © 744-8266 724 Harrah Jos R © 744-8266 724 Harrah Jos R © 744-8266 724 Harrah Jos R © 744-8379 725 State Dept Public Safety Supt 746-2105 732 Chafin David T 31 C & D R R CROSSES KANAWHA TPKE INTERSECTS 800 Oakes Richd F © 744-6180 Oakes Gene R © 744-6180	601 Mc Graw Charlene M Mrs © 744-4395 603 Withrow Charles D © 744-6176 604 Sheet Randall W © 744-9379 605 Coleman Walter © 744-9094 606 Dolan Charles E © 744-9094 606 Dolan Charles E © 744-9094 608 Peck K Denver © 744-9068 WASHINGTON INTERSECTS 704 Mc Elhinny Wayne H © 744-5984 706 Erwin Minnie B Mrs © 707 Acree Charles O © 744-2076 708 Frame Michl E 744-6259 709 Pardue Donald H 710 Frame Harry © 744-3196 711 Forrest Susan P © 744-6212 712 Neale Donan G Mrs © 744-6292 713★Crouser Rex © 346-3714 714 Cook Gustella M Mrs © 744-6292 713★Crouser Rex © 346-3714 714 Cook Gustella M Mrs © 744-7363 717 Gill Rondal M © 744-4854 PENNSYLVANIA AV INTERSECTS JEFFRIES CT (WASHINGTON MANOR)-FROM 213 CLARK DR EAST ZIP CODE 25301 601★Barksdale A M Mrs 345-0404 602 Williams Harry 603 Grubb Dorothy 344-0989 604 Neails Gwen 605 Knox Austin R 345-0019 606 Hamlet Mary 342-6620 607 Huffman Helen L 608★Mason Sidney R 343-1691 609 Greene Ruth E 345-3038 610★Hatcher Jean R Mrs
JEFFERSON RD (SOUTH CHARLESTON)-FROM 4000 MAC CORKLE AV SOUTH 2 EAST OF KENNA DR ZIP CODE 25309 601 South Charleston Community Center 744-4731 700 Nationwide Insurance 744-4796 Jackson Richd D Insurance Agency 744-4796 701 State Chief Medical Examiner 348-3920 702 House Of David beauty shop 744-5896 702a J & J Barber Shop 744-5501 702b Withrow Lucille Mrs 704 Ashwell Tamara A Mrs 744-0545 706 Vacant 708 Devrick Eug J © 744-3902 710 Jones Jackson H © 744-0545 711 State Dept Public Safety (Co B Headqtrs) 746-2222 712 Miller Evelyn J Mrs © 744-1204 714 Wilson John C © 744-8454 716 Waldon Earnest F 744-0534 720 Glazier Donald L © 744-8266 724 Harrah Jos R © 744-8266 734 Harrah Jos R © 744-8279 735 State Dept Public Safety Supt 746-2105 732 Chafin David T <b>31</b> C & D R R CROSSES KANAWHA TFKE INTERSECTS 800 Oakes Richd F © 744-6180 Oakes Gene R © 744-6180	601 Mc Graw Charlene M Mrs © 744-4395 603 Withrow Charles D © 744-6176 604 Sheet Randall W © 744-9379 605 Coleman Walter © 744-9094 606 Dolan Charles E © 744-9094 606 Dolan Charles E © 744-9094 606 Dolan Charles E © 744-9068 WASHINGTON INTERSECTS 704 Mc Elhinny Wayne H © 744-5984 706 Erwin Minnie B Mrs © 707 Acree Charles O © 744-2076 708 Frame Michl E 744-6259 709 Pardue Donald H 710 Frame Harry © 744-3196 711 Forrest Susan P © 744-6212 712 Neale Donna G Mrs © 744-6292 713#Crouser Rex © 346-3714 714 Cook Gustella M Mrs © 744-9700 715 Bowles Laura Z Mrs © 744-5250 716 Clark Macel A Mrs © 744-7363 717 Gill Rondal M © 744-4854 PENNSYLVANIA AV INTERSECTS JEFFRIES CT (WASHINGTON MANOR)-FROM 213 CLARK DR EAST ZIP CODE 25301 601★Barksdale A M Mrs 345-0404 602 Williams Harry 603 Grubb Dorothy 344-0989 604 Neails Gwen 605 Knox Austin R 345-0019 606 Hamlet Mary 342-6620 607 Huffman Helen L 608★Mason Sidney R 343-1691 609 Greene Ruth E 345-3038

Target	Street
~	

37	
JEFFERSON RD (SOUTH	6
CHARLESTON)-FROM 4000 MAC	6
CORKLE AV SOUTH 2 EAST OF	6
KENNA DR	6
	6
ZIP CODE 25309	6
606 Safway Steel Products contrs equip	-
744-6331	77
680 Safway Steel Products (Ofc)	7
700 Nationwide Insurance 768-3718	7
Jackson Richd D Ins Agcy 744-4796 701 State Chf Med Exam 348-3920	7
	7
702 House Of David beauty shop 744-5896 702a J & J Barber Shop 744-5501	7
702b Special 'k' Karry Out Inc gro	7
	7
744-2563 704 Sloan Lucy M Mrs © 744-6582	7
706 Zain Geo M © 744-2766	7
	7
708 Devrick Eug J © 744-3902	7
710 Jones Jackson H @ 744-0858	
711 State Dept Pub Safety (Co B Headqtrs)	
348-6370 712 Miller Charles E Jr © 744-1204	-
712 Miller Charles E Jr @ 744-1204 714 Wilson John C @ 744-8454	J
718 Castleberry Wm T Jr © 744-9549	
720 Glazier Donald L © 744-0867	
722 Reynolds Wm S @ 744-8266	
724 Harrah Jos R @ 744-8379	
725 State Dept Pub Safety 348-2354	
732 Stephens David A 744-2594	
102 Diepliens David in The boos	
31	
C & D R R CROSSES	
KANAWHA TPKE INTERSECTS	
800 Oakes Richd F @ 744-6155	6
802 H & O Construction Co 744-6180	
Oakes Gene R © 744-6180	
814 Moore E E Co constn 744-8729	
Moore Everett E @ 744-5167	
820 Rogers Lear M @ 744-5998	
822 Elkins Clyde R © 744-6923	-
824 Mc Cune Millicent E Mrs @ 744-5958	
826 Lanier Donald E @ 744-8805	
902 Salisbury Byron E © 744-6808	-
904 Salisbury Ethel Mrs © 744-1805	
922 Haynes Franklin F © 744-5260	
926 Doughty Lucy O Mrs © 744-1028	1
932 Gray David D 744-0009	-
934 Shuff Mary L Mrs @ 744-5810	
CITY LIMIT	J
OTT Dante	
10	

Targe	et S	Street
1		

31

#### JEFFERSON RD 1978 37 JEFFERSON RD (SOUTH CHARLESTON)-FROM 4000 MAC **CORKLE AV SOUTH 2 EAST OF KENNA DR ZIP CODE 25309** 415 Price Landscaping Service 744-2401 606 Safway Steel Products 744-6331 680 Goff Distributing Co air condtg sys 744-9348 700 Nationwide Insurance 701 State Chf Med Exam 702 House Of David beauty shop 744-5896 702a Vacant J & J Barber Shop 744-5501 702b Party Mart Inc groc 744-2563 704 Sloan Lucy M Mrs @ 744-6582 706 Zain Geo M @ 744-2766 708 Devrick Eug J @ 744-3902 710 Jones Jackson H @ 744-0858 711 State Dept Pub Safety (Co B Headqtrs) 348-6370 712 Miller Charles E Jr @ 744-1204 714 Wilson John C @ 744-8454 718 Castleberry Wm T Jr @ 744-9549 720 Glazier Donald L @ 744-0867

722 Reynolds Wm S © 744-8266 724 Harrah Joe R © 744-8379 725 State Dept Pub Safety 348-2354

732 Thomas Richd A 744-0089

C & D R R CROSSES KANAWHA TPKE INTERSECTS 800 Oakes Richd F Jr © 744-6155 802 Oakes James R © 744-6180 814 Moore E E Co 744-8729 Moore Everett E © 744-5167 820 Rogers Luther M © 744-5998 824 Mc Cune Millicent L Mrs © 744-5958 826 Lanier Donald E © 744-8805 902 Vacant 904 Salisbury Ethel Mrs © 744-1805 922 Haynes Franklin F © 744-5260 926 Doughty Lucy O © 744-1028 932 Gray David D 744-0009 CITY LIMIT

Target	Street
~	

et Cross Street

-

Source Polk's City Directory

	37
JEFFERSON RD (SOUTH	
CHARLESTON)-FROM 4000 M	
CORKLE AV SOUTH 2 EAST	OF
KENNA DR	
ZIP CODE 25309	
15 Price Landscaping Service 744-	
606 Safeway Steel Products 744-311	1
506½ ★ Shaver Clara Mrs	
80 Turpen Tom's Sales peanuts 74	
00 Capitol Driving School 744-581	
701 Kyle Elementary School 744-56	
02 House Of David beauty shop 7	44-5896
702a J & J Barber Shop 744-5501	
102b Park Carry Out groc	
Dunlap David D 744-8018	
704 Sloan Lloyd E © 744-6582	
706 Zain Geo M © 744-2766	
708 Devrick Eug J © 744-3902	
10 Jones Jackson H © 744-0858	Tandatan
711 State Dept Pub Safety (Co B H 348-6370	1eadqtrs
712 Miller Charles E Jr © 744-120	4
14 Wilson John C @ 744-8454	-
718 Castleberry Wm T Jr © 744-95	549
720 Glazier Donald © 744-0867	/10
722 Reynolds Wm S © 744-8266	
724 Harrah Joe R 744-8379	
725 State Dept Pub Safety 348-2354	4
732★Massie Wm E 744-6148	
	31
PENNSYLVANIA AV BEGINS	
802 Oakes Gene R © 744-6180	
808 Horton David H 744-9375	
814 Moore E E Co 744-8729	
Moore Everett E @ 744-8729	
320 Rogers Luther M © 744-5998	
324 Mc Cune Millicent L Mrs © 7	44-5958
326 Lanier Donald E © 744-8805	
02 Snodgrass Roy L	
004 Salisbury Ethel Mrs © 744-180	5
CHIPSE I ISETT	
CITY LIMIT	

Target Street Cross Street

Source Polk's City Directory

#### JEFFERSON RD 1967

37 JEFFERSON RD (SOUTH CHARLESTON)-FROM MAC CORKLE AV SOUTH 2 EAST OF KENNA DR ---ZIP CODE 25309 402 GRIFFIN PIE CO WHOL 744-8712 415 RADIO STATION W C H S (TRANSMITTER) 602% VACANT 605 COOLEY E # 744-6641 606 SAFEWAY STEEL SCAFFOLDS 744-3111 680 TOM'S TOASTED PEANUTS (WHSE) 744-9781 700 LYNN SUPERETTE GROS 744-6911 701 KYLE ELEMENTARY SCHOOL 744-5671 702A J & J BARBEP SHOP 744-5501 7028 HAMRICK FRED G 744-0364 704 SLOAN LLOYD E . 744-6582 706 ZAIN GED M . 744-2766 708 DEVRICK EUG J . 744-3902 710 JONES JACKSON H . 744-0858 711 STATE DEPT PUB SAFETY (BARRACKS) 348-3551 712 MILLER CHARLES E . 744-1204 714 WILSON JOHN C . 744-8454 718 MACIEJCZYK JOHN . 744-9350 720 BEARDEN JEANNETTE MRS 744-2543 722 REYNOLDS WM S . 744- 8266 724 HARRAH JOE R . 744-8379 729 PRICE GLADYS A MRS . 744-2401 MOUNTAINEER LAWN SPRINKLING SYSTEMS 744-2401 PRICE LANDSCAPING SERVICE 744-2401 732 BLANKENSHIP CHARLES E 744-6481 800 DAKES RICHD F . 744-6155 802 DAKES GENE R . 744-6180 814 MODRE E E CONSTRUCTION CO GENL 744-8729 MOORE EVERETT E . 744-8729 820 ROGERS LUTHER M @ 744-5998 822 LLOYD OTIS H . 744-9532 824 MC CUNE MILLICENT L MRS . 744-1693 826 LANIER DONALD E @ 744-8805 902 NO RETURN 912% PRICE ALICE MRS 904 SALISBURY ETHEL MRS MRS 744-5806 904% VACANT --- CITY LIMIT



Source Polk's City Directory

JEFFERSON RD 1963

37 319%8 HORNICK MARGT MRS JEFFERSON ST (SOUTH CHARLESTON)-343-9853 SOUTH FROM 4008 MAC CORKLE AV 319%C HOWERY GEORGIE 343-0740 TO CITY LIMITS 319%D DAVIS LEE 401 HESS ESSO STATION (SIDE ENT) GAS STA 744-9211 53 402 GRIFFIN PIE CO WHOL JEFFERSON AV (ST ALBANS)-FROM WALNUT WEST TO HUDSON 744-8712 415 RADIO STATION W C H S (TRANSMITTER) 342-8131 2202 PINNELL ROBT J . 727-8675 605 COOLEY EUG H . 744-6641 2203 CRAWFORD JIM J 2204 SIPPLE JOSEPH M • 727-9275 2206 MULLINS BOBBY L 727-4833 606 JEFFERSON RD GARAGE 744-2371 700 PARK MARKETTE GRO 744-3821 2208 CARTE PAUL C • 727-9538 2210 FENIMORE WM H • 727-6383 2212 OVERLAND ANNA M MRS • 701 KYLE ELEMENTARY SCHOOL 702 VACANT 2214 BOWER JACK . 727-0229 702A BALLARD LOIS A MRS 2216 SHREWSBURY GARNET W 7028 HAMBRICK FRED 727-3242 702% SUPERIOR LAUNDRY & DRY 2218 HOLMES JAMES C • 727-8356 2220 MARET MARTIN W • 727-1066 CLEANING CO DRY CLEANERS 744-1491 704 SLOAN LLOYD E . 744-6582 2224 BRUMFIELD JOHN R . 706 EDWARDS HOMER E • 744-0244 708 DEVRICK EUG J • 744-3902 727-6270 710 JONES JACKSON H . 744-0858 51 VINE INTERSECTS 711 STATE POLICE DEPARTMENT COMPANY B PA7-9503 712 MILLER CHARLES E . 744-1204 2301 SMITH DONALD E . 727-6792 714 WILSON JOHN C . 744-8454 2304 HIGHLAWN BAPTIST CHURCH 718 CONAWAY ERNEST D JR . 727-3417 2315 HOGG SENA M MRS . 727-6758 744-6430 720 LARSON WALTER J 744-0456 2319 ELLINGWOOD NORMAN B . 722 REYNOLDS WM S • 744-8266 724 MULLINS HOY C • 744-3198 727-7790 2320 JENKINS IRA L . 727-3015 729 PRICE CLARENCE . 744-2401 2323 KELEMEN EDW JR . 727-1078 PRICE LANDSCAPING & GARDEN 2324 MC FADDEN VEVA M MRS . CENTER LANDSCAPE GARDENER 727-4245 2325 MILLS EDW F . 727-1449 744-2401 732 BLANKENSHIP CHARLES E 2326 MECUM SHADE M JR . 744-6481 727-1966 800 DAKES RICHD F • 744-6155 802 DAKES GENE R • 744-6180 2327 BURDETTE JOE T . 727-7826 814 TALLICHET JOHN W . 744-2389 820 ROGERS LUTHER N . 744-5998 37 822 LLOYD OTIS H . 744-9532 JEFFERSON ST (SOUTH CHARLESTON)-824 MC CUNE CHARLES R . SOUTH FROM LIBERTY TO 3811 744-8269 PENNSYLVANIA AV 826 LANIER DONALD E . 744-8805 902 PAULEY DONALD E . 744-3647 601 MC GREW FRANK A JR . 904 SALISBURY JESSE J 744-5806 744-3088 904% NO RETURN 603 WITHROW CHARLES D . 744-6176 31 606 DOLAN CHARLES E . 744-8407 CITY LIMITS 608 HOFFMAN MARY MRS . 744-3830 WASHINGTON INTERSECTS 15 JEFFRIES CT IWASHINGTON 704 HAGER EDW C . 744-8765 MANOR)-FROM 213 CLARK DR 706 ERWIN MINNIE B MRS . NORTH 707 LARMOYEUX VESSIE E MRS . 744-3110 601 APARTMENTS 708 BATES WM H 744-8767 276 HOGAN TENNIS 709 BLAINE ROBT 287 MORRIS SAML 710 FRAME HARRY CONTRACTOR . 275 HARRIS WM E 343-2091 744-3196 288 HURT ISAIAH 8 342-3812 711 MULLINS JOHN . 274 MC CAIN FOREST 712 GUM HELEN M MRS . 744-6292 289 FRIESON HAROLD 713 BLAINE FRANCES I . 744-9677 273 WALKER ROGER J 290 MASON SIDNEY R 343-1691 714 COOK JESS G 744-9700 715 WOESSNER CHARLES F . 286 MARTIN WM M 346-7159 744-8854 285 VACANT 716 COLLARD SYLVAN L 744-8105 284 LEE SAM R 343-2186 717 CLENDENIN WOODROW D . 283 JONES LAVONIA 346-8223 RI4-3156

#### WVDOT Jefferson Road Study

WVDOT Jefferson Road Study Charleston, WV 25303

Inquiry Number: 3992231.9 July 01, 2014

# **The EDR Aerial Photo Decade Package**



6 Armstrong Road, 4th Floor Shelton, Connecticut 06484 Toll Free: 800.352.0050 www.edrnet.com

## **EDR Aerial Photo Decade Package**

Environmental Data Resources, Inc. (EDR) Aerial Photo Decade Package is a screening tool designed to assist environmental professionals in evaluating potential liability on a target property resulting from past activities. EDR's professional researchers provide digitally reproduced historical aerial photographs, and when available, provide one photo per decade.

When delivered electronically by EDR, the aerial photo images included with this report are for ONE TIME USE ONLY. Further reproduction of these aerial photo images is prohibited without permission from EDR. For more information contact your EDR Account Executive.

*Thank you for your business.* Please contact EDR at 1-800-352-0050 with any questions or comments.

#### **Disclaimer - Copyright and Trademark Notice**

This Report contains certain information obtained from a variety of public and other sources reasonably available to Environmental Data Resources, Inc. It cannot be concluded from this Report that coverage information for the target and surrounding properties does not exist from other sources. NO WARRANTY EXPRESSED OR IMPLIED, IS MADE WHATSOEVER IN CONNECTION WITH THIS REPORT. ENVIRONMENTAL DATA RESOURCES, INC. SPECIFICALLY DISCLAIMS THE MAKING OF ANY SUCH WARRANTIES, INCLUDING WITHOUT LIMITATION, MERCHANTABILITY OR FITNESS FOR A PARTICULAR USE OR PURPOSE. ALL RISK IS ASSUMED BY THE USER. IN NO EVENT SHALL ENVIRONMENTAL DATA RESOURCES, INC. BE LIABLE TO ANYONE, WHETHER ARISING OUT OF ERRORS OR OMISSIONS, NEGLIGENCE, ACCIDENT OR ANY OTHER CAUSE, FOR ANY LOSS OF DAMAGE, INCLUDING, WITHOUT LIMITATION, SPECIAL, INCIDENTAL, CONSEQUENTIAL, OR EXEMPLARY DAMAGES. ANY LIABILITY ON THE PART OF ENVIRONMENTAL DATA RESOURCES, INC. IS STRICTLY LIMITED TO A REFUND OF THE AMOUNT PAID FOR THIS REPORT. Purchaser accepts this Report AS IS. Any analyses, estimates, ratings, environmental risk levels or risk codes provided in this Report are provided for illustrative purposes only, and are not intended to provide, nor should they be interpreted as providing any facts regarding, or prediction or forecast of, any environmental risk for any property. Only a Phase I Environmental Site Assessment performed by an environmental professional can provide information regarding the environmental risk for any property. Additionally, the information provided in this Report is not to be construed as legal advice.

Copyright 2014 by Environmental Data Resources, Inc. All rights reserved. Reproduction in any media or format, in whole or in part, of any report or map of Environmental Data Resources, Inc., or its affiliates, is prohibited without prior written permission.

EDR and its logos (including Sanborn and Sanborn Map) are trademarks of Environmental Data Resources, Inc. or its affiliates. All other trademarks used herein are the property of their respective owners.

#### **Date EDR Searched Historical Sources:**

Aerial Photography July 01, 2014

#### **Target Property:**

WVDOT Jefferson Road Study Charleston, WV 25303

<u>Year</u>	Scale	<u>Details</u>	<u>Source</u>
1955	Aerial Photograph. Scale: 1"=500'	Panel #: 38081-C6, Charleston West, WV;/Flight Date: April 09, 1955	EDR
1955	Aerial Photograph. Scale: 1"=500'	Panel #: 38081-C6, Charleston West, WV;/Flight Date: April 09, 1955	EDR
1960	Aerial Photograph. Scale: 1"=500'	Panel #: 38081-C6, Charleston West, WV;/Flight Date: April 13, 1960	EDR
1960	Aerial Photograph. Scale: 1"=500'	Panel #: 38081-C6, Charleston West, WV;/Flight Date: April 13, 1960	EDR
1960	Aerial Photograph. Scale: 1"=500'	Panel #: 38081-C6, Charleston West, WV;/Flight Date: April 13, 1960	EDR
1971	Aerial Photograph. Scale: 1"=500'	Panel #: 38081-C6, Charleston West, WV;/Flight Date: April 12, 1971	EDR
1971	Aerial Photograph. Scale: 1"=500'	Panel #: 38081-C6, Charleston West, WV;/Flight Date: April 12, 1971	EDR
1971	Aerial Photograph. Scale: 1"=500'	Panel #: 38081-C6, Charleston West, WV;/Flight Date: April 12, 1971	EDR
1977	Aerial Photograph. Scale: 1"=1000'	Panel #: 38081-C6, Charleston West, WV;/Flight Date: April 09, 1977	EDR
1984	Aerial Photograph. Scale: 1"=1000'	Panel #: 38081-C6, Charleston West, WV;/Flight Date: April 11, 1984	EDR
1990	Aerial Photograph. Scale: 1"=500'	Panel #: 38081-C6, Charleston West, WV;/Flight Date: September 25, 1990	EDR
1990	Aerial Photograph. Scale: 1"=500'	Panel #: 38081-C6, Charleston West, WV;/Flight Date: September 25, 1990	EDR
1996	Aerial Photograph. Scale: 1"=500'	Panel #: 38081-C6, Charleston West, WV;/DOQQ - acquisition dates: April 11, 1996	EDR
1996	Aerial Photograph. Scale: 1"=500'	Panel #: 38081-C6, Charleston West, WV;/DOQQ - acquisition dates: April 11, 1996	EDR
1996	Aerial Photograph. Scale: 1"=500'	Panel #: 38081-C6, Charleston West, WV;/DOQQ - acquisition dates: April 11, 1996	EDR
1996	Aerial Photograph. Scale: 1"=500'	Panel #: 38081-C6, Charleston West, WV;/DOQQ - acquisition dates: April 11, 1996	EDR
2007	Aerial Photograph. Scale: 1"=500'	Panel #: 38081-C6, Charleston West, WV;/Flight Year: 2007	EDR
2007	Aerial Photograph. Scale: 1"=500'	Panel #: 38081-C6, Charleston West, WV;/Flight Year: 2007	EDR
2007	Aerial Photograph. Scale: 1"=500'	Panel #: 38081-C6, Charleston West, WV;/Flight Year: 2007	EDR

<b>Year</b> 2007	<i>Scale</i> Aerial Photograph. Scale: 1"=500'	<b>Details</b> Panel #: 38081-C6, Charleston West, WV;/Flight Year: 2007	<i>Source</i> EDR
2009	Aerial Photograph. Scale: 1"=500'	Panel #: 38081-C6, Charleston West, WV;/Flight Year: 2009	EDR
2009	Aerial Photograph. Scale: 1"=500'	Panel #: 38081-C6, Charleston West, WV;/Flight Year: 2009	EDR
2009	Aerial Photograph. Scale: 1"=500'	Panel #: 38081-C6, Charleston West, WV;/Flight Year: 2009	EDR
2009	Aerial Photograph. Scale: 1"=500'	Panel #: 38081-C6, Charleston West, WV;/Flight Year: 2009	EDR
2011	Aerial Photograph. Scale: 1"=500'	Panel #: 38081-C6, Charleston West, WV;/Flight Year: 2011	EDR
2011	Aerial Photograph. Scale: 1"=500'	Panel #: 38081-C6, Charleston West, WV;/Flight Year: 2011	EDR
2011	Aerial Photograph. Scale: 1"=500'	Panel #: 38081-C6, Charleston West, WV;/Flight Year: 2011	EDR
2011	Aerial Photograph. Scale: 1"=500'	Panel #: 38081-C6, Charleston West, WV;/Flight Year: 2011	EDR



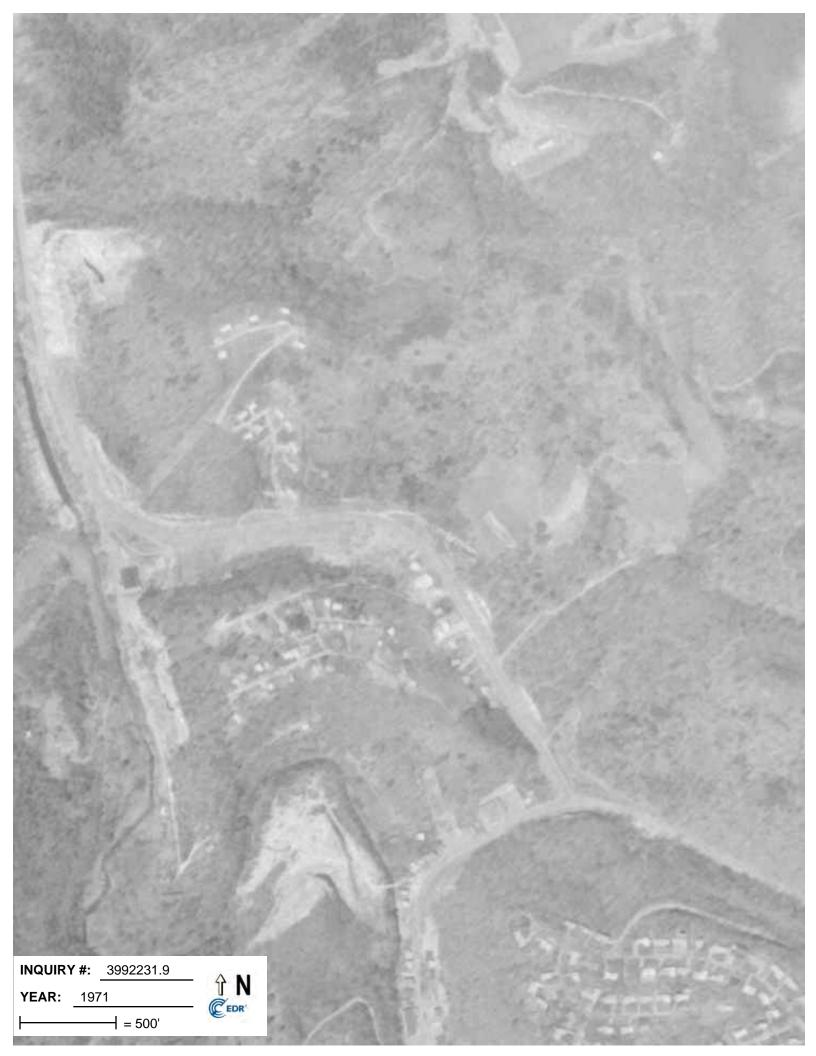





























































## WVDOT Jefferson Road Study

WVDOT Jefferson Road Study Charleston, WV 25303

Inquiry Number: 3992231.4 June 30, 2014

# **EDR Historical Topographic Map Report**



6 Armstrong Road, 4th Floor Shelton, Connecticut 06484 Toll Free: 800.352.0050 www.edrnet.com

# **EDR Historical Topographic Map Report**

Environmental Data Resources, Inc.s (EDR) Historical Topographic Map Report is designed to assist professionals in evaluating potential liability on a target property resulting from past activities. EDRs Historical Topographic Map Report includes a search of a collection of public and private color historical topographic maps, dating back to the early 1900s.

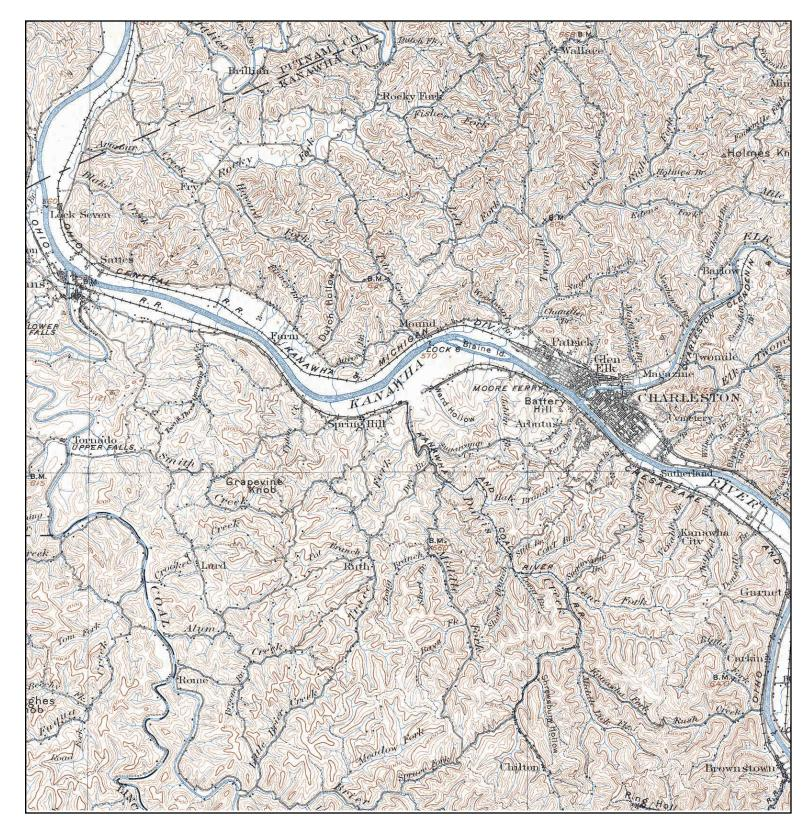
*Thank you for your business.* Please contact EDR at 1-800-352-0050 with any questions or comments.

#### **Disclaimer - Copyright and Trademark Notice**

This Report contains certain information obtained from a variety of public and other sources reasonably available to Environmental Data Resources, Inc. It cannot be concluded from this Report that coverage information for the target and surrounding properties does not exist from other sources. **NO WARRANTY EXPRESSED OR IMPLIED, IS MADE WHATSOEVER IN CONNECTION WITH THIS REPORT. ENVIRONMENTAL DATA RESOURCES, INC. SPECIFICALLY DISCLAIMS THE MAKING OF ANY SUCH WARRANTIES, INCLUDING WITHOUT LIMITATION, MERCHANTABILITY OR FITNESS FOR A PARTICULAR USE OR PURPOSE. ALL RISK IS ASSUMED BY THE USER. IN NO EVENT SHALL ENVIRONMENTAL DATA RESOURCES, INC. BE LIABLE TO ANYONE, WHETHER ARISING OUT OF ERRORS OR OMISSIONS, NEGLIGENCE, ACCIDENT OR ANY OTHER CAUSE, FOR ANY LOSS OF DAMAGE, INCLUDING, WITHOUT LIMITATION, SPECIAL, INCIDENTAL, CONSEQUENTIAL, OR EXEMPLARY DAMAGES. ANY LIABILITY ON THE PART OF ENVIRONMENTAL DATA RESOURCES, INC. IS STRICTLY LIMITED TO A REFUND OF THE AMOUNT PAID FOR THIS REPORT.** Purchaser accepts this Report AS IS. Any analyses, estimates, ratings, environmental risk levels or risk codes provided in this Report are provided for illustrative purposes only, and are not intended to provide, nor should they be interpreted as providing any facts regarding, or prediction or forecast of, any environmental risk for any property. Only a Phase I Environmental Site Assessment performed by an environmental professional can provide information regarding the environmental risk for any property. Additionally, the information provided in this Report is not to be construed as legal advice.

Copyright 2014 by Environmental Data Resources, Inc. All rights reserved. Reproduction in any media or format, in whole or in part, of any report or map of Environmental Data Resources, Inc., or its affiliates, is prohibited without prior written permission.

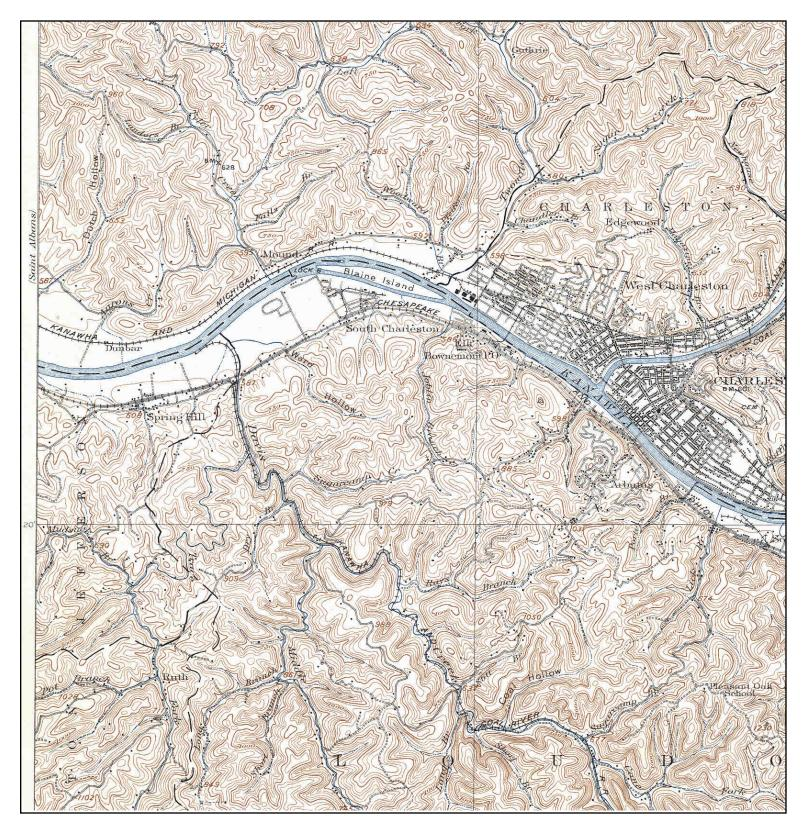
EDR and its logos (including Sanborn and Sanborn Map) are trademarks of Environmental Data Resources, Inc. or its affiliates. All other trademarks used herein are the property of their respective owners.



NAME: CHARLESTON MAP YEAR: 1899

> SERIES: 30 SCALE: 1:125

30 1:125000 SITE NAME: WVDOT Jefferson Road Study ADDRESS: WVDOT Jefferson Road Study Charleston, WV 25303 LAT/LONG: 38.3496 / -81.7109



NAME: CHARLESTON MAP YEAR: 1909

> SERIES: 15 SCALE: 1:62500

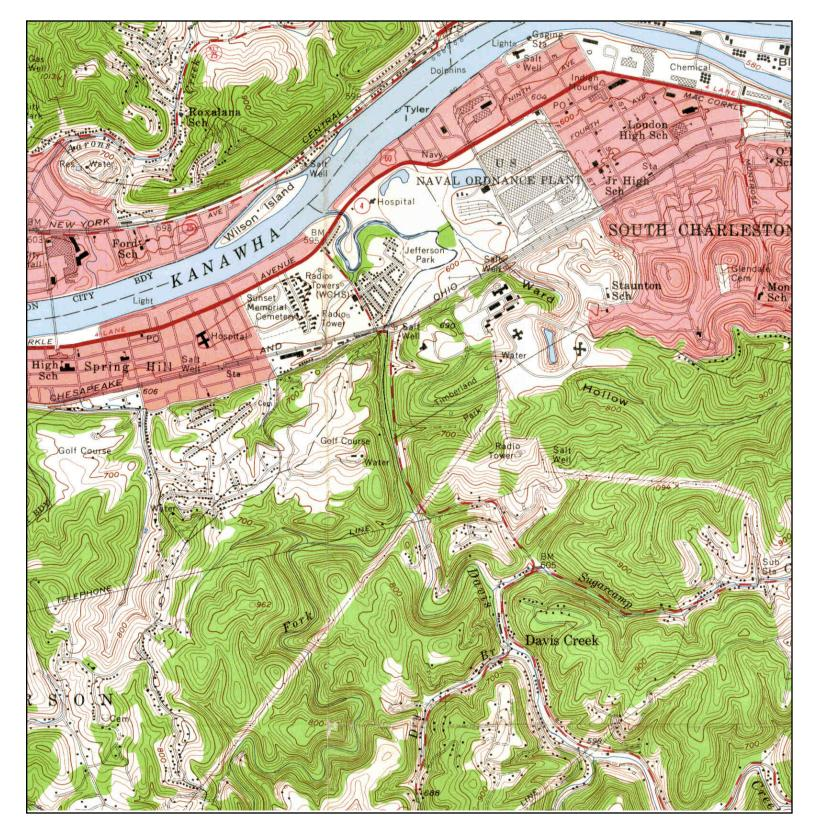
SITE NAME:WVDOT Jefferson Road StudyADDRESS:WVDOT Jefferson Road Study<br/>Charleston, WV 25303LAT/LONG:38.3496 / -81.7109



NAME: CHARLESTON MAP YEAR: 1936

> SERIES: 15 SCALE: 1:62500

SITE NAME: WVDOT Jefferson Road Study ADDRESS: WVDOT Jefferson Road Study Charleston, WV 25303 LAT/LONG: 38.3496 / -81.7109



TARGET QUADNAME:CHARLESTON WESTMAP YEAR:1958

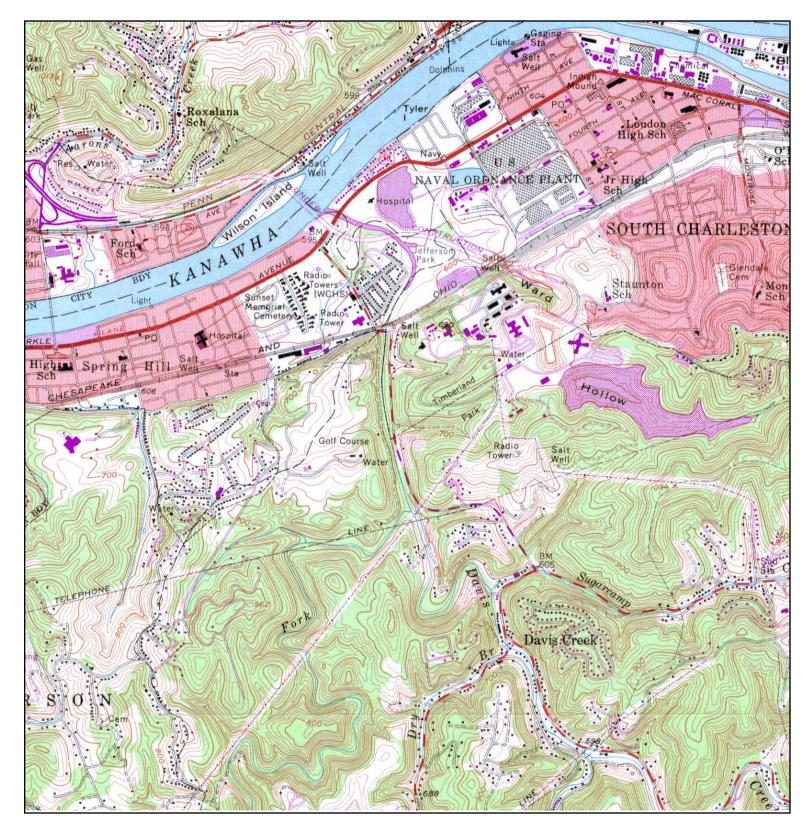
SITE NAME:WVDOT Jefferson Road StudyADDRESS:WVDOT Jefferson Road Study<br/>Charleston, WV 25303LAT/LONG:38.3496 / -81.7109

CLIENT: Michael Baker Jr, Inc. CONTACT: Jim Peyton INQUIRY#: 3992231.4 RESEARCH DATE: 06/30/2014

SERIES: SCALE:

Ν

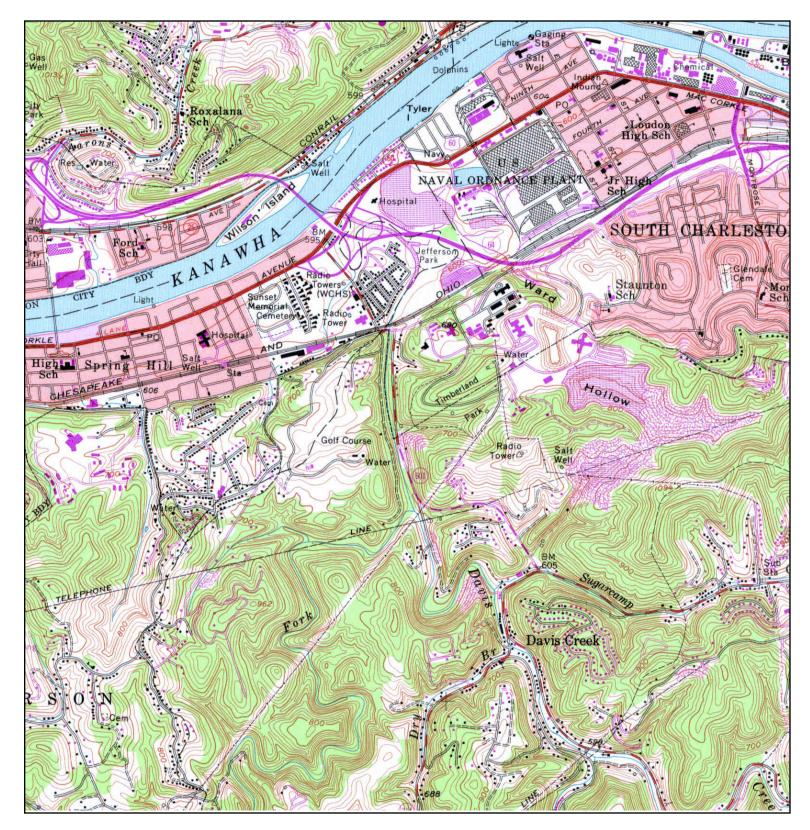
7.5 1:24000



TARGET QUADNAME:CHARLESTON WESTMAP YEAR:1971PHOTOREVISED FROM :1958SERIES:7.5SCALE:1:24000

Ν

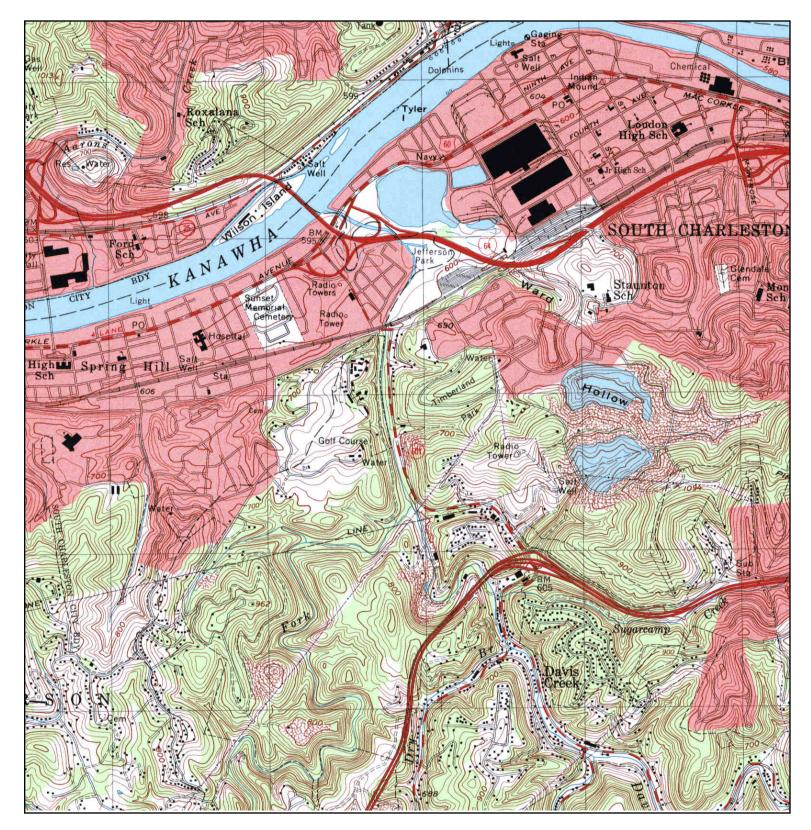
SITE NAME: WVDOT Jefferson Road Study ADDRESS: WVDOT Jefferson Road Study Charleston, WV 25303 LAT/LONG: 38.3496 / -81.7109



TARGET QUADNAME:CHARLESTON WESTMAP YEAR:1976PHOTOREVISED FROM :1958SERIES:7.5SCALE:1:24000

Ν

SITE NAME:WVDOT Jefferson Road StudyADDRESS:WVDOT Jefferson Road Study<br/>Charleston, WV 25303LAT/LONG:38.3496 / -81.7109



TARGET QUADNAME:CHARLESTON WESTMAP YEAR:1996

SITE NAME:WVDOT Jefferson Road StudyADDRESS:WVDOT Jefferson Road Study<br/>Charleston, WV 25303LAT/LONG:38.3496 / -81.7109

CLIENT: Michael Baker Jr, Inc. CONTACT: Jim Peyton INQUIRY#: 3992231.4 RESEARCH DATE: 06/30/2014

SERIES: SCALE:

Ν

7.5 1:24000



# Geology, Mines, and Minerals

# Geology

Based upon the Geologic Map of West Virginia, West Sheet, published by the West Virginia Geological and Economic Survey (WVGES) (Cardwell, Dudley H.; Erwin, Robert D.; Woodward, Herbert P; 1968, revised 1986): the underlying geology consists of the Conemaugh Group in the central/lower half of the Study Area (northeast and north of Jefferson Road) with sequences of red and gray shale, siltstone, and sandstone, thin limestones and coals; red beds are associated with landslides; the Allegheny Formation in the southwestern quarter of the Study Area with sequences of sandstone, siltstone, shale, limestone, and coal (Freeport, Kittanning and Clarion coals); and, Quaternary Alluvium in the northern quarter of the Study Area with river deposits of sand, gravel, silt, and clay. The Study Area is located just southeast of a syncline axis and northwest of the Warfield Anticline; local bedrock units dip to the northwest toward the syncline axis which trends northeast to southwest.

## Mines and Minerals

Coal Bed mapping was obtained from the West Virginia Geological and Economic Survey Interactive Mapping (http://www.wvgs.wvnet.edu/www/coal/cbmp/coalimsframe.html, accessed on May 14, 2015). There are no Coal Beds located within the Study Area.

Mining Mineral Operations (2002) data was downloaded from the West Virginia GIS Technical Center and West Virginia Geological and Economic Interactive Mapping (http://www.wvgs.wvnet.edu/GIS/CBMP/all\_mining.html, accessed on May 14, 2015). While a 1923 map shows the former Davis Creek Land & Coal Company underground coal mine located to the south of the project, there are no Mining Mineral Operations located within the Study Area.

Mining and Reclamation Permit boundaries (2015) were downloaded from the West Virginia Department of Environmental Protection (DEP) and the West Virginia Geological and Economic Interactive Mapping (<u>http://www.wvgs.wvnet.edu/GIS/CBMP/all\_mining.html</u>, accessed on May 14, 2015). There is one (1) Mining and Reclamation Permit area located in the southwestern corner of the Study Area along US 119. The permit is associated with a quarry, Mazzella Quarries Inc. The portion of the quarry currently being mined is to the west and outside of the Study Area.

### Jefferson Road (WV601) Corridor Improvement Project Geology, Mines, and Minerals



Two (2) oil/gas wells were reported within the Study Area, north of the Kanawha Turnpike: 1) a plugged well (3900903; a "salt well" on 1958 and 1971 historic topographic maps) just east of Davis Creek and south of the railroad tracks; and 2) a new well (3906372) at the West Virginia State Police facility, west of Jefferson Road; in addition, the Marcellus Shale is present regionally up to 20 feet thick (WVGES http://ims.wvgs.wvnet.edu/index.html, accessed on May 14, 2015). Both locations appear to be adjacent but outside of existing and proposed right-of-way (ROW) limits.

See Exhibit 1 for the Geology, Oil/Gas Wells, and Mining and Reclamation Permit Boundaries within the Study Area.



